Learn about... Global Digimap



Ian Holmes
Geoservices Support

Todays Webinar

- 1. Introduction
- 2. How can I get access?
- 3. What does the service look like?
- 4. Recent developments
- 5. Current developments



How do I get Access?

- Beta service 2018/2019
- Open to those with an existing Digimap subscription but...
- You must give feedback to keep your trial going!
- Production service released 2019*
- Prices for 2019-20 released March 2019*
- Subscription service released August 2019*

*Current plan, subject to change!





What does the service look like?





What does the service look like?







Recent Developments

- Print function added
 - A4 and A3 sizes
- World Panorama data added December 2018
- OSM data available in DWG format





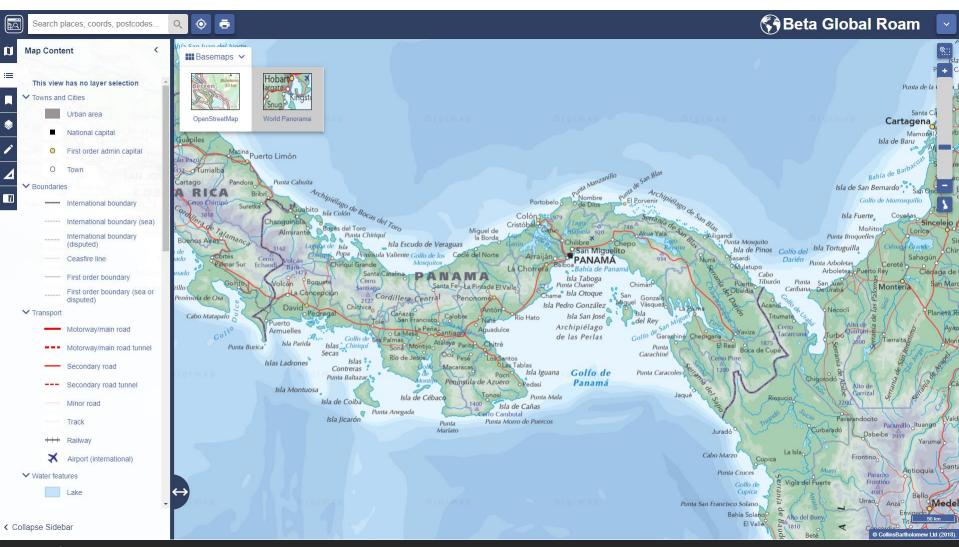
World Panorama data

- Collins Bartholomew
- Raster
- Small scale
- Origins in the Times Atlas of the World
- Available in Global Roam only at present





Wold Panorama data





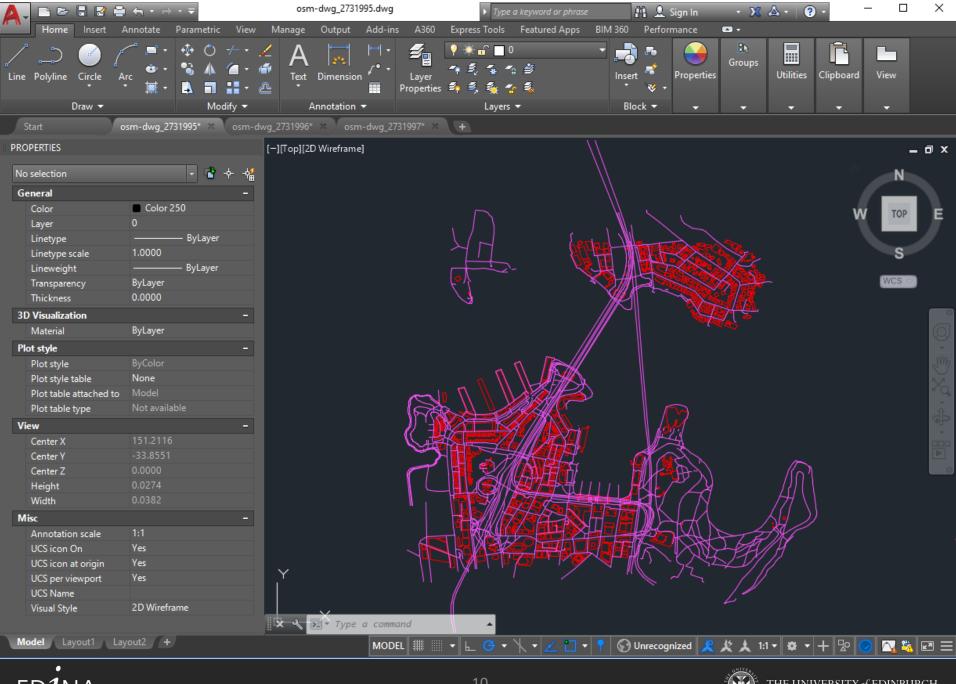


Breaking News: OSM in DWG format

- Content:
 - Road Centrelines (magenta)
 - Building Outlines (red)
 - Lines not polygons
- Area limit: 25km²
- Attributes visible in properties

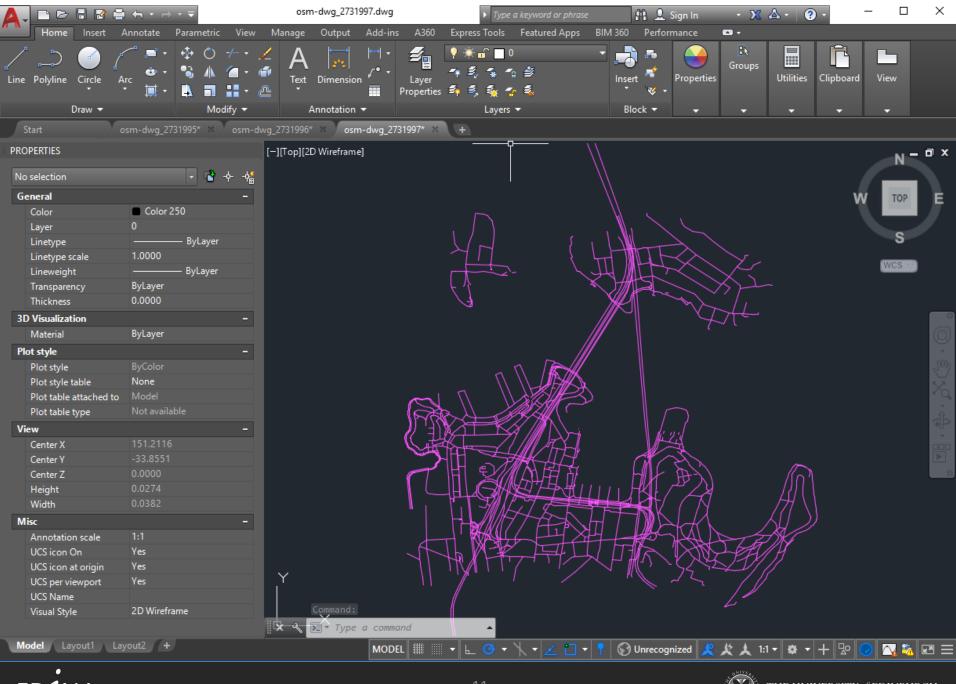






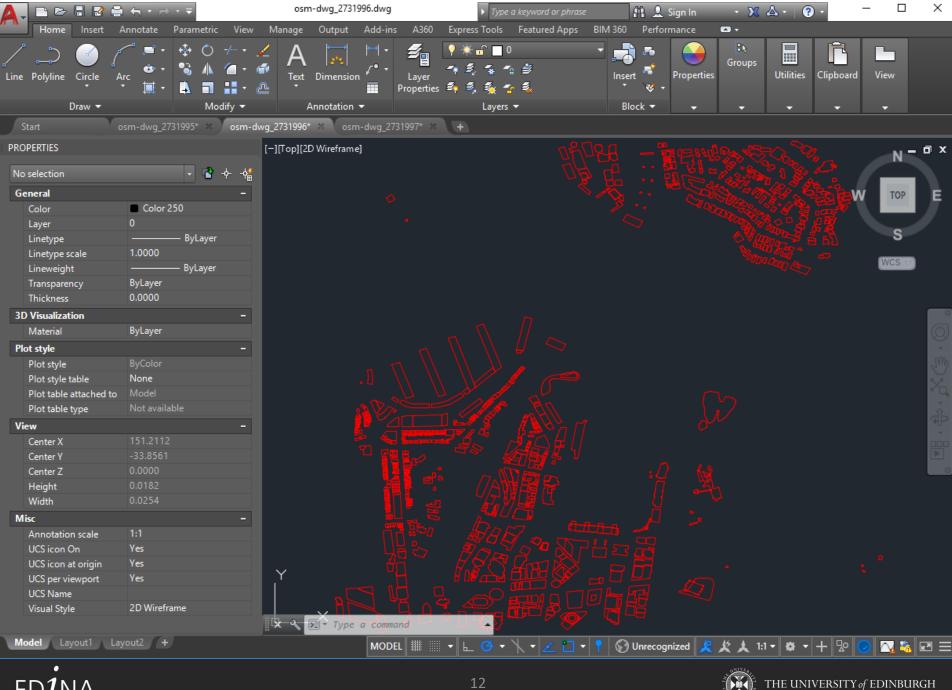






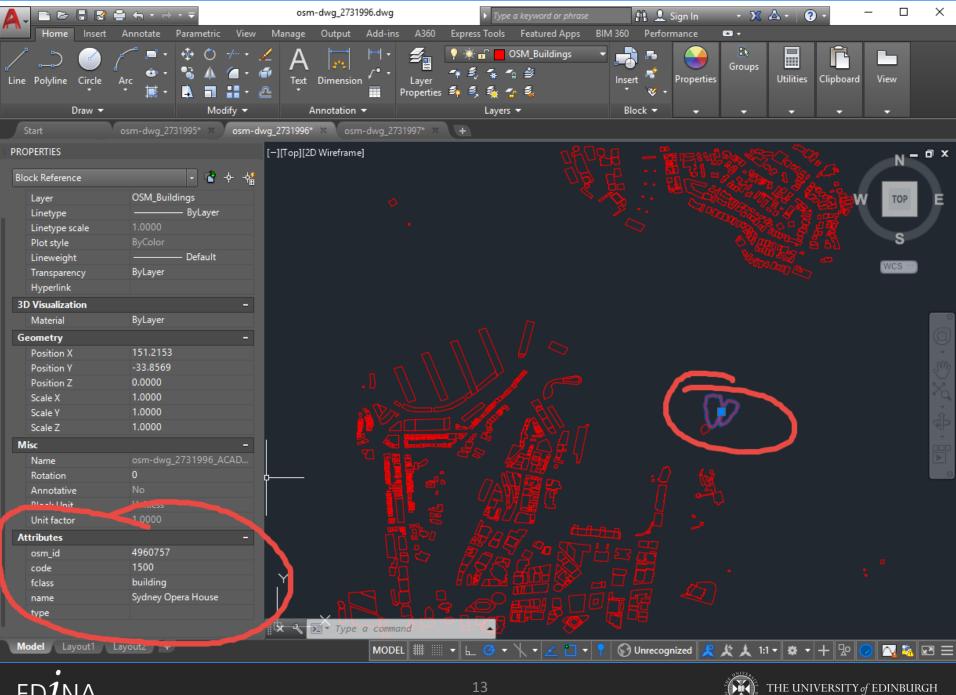
















Current Developments

- Natural Earth available for download
- Updating OpenStreetMap content/features for Global Roam and Download
- Customised maps in Global Roam



Questions?

We'll be around for the next 5 minutes



