

1:25 000 Scale Colour Raster

User guide and technical specification

1:25 000 Scale Colour Raster

User guide

Contents

Section		Page no
Preface		
	Contact details	
	Use of the product	
	Purpose and disclaimer	
	Copyright in this guide	
	Data copyright and other intellectual property rights	
	Trademarks	
	Back-up provision of the product	
	Using this guide	
Chapter 1	Introduction	
Chapter 2	Content	
	Settlements	
	Man-made structures	
	Transport	
	Water features	
	Natural landscape features	
	Rights of way and access land	
	Height	6
	Administrative boundaries	
	Tourist information	
	Heritage and archaeological sites	
	Coastline and coastal features	
	National Grid lines	
	Annotation	
Chapter 3	Scale	
	Coordinates	
	Coverage	
Chapter 4	Formats	
	TIFF	
Chapter 5	Data compression	
	Image compression	
	Lossless compression	
	Lossy compression	
Chapter 6	Georeferencing	
Chapter 7	Revision	
Chapter 8	Data measures	
Annexe A	Case study	
	Transport Direct	
_	Underpinning multi-mode transport services	
Annexe B	Metadata	
Annexe C	Product and service performance report form	16

v2.4 - 11/2010

D05300_08

Preface

This user guide (hereafter referred to as the guide) is designed to provide an overview of 1:25 000 Scale Colour Raster (hereafter referred to as the product) and it gives guidelines and advice on how a customer might derive the maximum benefit from the product. It assumes a general knowledge of geographic information. If you find an error or omission in this guide, or otherwise wish to make a comment or suggestion as to how we can improve the guide, please contact us at the address shown below under contact details or complete the product and service performance report form at annexe C and return it to us.

Contact details

Our Customer Service Centre will be pleased to deal with your enquiries:

Customer Service Centre Ordnance Survey Adanac Drive SOUTHAMPTON SO16 0AS

General enquiries (calls charged at local rate): +44 (0)8456 05 05 05

Dedicated Welsh Language HelpLine: 08456 05 05 04

Textphone (deaf and hard of hearing users only please): +44 (0)23 8005 6146

customerservices@ordnancesurvey.co.uk

www.ordnancesurvey.co.uk

This document has been screened in accordance with the requirements set out in Ordnance Survey's Equality Scheme. If you have difficulty reading this information in its current format and would like to find out how to access it in a different format (Braille, large print, computer disk or in another language), please contact us on: +44 (0)8456 05 05 05.

Use of the product

The terms and conditions upon which the product, including this guide, is made available to you and your organisation are contained in the customer contract made between you and Ordnance Survey. If there is an inconsistency between the terms of your customer contract and this guide, then the terms of your customer contract prevail. If you or your organisation has not signed a valid current customer contract then you are not entitled to use the product.

Purpose and disclaimer

This guide is provided for guidance only and does not constitute any warranty, representation, undertaking, commitment or obligation (express or implied) about the product or its suitability for any particular or intended purpose. Any warranties, representations, undertakings, commitments and obligations given by Ordnance Survey about the product and/or its suitability for any particular or intended purpose are set out in your customer contract. It is your responsibility to ensure that this product is suitable for your intended purpose.

Ordnance Survey does not accept any liability (whether for breach of contract, negligence or otherwise) for any loss or liability you or any third party may suffer in relying on this guide and any guidance, suggestion, advice or explanation provided in it. Any liability that Ordnance Survey has to you in relation to the product, its supply, use, accuracy, data supplied, functionality or any other liability arising out of or in connection with the product is limited as set out in your customer contract.

We may change the information in this guide at any time without notice.

We do not accept responsibility for the content of any third party websites referenced or accessed in or through this guide, any contractual documentation, and/or the Ordnance Survey website.

Copyright in this guide

This guide (including for the avoidance of doubt any mapping images reproduced herein) is © Crown copyright 2010. All rights reserved.

Any part of this guide may be copied for use internally in your organisation or business so that you can use the product for the purpose for which it is licensed to your organisation or business (but not otherwise).

No part of this guide may be reproduced or transmitted in any form or by any means (including electronically) for commercial exploitation without the prior written consent of Ordnance Survey.

No part of this guide may be copied or incorporated in products, services or publications that you generate for onward sale, or as free promotional or support materials, without the prior written consent of Ordnance Survey.

Data copyright and other intellectual property rights

The Crown (or, where applicable, Ordnance Survey's suppliers) owns the intellectual property rights in Ordnance Survey digital map data.

Full details of the terms and conditions under which Ordnance Survey digital map data may be processed and/or manipulated or copied by a customer – whether or not for use on PCs or workstations or for making hard copies – are available from the Customer Service Centre, please see contact details. You should check the terms and conditions with us before using the data. It is also the responsibility of the holder of the digital map data to ensure that any plotted or printed output contains the required copyright and database acknowledgements in a conspicuous position.

Trademarks

Ordnance Survey, the OS Symbol and OS are registered trademarks of Ordnance Survey, the national mapping agency of Great Britain.

Acrobat Reader and Adobe are registered trademarks of Adobe Systems Incorporated.

English Heritage is a registered trademark of Historic Buildings And Monuments Commission For England. Intel is a registered trademark of Intel Corporation.

Motorola is a registered trademark of Motorola, Inc.

The National Trust is a registered trademark of The National Trust For Places Of Historic Interest Or Natural Beauty. Unisys is a registered trademark of Unisys Corporation.

Unix is a registered trademark of X/Open Company Ltd.

Back-up provision of the product

You are advised to copy the supplied data to a backup medium.

Using this guide

The documentation is supplied in portable document format (PDF) only. Free Adobe® Reader® software, which displays the guide, incorporates search and zoom facilities and allows you to navigate within. Hyperlinks are used to navigate between associated parts of the guide and to relevant Internet resources by clicking on the blue hyperlinks and the table of contents.

If you are unfamiliar with any words or terms used and require clarification please refer to the glossary at the end of the document.

Chapter 1 Introduction

The 1:25 000 Scale Colour Raster data product mirrors the popular OS Explorer Map series, showing a detailed overview of environmental and leisure features. It can provide the ideal mapping backdrop upon which to overlay business information. 1:25 000 Scale Colour Raster's backdrop can then be overlaid with other Ordnance Survey vector products or a customer's own geographic/business data, besides being a useful background map in its own right. As 1:25 000 Scale Colour Raster is aimed at professional/business markets, its graphic specification can provide assistance with:

- Environme ntal applications
- Leisure applications
- C onstruction
- Enginee ring
- · Planning and licence applications
- Farm/e state/property management
- Real estate

Screen images can be plotted to produce a high-quality map. An example of the data is shown in figure 1 below.

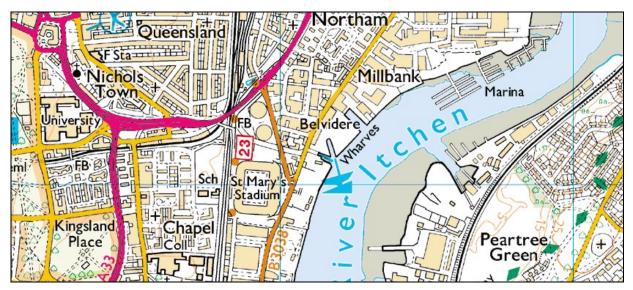


Figure 1: an extract of 1:25 000 Scale Colour Raster

Chapter 2 Content

1:25 000 Scale Colour Raster includes the following features.

Settlements

Buildings are generalised and shown with stipple infill and cartographically-placed text to indicate settlement name and extent.

Man-made structures

Structures are indicated by line, building or symbol and supplemented with text description for all distinctive named features.

Transport

Transport features depicted include tracks, paths, roads, railway lines (single and multiple track), railway stations, airports and airstrips, cycle routes, ferries and ferry ports, coach and major bus stations.

Water features

Water features are shown in blue with associated descriptive text. A distinction is made between natural (cyan) and man-made (black) water features, with the exception of canals (cyan).

Natural landscape features

Different types of natural features and vegetation are shown by symbol or colour tint, including woods, rock, scree, boulders, sand, shingle, mud and slope.

Rights of way and access land

The following routes are depicted on this product:

- · Rights of way
- · Footpaths, including permissive
- · Bridleways, including permissive
- · Byways open to all traffic
- Re stricted byways
- Other routes with public access (ORPAs)
- National Trails and Long Distance Routes
- Re creational routes
- Rights of way are not shown in Scotland
- · Acce ss land

Portrayal of access land is intended as a guide to land that is normally available for access on foot, for example, access land created under the *Countryside and Rights of Way Act 2000*, and land managed by The National Trust[™], Forestry Commission, Woodland Trust, National Parks and local authorities.

Height

Ground survey heights and air survey heights are depicted.

Surface heights are to the nearest metre above mean sea level. Heights shown close to a triangulation pillar refer to the ground level height at the pillar and not necessarily at the summit.

Administrative boundaries

National, county, district, unitary boundaries, civil parish and constituency boundaries are all depicted.

Tourist information

Selected tourist and leisure information is normally restricted to features providing public access or services. Tourist information is shown by a cyan symbol using, where possible, nationally-recognised symbols. Where appropriate, symbols also have black distinctive names, for example, all country parks, major gardens and so on. A full list of the tourist features in 1:25 000 Scale Colour Raster is at annexe B.

Heritage and archaeological sites

Depiction includes information supplied by English Heritage[®], the Royal Commission on the Ancient and Historical Monuments of Scotland, and the Royal Commission on the Ancient and Historical Monuments of Wales.

Coastline and coastal features

Low and high water, man-made and natural landscape features are all depicted.

National Grid lines

National Grid lines shown at 1-km intervals.

Annotation

Descriptive and distinctive names are depicted as text.

Chapter 3 Scale

1:25 000 Scale Colour Raster is derived from the source data used to create its graphic counterpart, the OS Explorer Map series.

Generalisation is used to emphasise, simplify, select and sometimes omit features to produce a cartographic representation of the landscape at a scale of 1:25 000.

The nominal scale of the product is 1:25 000, but recommended minimum-to-maximum scale range is 1:8 000 to 1:25 000 scale.

Coordinates

1:25 000 Scale Colour Raster is available in National Grid coordinates, which are expressed in metres relative to an origin set to a point west of the Isles of Scilly. These coordinates can easily be spatially related to other surveys, drawings, datasets or Ordnance Survey products. Customers can visit the British National Grid pages of Ordnance Survey's website for more information.

Coverage

1:25 000 Scale Colour Raster is supplied in standard 10 km by 10 km tiles aligned to the National Grid.

Chapter 4 Formats

1:25 000 Scale Colour Raster comes in Tagged Image File Format (TIFF uncompressed and compressed), LZW and packbit compressed formats.

LZW (Lempel-Ziv-Welch) is a lossless compression (see chapter 5).

TIFF PackBits is a lossless compression scheme that is supported by virtually all applications that can import TIFF graphics.

TIFF

TIFF is a file-based format for storing and interchanging raster images, with the most recent version – 6.0 – published in 1992.

There are two types of architecture for a TIFF. Many mainframe computers use what is known as a big-endian (Motorola®) architecture. Most modern computers, including personal computers (PCs), use the little-endian (Intel®) system. 1:25 000 Scale Colour Raster TIFFs are supplied with Intel architecture. Converting between these two systems is possible but, as a general rule, modern software should be expected to handle both of these outputs without operator intervention.

The 1:25 000 Scale Colour Raster conforms to the TIFF 6.0 standard. Customers are recommended to contact their system suppliers to ensure that it can read the Intel/little-endian TIFF architecture.

Chapter 5 Data compression

The data volumes for each file format are influenced by the level of data compression.

Image compression

When an image is compressed, duplicated data that has no value is removed or saved in a shorter form, reducing a file's size. For example, if large areas of water are the same tone, only the value for one pixel needs to be saved, together with the locations of the other pixels with the same colour. When the image is edited or displayed, the compression process is reversed. When raster data is compressed, not only are the data volumes reduced, but the user can download, display, edit and transfer images more quickly.

There are two forms of compression: lossless and lossy.

Lossless compression

As its name suggests, lossless compression does not lose information within an image. Lossless compression retains the original quality of an image when it is uncompressed. This process does not provide much compression, so file sizes remain large. Lossless compression is used mainly where detail is important, such as when planning to make large prints.

Lossy compression

This process degrades images to some degree, meaning that the decompressed image is not quite the same as the original. The more an image is compressed, the more degraded it becomes. In many situations, such as posting images on the Internet or printing small- to medium-sized prints, the image degradation is not so obvious. If a lossy compressed image is over-enlarged, the degradation will become apparent, and therefore, 1:25 000 Scale Colour Raster is not supplied using this compression.

TIFF

TIFF is one of the most commonly used *lossless* image formats. TIFF is primarily designed for raster data interchange, and is supported by numerous image-processing applications. This permits much more efficient access to very large files that have been compressed.

Chapter 6 Georeferencing

To be able to view each tile in the correct geographic relation to the National Grid and to each other, the tiles must be georeferenced. Geographical information systems (GIS) typically provide georeferencing as part of their functionality, but for each set of tiles, it is necessary to provide the information on how the tiles should be ordered.

Ordnance Survey provides this information in a set of georeferencing files, also known as *world* files. A complete set for 1:25 000 Scale Colour Raster is available to download free of charge from the 1:25 000 Scale Colour Raster product page on the Ordnance Survey website.

There are several different types of world file. Prior to downloading one of the sets, customers are advised to check with their system suppliers to find out which type their system supports.

The conventions behind the files' creation can be found in chapter 4 of the technical specification. By using the conventions outlined there, this means that other datasets using the same conventions can be imported into the same GIS to add value to the raster map; for example, overlaying a routing or logistics network over the map or displaying a customer's demographic information.

The georeferencing files should be saved in the same directory as the files of the map tiles themselves.

Chapter 7 Revision

1:25 000 Scale Colour Raster is updated via a revision programme. The revision programme mirrors that of the OS Explorer Map series, and is determined by assessing the following factors:

- kno wn surveyed change;
- · change intelligence gathered from a range of sources; and
- · consideration is given to how long since an area was last revised.

Priority is given to prestige sites categorised as significant items of change, such as major road construction projects. Significant items of survey change relevant to the scale are captured during the revision programme.

Where a line feature ends by intersecting the tile edge, it is matched with its corresponding feature on the adjacent tile so that both features end on the same unique coordinate. The representation of detail across the tile edge will be of a cartographically-acceptable standard when plotted or displayed at scale.

Changes are applied to the data and supplied to customers in May and November each year. For 1:25 000 Scale Colour Raster, only tiles that have changed since the previous supply are provided to help with customers' data management.

Chapter 8 Data measures

Ordnance Survey measures the data in its products in one or more of the ways set out in table 1 below.

Table 1 Definitions of data measures

Data measure	Definition	Sub-measure	Definition	
Completeness	Presence and absence of features against the specified data content*	Omission	Features representing objects that conform to the specified data content but are not present in the data	
		Commission	Features representing objects that do not conform to the specified data content but are present in the data	
Logical consistency	Degree of adherence to logical rules of data structure, attribution and relationships	Conceptual consistency	How closely the data follows the conceptual rules (or model)	
		Domain consistency	How closely the data values in the dataset match the range of values in the dataset specification	
		Format consistency	The physical structure (syntax): how closely the data stored and delivered fits the database schema and agreed supply formats	
		Topological consistency	The explicit topological references between features (connectivity) – according to specification	
Positional accuracy	Accuracy of the position of features	Absolute accuracy	How closely the coordinates of a point in the dataset agree with the coordinates of the same point on the ground (in the British National Grid reference system)	
		Relative accuracy	Positional consistency of a data point or feature in relation to other local data points or features within the same or another reference dataset	
		Geometric fidelity	The 'trueness' of features to the shapes and alignments of the objects they represent*	
Temporal accuracy	Accuracy of temporal attributes and temporal relationships of features	Temporal consistency	How well ordered events are recorded in the dataset (life cycles)	
		Temporal validity (currency)	Validity of data with respect to time: the amount of real-world change that has been incorporated in the dataset that is scheduled for capture under current specifications	
Thematic accuracy (attribute accuracy)	Classification of features and their attributes	Classification correctness	How accurately the attributes within the dataset record the information about objects*	

^{*}When testing the data according to the dataset specification against the 'real world' or reference dataset.

Annexe A Case study

Transport Direct

Underpinning multi-mode transport services

Transport Direct is the first ever web portal giving instant access to comprehensive journey information by both public and private transport across Great Britain. It includes a journey planner, maps, live travel information and onward links to coach and rail fares and ticketing services from different travel retailers. As it develops, the portal will also incorporate services such as information on hotels, restaurants and other points of interest. Read more at:

http://www.ordnancesurvey.co.uk/oswebsite/products/osmastermap/layers/itn/casestudies/TransportDirectcasestudy.pdf

Annexe B Metadata

ISO 19115 compliant UK GEMINI discovery level metadata is provided for the data and can be found on the Glgateway[®] (www.gigateway.org.uk)

The following is a detailed description of the metadata elements that are provided on the Glgateway:

Title: The title of the product.

Abstract: The abstract gives a brief description of the product.

Currency: The currency takes the form of date of last update for the feature.

Lineage: The lineage metadata takes the form of product specification name and date of product specification.

Spatial extent: The spatial extent is supplied in the form of geographic identifiers (for example, England, Scotland and Wales) and in the form of geographic coordinates.

Spatial reference system: The spatial reference system for all products takes the form of a British National Grid system, namely OSGB36[®].

Data format: Data format takes the form of the name of the format or formats the product is supplied in.

Frequency of updates: Frequency of update takes the form of a stated period of time.

Distributor contact details: Distributor contact details include with postal address, phone number, fax number, email address and website.

Data originator: Given as the company having primary responsibility for the intellectual content of the data source; in all cases this will be Ordnance Survey.

Other metadata available includes keywords, start date of data capture, access constraints, use constraints, level of spatial data, supply media and presentation details.

Annexe C Product and service performance report form

Ordnance Survey welcomes feedback from its customers about 1:25 000 Scale Colour Raster.

If you would like to share your thoughts with us, please print a copy of this form and when completed post or fax it to the address below.

Your name:
Organisation:
Address:
Postcode:
Phone:
Fax:
Email:
Quotation or order reference:
Please record your comments or feedback in the space below. We will acknowledge receipt of your form within three (3) working days and provide you with a full reply or a status report within 21 working days.

If you are posting this form, please send it to:

1:25 000 Scale Colour Raster Product Manager, Ordnance Survey, Adanac Drive, SOUTHAMPTON, SO16 0AS.

If you wish to return it by fax, please dial +44 (0)8450 990494.

Any personal information that you supply with this report form will be used by Ordnance Survey only in the improvement of its products and services. It will not be made available to third parties.

1:25 000 Scale Colour Raster

Technical specification

Contents

Section		Page no
Introduction		18
	Purpose of this specification and disclaimer	
	Copyright in this specification	
Chapter 1	Specification	19
	1:25 000 Scale Colour Raster	19
Chapter 2	Legend	
	Welsh	
	Unique symbols used on 1:25 000 scale mapping	24
	Common abbreviations	25
Chapter 3	Georeferencing	
Chapter 4	Image file directory (TIFF)	27
	TIFF	
	Colour image directory (TIFF)	
Annexe A	Glossary	
	= = = = - /	

v2.4 - 11/2010

Introduction

Purpose of this specification and disclaimer

This is the technical specification (hereafter referred to as the specification) applicable to the 1:25 000 Scale Colour Raster (hereafter referred to as the product) which is referred to in the Framework Direct Licence, Specific Use Framework Partner Licence or your other customer contract for the product.

We may change the information in this specification at any time, giving you the notice period specified in the customer contract made between you and Ordnance Survey.

We do not accept responsibility for the content of any third party websites referenced or accessed in or through this specification, any other contractual documentation, and/or the Ordnance Survey website.

Copyright in this specification

This specification, (including for the avoidance of doubt any mapping images reproduced herein) is © Crown copyright 2010. All rights reserved.

Any part of this specification may be copied for use internally in your organisation or business so that you can use 1:25 000 Scale Colour Raster for the purpose for which it is licensed to your organisation or business (but not otherwise).

No part of this specification may be reproduced or transmitted in any form or by any means (including electronically) for commercial exploitation without the prior written consent of Ordnance Survey.

No part of this specification may be copied or incorporated in products, services or publications that you generate for onward sale, or as free promotional or support materials, without the prior written consent of Ordnance Survey.

Chapter 1 Specification

The following chapters include information about 1:25 000 Scale Colour Raster, file compression, symbology, georeferencing and formats.

1:25 000 Scale Colour Raster

Specification 1:25 000 Scale Colour Raster

Number of tiles in Great Britain 2 859 (edgematched)

England 1 508

Scotland 1 130Wale s 289

.....

Tile size 10 km by 10 km

Availability Nation al coverage

Resolution 254 dots per inch

Data structure Raster

Transfer format TIFF PackBits compressed.

TIFF palette 8-bit (256 colours) with LZW* compression

Storage volumes per tile 1.5–3.0 Mb compressed

Update frequency Half-yearly update in May and November (see chapter 7 in the user

guide)

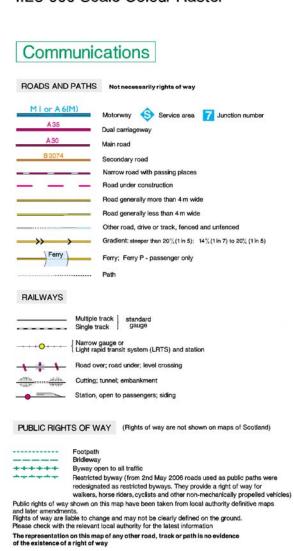
^{*} If LZW compressed formats are used then registration may be required. Information is available on the Unisys® website at www.unisys.com/about unisys/lzw/.

Chapter 2 Legend

English



1:25 000 Scale Colour Raster



OTHER PUBLIC ACCESS

 Other routes with public access (not normally shown in urban areas) The exact nature of the rights on these routes and the existence of any restrictions may be checked with the local highway authority. Alignments are based on the best information available ◆ Pational Trail / (♦) Long Distance Route ◆ Recreational Route Permissive footpath
Permissive bridleway
Permissive bridleway
Permissive bridleway
Permissive bridleway
Permissive bridleway
Permissive bridleway Traffic-free cycle route National cycle network route number - traffic free

In Scotland, everyone has access rights in law' over most land and inland water, provided access is exercised responsibly. This includes walking, cycling, horse-riding and water access, for recreational and educational purposes, and for crossing land or water. Access rights do not apply to motorised activities, hunting, shooting or fishing, nor if your dog is not under proper control. The Scottlah Outdoor Access Code is the reference point for responsible behaviour, and can be obtained at www.outdooraccess-scotland.com or by phoning your local Scottlsh Natural Heritage office. *Land Reform (Scotland) Act 2003



England & Scotland




Firing and test ranges in the area. Danger! Observe warning notices
Champs de tir et d'essai. Danger! Se conformer aux avertissements
Schiess und Erprobungsgelände. Gefahr! Warnschilder beachten
Visit www.access.mod.uk for information

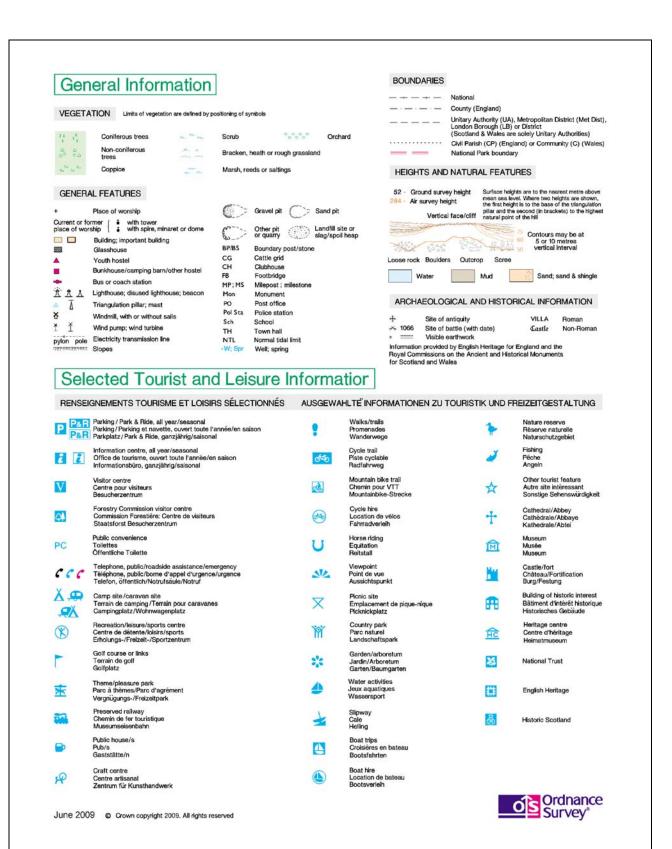
ACCESS LAND

England


Portrayal of access land on this map is intended as a guide to land which is normally available for access on foot, for example access land created under the Countryside and Riights of Way Act 2000, and land managed by the National Trust, Forestry Commission and Woodland Trust. Access for other activities may also exist. Some restrictions will apply; some land will be excluded from open access rights. The depiction of rights of access does not imply or express any warranty as to its accuracy or completeness. Observe local signs and follow the Countryside Code. Visit www.countrysideaccess.gov.uk for up-to-date information







Welsh



Information provided by English Heritage for England and the Royal Commissions on the Ancient and Historical Monuments for Scotland and Wales

VEGETATION / PLANHIGION Limits of vegetation are defined by positioning of symbols / Dangosir terfynau planhigion trwy osodiad y symbolau

Conferous trees /

Coppice / Coedlan

Non-coniferous trees / Coed di-gôn

Darparwyd gwybodaeth gan English Heritage ar gyfer Lloegr a'r Comisiynau Brenhinol Henebion ar gyfer Cymru a'r Alban

... Scrub / Prysgoed

Bracken, heath or rough grassland / Rhedyn, rhos neu laswelltir garw

office or

PUBLIC RIGHTS OF WAY / HAWLIAU TRAMWY CYHOEDDUS

Footpath / Llwybr troed Bridleway / Llwybr march +++++

Byway open to all traffic / Cliffordd yn agored i bob trafnidiaeth Restricted byway / Cliffordd gyfyngedig

From 2nd May 2006 roads used as public paths were redesignated as restricted byways. They provide a right of way for walkers, horse riders, cyclists and other non-mechanically propelled vehicles

O 2il Mai 2006, ailddynodwyd ffyrdd a ddefnyddir fel llwybrau cyhoeddus yn giiffyrdd cyfyngedig. Maent yn rhoi hawliau tramwy ar gyfer oerddwyr, marchogion, beicwyr a cherbydau di-beiriannol eraill

Public rights of way shown on this map have been taken from local authority defiritive maps and later amendments. Rights of way are liable to change and may not be clearly defined on the ground. Please check with the relevant local authority for the latest information

Daw'r hawfiau tramwy cyhoeddus a ddangosir ar y map hwn o fapiau swyddogol awdurdodau lleol a newddadau diweddarach. Mae hawfiau tramwy'n gallu newid ac mae'n bosibl nad ydynt wedi'u diffinio'n eglur ar y tir. Gofynnwch i'r awdurdod lleol perthnasol am y wybodaeth ddiweddaraf

The representation on this map of any other road, track or path is no evidence of the existence of a right of way

Nid yw dangos unrhyw ffordd neu drac neu lwybr arall ar y map hwn yn dystiolaeth bod yna hawl tramwy arnynt

OTHER PUBLIC ACCESS / MYNEDIAD CYHOEDDUS ARALL

Other routes with public access (not normally shown in urban areas) / Llwybrau eraill gyda mynediad i'r cyhoedd (ni ddangosir y rhain fel rheol mewn ardaloedd trefol)

The exact nature of the rights on these routes and the existence of any restrictions may be checked with the local highway authority. Alignments are based on the best information available

Gellir holi'r awdurdod ffyrdd lleol ynglŷn ag union natur yr hawliau ar y llwybrau hyn ac unrhyw gyfyngiadau sy'n bodoli. Mae'r alliniadau'n seiliedig ar y wybodaeth orau sydd ar gael

National Trail / Llwybr Cenedlaethol Recreational Route / Llwybr Hamdden

> Permissive footpath / Llwybr troed caniataol Permissive bridleway / Llwybr march caniataol

Footpaths and bridleways along which landowners have permitted public use but which are not rights of way. The agreement may be withdrawn

Llwybrau troed a llwybrau march y mae tirfeddianwyr wedi caniatau i'r cyhoedd eu defnyddio ond nad ydynt yn hawliau tramwy. Gellir diddymu'r cytundeb

Traffic-free cycle route / Llwybr beidio yn rhydd o draffig 1 1

National cycle network route number - traffic free/on road / Rhif llwybr rhwydwaith beicio cenedlaethol - yn rhydd o draffig/ar ffordd

ACCESS LAND / TIR MYNEDIAD

Portrayal of access land on this map is intended as a guide to land which is normally available for access on foot, for example access land created under the Countryside and Rights of Way Act 2000, and land managed by the National Trust, Forestry Commission and Woodland Trust, Access for other activities may also exist. Some restrictions will apply; some land will be excluded from open access rights. The depiction of rights of access does not imply or express any warranty as to its accuracy or completeness. Observe local signs and follow the Countryside Code. Visit www.ccw.gov.uk for up-to-date information

Nest www.cow.gov.uk for up-to-date intornation

Bweidel' ir hyn ay'n cael ei ddangos fel lir mynediad ar y map hwn fod yn ganllaw i dir
sydd fel rheol ar gael ar gyfer mynediad ar droed, er enghraifft lir mynediad a grëwyd
dan Ddeddf Cefn Gwiad a Hawliau Trarmvy 2000, a thir a reolir gan y Y'mddriedolaeth
Genedlaethol, y Comisiwn Coedwigaeth a Choed Cadw. Gall fod mynediad ar gyfer
gweithgareddau eraill yn bodoli hefyd. Bydd rhai cyfyngiadau'n berthnasol; bydd peth tir
wed?i eithno hawliau mynediad agored. Nid yw darhuin hawliau mynediad yn cyfleu
na'n datgan unrhyw warant o ran eu manwl gywfreb na'u cyflawnder. Ufuddhewch i
arwyddion lleol a dilymwd y Cod Cefn Gwiad.

Ewch i www.cow.gov.uk i gael y wybodaeth ddiweddaraf

Access land boundary and tint / Ffin tir mynediad ac arlliw

Access information point /
Pwynt gwybodaeth am fynediad

Access land in woodland area / Tir mynediad mewn ardal goediog



Firing and test ranges in the area. Danger! Observe warning notices Meysydd tario a phrofi yn yr ardal. Perygl! Fhlad ufuddhau i arwyddion rhybudd Champs de tr et d'essal. Danger! Se conformer aux avertissements Schiess und Erprobungsgelände. Gefahr! Warnschilder beachten

MANAGED Access permitted within managed controls, for example, local byelaws / Canlateir mynediad o fewn rheolaethau a reolir, er enghraifft, is-ddeddf leol

Visit www.access.mod.uk for information / Ewch i www.access.mod.uk i gael gwybodaeth

August 2009 © Crown copyright 2009. All rights reserved Awst 2009 © Hawlfraint y Goron 2009. Cedwir pob hawl

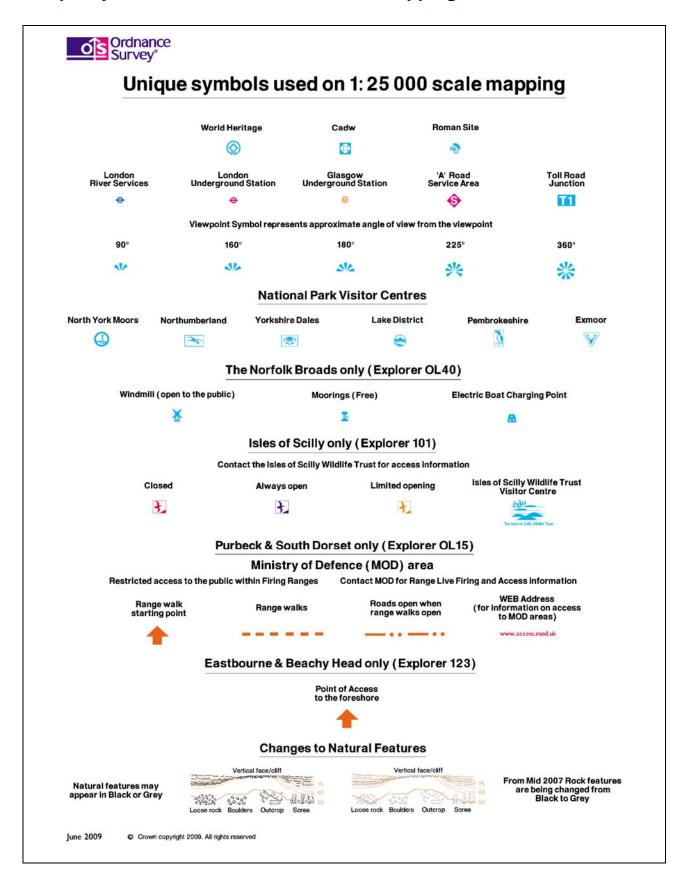




GENERAL FEATURES / NODWEDDION CYFFREDINOL HEIGHTS / UCHDERAU Place of worship / Lle addoli Surface heights are to the nearest metre above mean sea level. Where two heights are shown, the first height is to the base of the triangulation pillar and the second (in brackets) to the highest natural point of the hill Ground survey height / Uchder arolwg tir Current or former place of worship / with tower / gyda thŵr Mae uchder arwynebau i'r fetr agosaf uwchben y lefel môr gymedrig. Lle dangosir dau uchder, mae'r uchder cyntaf ar gyfer gwaelod y piler triongli, ac mae'r all (mewn cromfachau) ar gyfer pwynt uchaf naturiol y bryn Lle addoli presennol neu flaenorol with spire, minaret or dome / gyda meindwr, minarét neu gromen Air survey height / Uchder arolwg awyr Building; important building / Adeilad; adeilad pwysig **333** Glasshouse / Tŷ gwydr NATURAL FEATURES / NODWEDDION NATURIOL Bunkhouse, camping barn, other hostel / Byncws, ysgubor wersylla, hostel arall Vertical face/cliff / Wyneb unionsyth/clogwyn Contours are at Youth hostel / Hostel ieuenctid • Bus or coach station / Gorsaf fysiau Scree / Loose rock / Outcrop / Boulders / Sgri Creiglau rhydd Briglad Cerrig mawrion Triangulation pillar; mast / Piler triongli; mast A I Wind pump / Pwmp gwynt Sand; sand & shingle / Tywod; tywod a cherrig mân Wind turbine / Tyrbin gwynt Mud / Llaid pylon / pole / Electricity transmission line / peilon polyn Lein trawsyrru trydan ABBREVIATIONS / BYRFODDAU Windmill with or without sails / Melin wynt gyda hwyliau neu hebddynt X BP Boundary post / Polyn ffin Monument / Cofadail Lighthouse; disused lighthouse; beacon / Goleudy; goleudy nas defnyddir; goleufa 人九九 BS Boundary stone / Carreg ffin PO Post office / Swyddfa'r post CG Cattle grid / Grid gwartheg Pol Sta Police station / Swyddfa'r heddlu minimum Slopes / Liethrau CH Clubhouse / Tŷ clwb Sch School / Ysgol E ... Gravel pit / Grobwll Other pit or quarry / Pwll neu chwarel arall (D) FB Footbridge / Pompren TH Town hall / Neuadd v dref Landfill site or slag/spoil heap / Safle claddfa rwbel neu domen sorod/sbwriel MP Milepost / Postyn milltir MS Milestone / Carreg filltir Normal tidal limit / Terfyn arferol y llanw Sand pit / Pwll tywod NTL (11) - W; Spr Well; spring / Ffynnon; tarddell SELECTED TOURIST AND LEISURE INFORMATION / GWYBODAETH TWRISTIAETH A HAMDDEN DDETHOL P&R Parking / Park & Ride, all year/seasonal P&R Parcio / Parcio a theithio, drwy'r flwyddyn/tymhorol Golf course or links Owrs neu faes twyni golff Country park Parc gwledig Cathedral/Abbey Eglwys gadeiriol/Abaty Information centre/seasonal Canolfan gwybodaeth/tymhorol Viewpoint Gwylfan Garden/arboretum Gardd/gardd goed Museum Amgueddfa IMI Pionic site Safle pionic Nature reserve Gwarchodfa natur \mathbf{V} X HC National Park information centre Canolfan hysbysrwydd Parc Cenedlaethol Walks/trails Llwybrau Fishing Castle/fort Castell/caer Forestry Commission visitor centre Canolfan ymwelwyr Comisiwn Coedwigaeth Cycle trail Llwybr beiciau Water activities Chwaraeon dŵr Building of historic interest Adeilad o ddiddordeb hanesyddol 4 ৰ্ক্ত PC Public convenience Cyfleusterau cyhoeddus Mountain bike trail Slipway Llithrfa o d 111 English Heritage Llwybr beic mynydd Telephone, public/roadside assistance/emergency Ffôn, cyhoeddus/sefydliad moduro/argyfwng Cycle hire Hurio beiciau Boat trips Teithiau cychod Mational Trust X.P Camp site/caravan site Gwersyll/maes carafanau Public house/s Tafarn/au Boat hire Hurlo cychod • Cadw SX World Heritage site/area Safle Treftadaeth y Byd Horse riding Marchogaeth Preserved railway Rheilffordd a ddiogelwyd Recreation/leisure/sports centre Canolfan adioniant/hamdden/chwaraeon U (1) Other tourist feature Atyniadau eraill i ymwelwyr 主

August 2009 © Crown copyright 2009. All rights reserved Awst 2009 © Hawlfraint y Goron 2009. Cedwir pob hawl

Unique symbols used on 1:25 000 scale mapping



Common abbreviations

Term	Description	Term	Description
Allot Gdns	Allotment gardens	Met Sta	Meteorological station
Amb Sta	Ambulance station	MHW	Mean high water
B Rock	Boundary rock	MHWS	Mean high water springs
Bdy	Boundary	Mkt	Market
BP	•	MLW	Mean low water
	Boundary post or plate		
Br	Bridge	MLWS	Mean low water springs
BS	Boundary stone	Mon	Monument
Burial Gd	Burial ground	MP	Milepost
Car Pk	Car park	MS	Milestone
Cath	Cathedral	Multi Car	Multi-storey car park
Cemy	Cemetery	Munl	Municipal
CG	Cattle grid	Mus	Museum
CG Sta	Coastguard station	N	North
CH	Clubhouse	NTL	Normal tidal limit
Chy	Chimney	Obsy	Observatory
Coll	College	Р	Post (on 1:25 000)
Comm Cen	Community centre	Р	Post Office (on 1:50 000)
Conv Home	Convalescent home	PC	Public convenience
Cott	Cottage	PH	Public house
Crem	Crematorium	PL	Pipeline
Cvt	Convent	PO	Post Office
Dis	Disused	Pol Sta	Police station
Dismtd Rly	Dismantled railway	Pp	Pump
ELDR	European Long Distance Route	Pp Ho	Pump house
El Gen Sta	Electricity generating station	Ppg Sta	Pumping station
El Sub Sta	Electricity substation	Presby	Presbytery
Ex	Exchange	R	River
Fall	Waterfall	Rec	Rectory
FB	Footbridge	Recn Gd	Recreation ground
Ferry P	Ferry, passenger	Rems of	Remains of
Ferry V	Ferry, vehicular	Resr	Reservoir
Fm	Farm	Rly	Railway
F Sta	Fire station	S	South
Gdns	Gardens	S	Stone
Govt	Government (offices)	Sanatm	Sanatorium
Но	House	Sch	School
Hospl	Hospital	SI	Sluice
HPO	Head Post Office®	Spr	Spring
HQ	Headquarters	Sprs	Springs
H Ram	Hydraulic ram	St	Saint
Ind Est	Industrial estate	Sta	Station
Infmy	Infirmary	TA	Territorial Army
IRB Sta	Inshore rescue boat station	Tech Coll	Technical college
Inst	Institute	Tel Ex	Telephone exchange
Instn	Institution	TH	Town hall
Isoln Hospl	Isolation hospital	Tk	Track
Km	Kilometres	Toll	Toll bridge or gate
L	Loch	TV Sta	Television station
L Twr	Lighting tower	Twr	Tower
LB	London borough	Univ	University
LB Ho	Lifeboat house	Vic	Vicarage
LB Sta	Lifeboat station	W	Well
LC	Level crossing	War Meml	War memorial
Liby	Library	Wks	Works
Look Sta	Lookout station	Wr Twr	Water tower
LRTS	<u> </u>	Wr Wks	Water works
M	Light rapid transit system Metres	WT Sta	Wireless transmitting station
		vv i Sid	vviiciess transmitting station
Meml	Memorial		

Chapter 3 Georeferencing

A definition for registering raster images within a geographic framework is the process of assigning map coordinates to the raster image data and resampling the pixels of the image to conform to the map projection grid. This allows tiles of map data to be located in their correct geographic position relative to the map projection and also to themselves.

Great Britain is surveyed and mapped using the Transverse Mercator (or Gauss-Kruger) projection, so all raster tiles will be mapped to this projection as it applies to Ordnance Survey National Grid if using world or TAB files supplied by Ordnance Survey.

Within the MIF record header, the following information will be found under COORDSYS:

CoordSys Earth Projection 8, 79, "m", -2, 49, 0.9996012717, 400000, -100000 Bounds(4.17232513428e-011, 7.7486038208e-011) (700000, 1300000)

This information relates to the Transverse Mercator projection, its position relative to the rest of the world and also an individual tile's position relative to the projection. The record header is constructed as (not all fields have to be used):

CoordSys Earth Projection 8	The 8 relates to a MapInfo® identifier, in this case the Transverse Mercator projection.
79	A MapInfo identifier, in this case, this relates to Ordnance Survey of Great Britain 1936, Airy ellipsoid.
"m"	Relates to the unit of measurement, in this case, metres.
-2	This is the origin of the projection in respect of longitude.
49	This is the origin of the projection in respect of latitude.
0.9996012717	Indicates the distortion of the tile at the central meridian. A value of 1.0 would indicate no distortion at all. However, distortion within this projection is minimal, even at the far western or eastern limits.
400000, -100000	These figures indicate the false origin of the British National Grid. They represent the south-west corner of the Transverse Mercator projection which overlays Great Britain, so all coordinates for any tile, no matter what scale, will always be positive.
Bounds: (4.17232513428e- 011, 7.7486038208e-011)	These values represent the minimum bounding X and Y coordinates for the tile.
(700000, 1300000)	These values represent the maximum bounding X and Y coordinates for the tile.

Chapter 4 Image file directory (TIFF)

The image file directory for TIFF will contain a selection of the following entries:

Tag 254 (NewSubfileType)

An indication of the kind of data contained in this sub-file, for example, value = 0

Tag 256 (ImageWidth)

The number of columns in the image, the number of pixels per row, for example, value = 4000

Tag 257 (ImageLength)

The number of rows of pixels in the image, for example, value = 4000

Tag 258 (BitsPerSample)

Number of bits per component, for example, value = 8

Tag 259 (Compression)

Compression scheme used on the image data, for example, value = 5 (LZW)

Tag 262 (Photo.Interpretation)

The colour space of the image data, for example, value = 3 (RGB Palette).

Tag 270 (ImageDescription)

A string that describes the subject of the image, for example, value = 1:25 000 SU41

Tag 273 (StripOffsets)

For each strip, the byte offset of that strip, for example, 1st 4 values = 5640 19678 35692 51409

Tag 278 (RowsPerStrip)

The number of rows in each strip, for example, value = 8

Tag 279 (StripByteCounts)

For each strip, the number of bytes in that strip after compression, for example, 1st 4 values = 14038 16014 15717 15442

Tag 282 (XResolution)

The number of pixels per Resolution Unit in the Image Width, for example, value = 100/1

Tag 283 (YResolution)

The number of pixels per Resolution Unit in the Image Length, for example, value = 100/1

Tag 296 (ResolutionUnit)

Units used for Resolution, for example, value = 3 (Centimetre)

Tag 306 (DateTime)

Date and time of image creation, for example, value = 2007:06:30 12:38:41

Tag 320 (ColourMap)

Look-up table, for example, value = 1st 4 values = 22873 31354 39321 59110

Tag 33432 (Copyright)

Copyright notice, for example, value = ORDNANCE SURVEY CROWN COPYRIGHT 2007

NOTE: The values given above are relevant to 1:25 000 scale TIFF data with LZW compression.

TIFF
Colour image directory (TIFF)

	Tag number	TIFF 8-bit uncompressed	TIFF 8-bit LZW compressed
File Byte Order :		MM (Little-endian) MM	(Little-endian)
Magic Number :		42	42
Number of fields in IFD :		18	18
NewSubfileType 254		0	0
Image Width	256	4 000	4 000
ImageLength	257	4 000	4 000
BitsPerSample 258		8	8
Compression 259		1 (Uncompressed)	5 (LZW)
Photo.Interpretation	262	3 (RGB Palette)	3 (RGB Palette)
ImageDescription	270	1:25 000 TILE SU41	1:25 000 TILE SU41
XResolution 282		100/1	100/1
YResolution 283		100/1	100/1
ResolutionUnit	296	3 (Centimetre)	3 (Centimetre)
DateTime	306	2007:09:20 11:20:04	2007:09:20 11:20:04
ColorMap	320	1st 4 values = 22873 31354 39321 59110	1st 4 values = 22873 31354 39321 59110
Copyright 33432		ORDNANCE SURVEY CROWN COPYRIGHT 2007	ORDNANCE SURVEY CROWN COPYRIGHT 2007

The tag values listed in the above table are relevant to 1:25 000 scale ${\rm Intel}^{\rm @}$ TIFF raster data.

It should be noted that customers can access tag information from a raster file image by right-clicking on a TIFF data image and looking at properties, and then left clicking on summary.

Annexe A Glossary

The purpose of this chapter is to provide a glossary of terms used in the definition of products, services, licensing and other terms and conditions for 1:25 000 Scale Colour Raster.

American Standard Code for Information Interchange (ASCII)

A standard binary coding system used to represent characters within a computer.

binary digit (bit)

The smallest possible unit of data, resulting from a choice between 0 and 1.

boundary

A boundary forms the division between two similar real-world objects, for example, property boundary or administrative boundary, and is defined by one or more lines.

byte

A unit of computer storage of binary data, usually comprising 8 bits, equivalent to a character.

character

A distinctive mark; an inscribed letter; one of a set of writing symbols.

character code

The binary representation of a single element of a character set; for example, EBCDIC, ASCII.

coordinate pair

A coordinate pair is an easting and a northing.

coordinate transformation

A computational process of converting an image or map from one coordinate system to another.

compact disc (CD)

Read-only memory (CD-ROM). A data storage medium. A 12-cm disc similar to the audio CD. It is an alloy disc pitted with tiny holes and then coated in plastic. A laser head reads the pattern of the holes and translates them into binary data.

copyright

The sole legal right to print or publish a work. Crown Copyright subsists in all Ordnance Survey publications for a 50-year period, from the end of the year in which they were first published, by virtue of the *Copyright Designs and Patents Act 1988*.

customer

An organisation or individual that makes use of Ordnance Survey's data supply facilities. This includes both direct sales customers of Ordnance Survey as well as customers of Licensed Partners. It does not include anyone, or any organisation, that has access to Ordnance Survey material without charge.

data

A representation of facts, concepts or instructions in a formalised manner suitable for communication, interpretation or processing.

database

An organised, integrated collection of geographic data, which may or may not be spatial data. It is stored so that specific applications can access the data by different logical paths. A database is accessed and managed by a database management system (software for managing database information).

data format

A specification that defines the order in which data is stored or a description of the way data is held in a file or record.

data quality

Attributes of a dataset that define its suitability for a particular purpose, such as completeness, positional accuracy, currency and so on.

data structure

The defined logical arrangement of data as used by a system for data management; a representation of a data model in computer form.

data transfer medium

This is the means by which computer files are transferred from one computer to another. Transfer media may be subdivided into communications media and physical media.

dataset

Data as supplied in a particular format to customers, whether internal or external to Ordnance Survey.

density

A measure of the number of units of data held on a stated length of storage surface. For example, some magnetic tapes may be recorded at a density of 1 600 bits per inch (bpi). Often referred to as packing density.

delivery mechanism

The method of supply of data to a customer (such as offline and online).

descriptive name

A name describing a real-world object or feature (for example, *School*) as shown on the 1:25 000 Scale Colour Raster map.

definitive name

The name as shown on the 1:25 000 Scale Colour Raster map.

digital

Data that is expressed as numbers (digits) in computer-readable form.

digital update

The supply of revised digital data to a customer at a predetermined interval of time.

direct sale

A direct transaction between Ordnance Survey and a customer.

distinctive name

A text feature which forms a name that distinguishes it from other text features of the same type, for example, *Millbrook School*.

dots per inch (dpi)

The resolution, or fineness, of a raster image.

Digital Versatile Disc (DVD)

A data storage medium.

eastings

See rectangular coordinates.

JPEG

An image named after the Joint Photographic Experts Group, it uses a lossy compression format. It is designed for compressing full colour or greyscale images of natural, real-world scenes and works well on photographs. It is the defacto standard for photographs on the web.

encoding

The process of converting information to a computer-readable form, for example, digitising maps.

feature

A geographic entity such as a building or stream, either taken from a map or surveyed directly from the real world. Can be a point/symbol, text or line.

format

The specified arrangement of data, for example, the layout of a printed document, the arrangement of the parts of a computer instruction, the arrangement of data in a record.

generalisation

The cartographic process of simplifying the depiction of features to fit the output scale. For example, road widening is necessary at smaller scales to enhance their visibility.

aeocode

Assigning a geographic location to data, for example, adding coordinates to an address.

geographic coordinates

Coordinates, usually expressed as latitudes and longitudes, that define position on the Earth's surface.

georef

A definition for registering raster images within a geographic framework is the process of assigning map coordinates to the raster image data and resampling the pixels of the image to conform to the map projection grid.

gigabyte (Gb)

1 073 741 824 bytes, a measure of data storage capacity (see megabyte).

kilobyte (Kb)

1 024 bytes, a measure of data storage capacity.

Licensed Partner

Any organisation that has entered into a formal licence agreement with Ordnance Survey to market map information or to incorporate map data with their application or service.

linear feature

Map feature in the form of a line (for example, river, and boundary) that may or may not represent a real-world (existent) feature.

local origin

The local origin of rectangular coordinates is the south-west corner of the 1 km by 1 km National Grid square they identify.

map scale

The ratio between the extent of a feature on the map and its extent on the ground, normally expressed as a representative fraction, for example, 1:1250, 1:50 000 and so on.

megabyte (Mb)

1 048 576 bytes, a measure of data storage capacity (see gigabyte).

MIF

MapInfo format.

National Grid

The metric grid on the Transverse Mercator projection used by Ordnance Survey on all post-Second World War mapping to provide an unambiguous spatial reference in Great Britain for any place or entity, whatever the map scale.

northings

See rectangular coordinates.

origin

The zero point in a system of rectangular coordinates.

pixel

In the 1:25 000 scale product a pixel is a single point represented by a square.

points

A pair of coordinates.

raster data

Attribute data expressed as an array of pixels, with spatial position implicit in the ordering of the pixels.

real-world object

The real-world feature represented by a feature, for example, a building, a fence, a wood.

rectangular coordinates

Also known as x-y coordinates and as eastings and northings. These are two-dimensional coordinates that measure the position of any point relative to an arbitrary origin on a plane surface (for example, a map projection, a digitising table or a VDU screen).

stipple

Used to produce light or dark shading (for example, building/water fill); this is dependent on spacing of the dots – the denser the dots, the darker the effect.

string

A set of items that can be arranged into a sequence according to a rule.

supply format

The file format in which the data is supplied to the customer.

TAB

MapInfo format.

tag

Tags are unique numbers that are used for identifying specific information in TIFF files, for example, image width, image length, bits per sample, photo interpretation and resolution.

terminator

Character, or character string, or field, or record used to signal the end of a record, or section, or volume or database.

tile

A unit of map used to divide large areas into regular and more manageable sizes.

TIFF

TIFF is a tagged image file format-based file format for storing and interchanging raster images with the most recent version – 6.0 published in 1992.

transfer format

The format used to transfer data between computer systems. In general usage, this can refer not only to the organisation of data but also to the associated information, such as attribute codes, which are required in order to successfully complete the transfer.

transfer medium

The physical medium on which digital data is transferred from one computer system to another. For example, compact disc.

UNIX®

An operating system that supports multitasking and is used by many workstations and minicomputers.

update

The process of adding to and revising existing digital map data to take account of change.

volume

A physical unit of the transfer medium that is a single disk, or a single DVD.

Annexe B **Tourist features**

Abbey National Trust property (England and Wales)

Adventure activity centre Nature reserve Amusement park

Observatory **Angling** Oceanarium Aquarium Open farm Arboretum Ornamental drive Art centre - major centres only Owl sanctuary

Art gallery - major galleries only Park and ride - all year/seasonal

Artificial ski slope Parking (rural only) Bird garden Picnic site

Bird sanctuary – not when in nature reserve Pinetum Pleasure flights Boat hire Boat trips Pleasure park **Botanical gardens** Planetarium

Brass-rubbing centre Pony trekking Butterfly farm Pottery Campsite Preserved railway

Canal trips Public convenience (rural only)

Canoeing centre - including coastal features Public hard Caravan site Public house

Camp/Caravan site Public slipway Castle Public telephone Rare breeds centre Cathedral Recreation centre

Cave, cavern Country park Reindeer park Craft centre Reptiliary Cycle hire River cruises

Cycle trails Roman site - shown on 'Hadrian's Wall' sheets only

Deer sanctuary Safari park Deer park Sailing centre Distillery Seal sanctuary Donkey sanctuary - major sanctuaries only Shire horse centre

Dry ski slope Skiing

Electric boat charging point - shown on Ski centre

'The Broads' sheets only Ski slope – described only when artificial Emergency telephone Sports centre

Falconry centre Swannery Forestry Commission visitor centre Tennis centre

Theme park Fort Garden Tide mill

Golf course/links Tourist information centre - all year/seasonal;

includes tourist board, trail Hawk conservancy centre

Hawk reserve Viewpoint Vinevard Hawk sanctuary Visitor centre Heritage centre Walks Hill fort Hill figure – shown if accessible to the public Waterfall

Historic house Watermill Horse ridina Waterskiing centre – including coastal features

Inn (rural only) Water sports/activities – inland water areas only Karting Wildfowl centre Leisure centre Wildfowl reserve Leisure pool Wildlife centre Model village Wildlife park 24-hour moorings - shown on 'The Broads' sheet only Windmill

Motoring organisation telephone Windsurfing centre – including coastal features

Working farm Museum national heritage

Zoo

National Park information centre