

1:10 000 Scale Raster

User guide and technical specification

1:10 000 Scale Raster

User guide

Contents

| Section | | Page no |
|-----------|---|---------|
| Preface | | • |
| | Contact details | |
| | Use of the product | |
| | Purpose and disclaimer | |
| | Copyright in this guide | |
| | Data copyright and other intellectual property rights | 4 |
| | Trademarks | |
| | Back-up provision of the product | 4 |
| | Using this guide | 4 |
| Chapter 1 | Introduction | |
| Chapter 2 | Content | 7 |
| - | Scottish and Welsh place/area names | 7 |
| Chapter 3 | Scale | 8 |
| - | Coordinates | 8 |
| | Coverage | 8 |
| Chapter 4 | Formats | 9 |
| | TIFF | |
| | TIFF compressions explained | 9 |
| | BMP | g |
| | BMP structure | 9 |
| | PCX | 9 |
| | PCX structure | 9 |
| Chapter 5 | Data compression | 10 |
| | Image compression | 10 |
| | Lossless compression | 10 |
| | Lossy compression | 10 |
| | TIFF | 10 |
| Chapter 6 | Georeferencing | 11 |
| Chapter 7 | Revision | |
| Annexe A | Product and service performance report form | 13 |

v2.1 - 10/2007

Preface

This user guide (hereafter referred to as the guide) is designed to provide an overview of 1:10 000 Scale Raster (hereafter referred to as the product) and it gives guidelines and advice on how a customer might derive the maximum benefit from the product. It assumes a general knowledge of geographic information. If you find an error or omission in this guide, or otherwise wish to make a comment or suggestion as to how we can improve the guide, please contact us at the address shown below under contact details or complete the product and service performance report form at annexe A and return it to us.

Contact details

Our Customer Service Centre will be pleased to deal with your enquiries:

Customer Service Centre Ordnance Survey Romsey Road SOUTHAMPTON SO16 4GU

General enquiries (calls charged at local rate): 08456 05 05 05

Dedicated Welsh Language HelpLine: 08456 05 05 04

Textphone (deaf and hard of hearing users only please): +44 (0) 23 8079 2906

Email: customerservices@ordnancesurvey.co.uk

or visit the Ordnance Survey website at: www.ordnancesurvey.co.uk

Use of the product

The terms and conditions upon which the product, including this guide, is made available to you and your organisation are contained in the customer contract made between you and Ordnance Survey. If there is an inconsistency between the terms of your customer contract and this guide, then the terms of your customer contract prevail. If you or your organisation has not signed a valid current customer contract then you are not entitled to use the product.

Purpose and disclaimer

This guide is provided for guidance only and does not constitute any warranty, representation, undertaking, commitment or obligation (express or implied) about the product or its suitability for any particular or intended purpose. Any warranties, representations, undertakings, commitments and obligations given by Ordnance Survey about the product and/or its suitability for any particular or intended purpose are set out in your customer contract. It is your responsibility to ensure that this product is suitable for your intended purpose.

Ordnance Survey does not accept any liability (whether for breach of contract, negligence or otherwise) for any loss or liability you or any third party may suffer in relying on this guide and any guidance, suggestion, advice or explanation provided in it. Any liability that Ordnance Survey has to you in relation to the product, its supply, use, accuracy, data supplied, functionality or any other liability arising out of or in connection with the product is limited as set out in your customer contract.

We may change the information in this guide at any time without notice.

We do not accept responsibility for the content of any third party websites referenced or accessed in or through this guide, any contractual documentation, and/or the Ordnance Survey website.

Copyright in this guide

This guide (including for the avoidance of doubt any mapping images reproduced herein), is © Crown copyright 2007. All rights reserved.

Any part of this guide may be copied for use internally in your organisation or business so that you can use the product for the purpose for which it is licensed to your organisation or business (but not otherwise).

No part of this guide may be reproduced or transmitted in any form or by any means (including electronically) for commercial exploitation without the prior written consent of Ordnance Survey.

No part of this guide may be copied or incorporated in products, services or publications that you generate for onward sale, or as free promotional or support materials, without the prior written consent of Ordnance Survey.

Data copyright and other intellectual property rights

The Crown (or, where applicable, Ordnance Survey's suppliers) owns the intellectual property rights in Ordnance Survey digital map data.

Full details of the terms and conditions under which Ordnance Survey digital map data may be processed and/or manipulated or copied by a customer – whether or not for use on PCs or workstations or for making hard copies – are available from the Customer Service Centre, please see contact details. You should check the terms and conditions with us before using the data. It is also the responsibility of the holder of the digital map data to ensure that any plotted or printed output contains the required copyright and database acknowledgements in a conspicuous position.

Trademarks

Ordnance Survey and the OS Symbol are registered trademarks of Ordnance Survey, the national mapping agency of Great Britain.

Acrobat Reader and Adobe are registered trademarks of Adobe Systems Incorporated.

Intel is a registered trademark of Intel Corporation.

Motorola is a registered trademark of Motorola, Inc.

Oracle is a registered trademark of Oracle International Corporation.

Unisys is a registered trademark of Unisys Corporation.

UNIX is a registered trademark of X/Open Company Ltd.

Windows is a registered trademark of Microsoft Corporation.

Back-up provision of the product

You are advised to copy the supplied data to a back-up medium.

Using this guide

The documentation is supplied in portable document format (PDF) only. Free Adobe® Acrobat Reader® software, which displays the guide, incorporates search and zoom facilities and allows you to navigate within. Hyperlinks are used to navigate between associated parts of the guide and to relevant Internet resources by clicking on the blue hyperlinks and the table of contents.

If you are unfamiliar with any words or terms used and require clarification please refer to the glossary at the end of the document.

Chapter 1 Introduction

1:10 000 Scale Raster is the most detailed product in Ordnance Survey's raster portfolio, providing contextual map data generated from large-scale source information. 1:10 000 Scale Raster is available as both colour and black and white in a number of file formats. Examples of the colour and black and white versions are shown in figures 1 and 2 below.

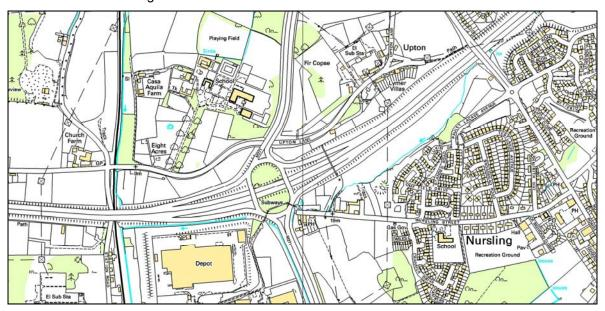


Figure 1: Example of 1:10 000 Scale Colour Raster

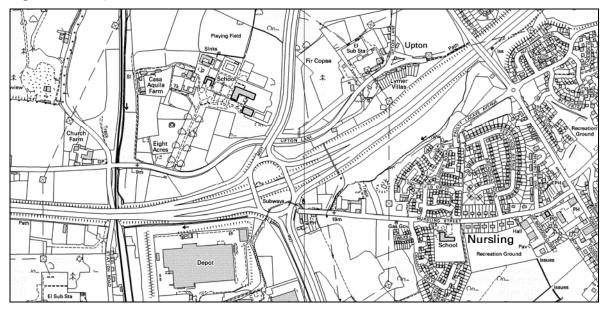


Figure 2: Example of 1:10 000 Scale Black and White Raster

The product provides an image where the detail has been converted to a grid of pixels, which can then be displayed on computer screens. The product covers all of Great Britain and is supplied as tiles aligned to the National Grid. Data is converted into a raster format at a resolution of 400 dots per inch (dpi) and a pixel is equivalent to 0.635 of a metre on the ground. This resolution has been chosen as it maintains the necessary clarity for text shown on the map. The colour version assigns a colour to each pixel, the black and white version assigns the colour black or white to each pixel.

The product can be overlaid with other Ordnance Survey products or a customer's own geographic/business data, besides providing a detailed geographic context in its own right.

1:10 000 Scale Raster is produced to provide customers with a detailed product that could be made available in a number of different formats to provide either a map of an area when used on its own or as a means of providing geographic context to help a customer visualise their own data.

1:10 000 Scale Raster is supplied as graphic image files that can easily be read by many image software packages. To view tiles in geographic relation to each other and to create the best context for its use with other Ordnance Survey or third party data, it is recommended that it is used in a geographical information system (GIS).

As can be seen from figure 1 above, the pattern of development within the landscape can clearly be seen and this makes 1:10 000 Scale Raster particularly useful for analysing data within urban areas.

1:10 000 Scale Raster is typically used to create and plot high-quality maps for producing site plans, web services showing locations, creating maps for use in reports and presentations and providing geographic context for a customer's own data (subject to the terms of that customer's licence).

Chapter 2 Content

1:10 000 Scale Raster shows the following features:

- · buildings, structures and leisure areas;
- · roads, paths and tracks;
- · vegetation and surface features;
- · water features and associated detail;
- railways and associated detail;
- · height and control information;
- archaeological and antiquity information;
- · administrative boundary information;
- text; and
- miscellaneous information remote areas, telephone lines, foot bridges, house names and all buildings.

The following administrative boundaries are shown:

| Local government | Parliamentary |
|--------------------------------------|---|
| County (England) | European electoral region |
| District (England) | Parliamentary electoral region (Scotland) |
| Greater London Assembly constituency | Parliamentary constituency (England) |
| Unitary authorities | Parliamentary constituency (Westminster) |
| Civil parish (England) | Parliamentary constituency (Scotland) |
| Community (Wales) | Assembly constituency (Wales) |
| | Assembly electoral region (Wales) |

Scottish and Welsh place/area names

Where a name has an alternative form in a different language and it is not possible to establish which of the two names is more useful and acceptable, both names will be shown. Where there is insufficient space to show both names, only one will be shown:

- In Scotland the anglicised version; and
- In Wales the Welsh version.

1:10 000 Scale Raster does not include contours, contour values, air heights or open sea stipple.

A list of other minor detail that is not included on 1:10 000 Scale Raster can be found in annexe B in the technical specification.

Chapter 3 Scale

1:10 000 Scale Raster is derived from large-scale information surveyed at:

- 1:1250 scale covering major towns and cities;
- 1:2500 scale smaller towns, villages and developed rural areas; and
- 1:10 000 scale mountain, moorland and river estuary areas.

Generalisation is used to emphasise, simplify, select and sometimes omit features to produce a cartographic representation of the landscape at a scale of 1:10 000.

The recommended printed copy or plot output is at 1:10 000 scale, but viewing the data on a computer screen is normally between 1:5000 and 1:8000 scale.

Coordinates

1:10 000 Scale Raster is available in National Grid coordinates, which are expressed in metres relative to an origin set to a point west of the Isles of Scilly. These coordinates can easily be spatially related to other surveys, drawings, datasets or Ordnance Survey products. Customers can visit the National Grid pages of Ordnance Survey's website for more information.

Coverage

1:10 000 Scale Raster is supplied in standard 5 km by 5 km tiles aligned to the National Grid. This is the equivalent in area to 2 500 hectares.

Chapter 4 Formats

1:10 000 Scale Raster comes in a number of file formats. These are:

- Tagged Image File Format (TIFF uncompressed and compressed)
- Bitmap (BMP)
- PCX (PC Paintbrush File Format)

TIFF

TIFF is a file based format for storing and interchanging raster images, with the most recent version – 6.0 – published in 1992.

There are two types of architecture for a TIFF. Many mainframe computers use what is known as a big-endian (Motorola®) architecture. Most modern computers, including personal computers (PCs), use the little-endian (Intel®) system. 1:10 000 Scale Raster TIFFs are supplied with Motorola architecture. Converting between these two systems is possible but, as a general rule, modern software should be expected to handle both of these outputs without operator intervention.

The 1:10 000 Scale Raster conforms to the TIFF 6.0 standard. Customers are recommended to contact their system suppliers to ensure that it can read the Motorola/big-endian TIFF architecture.

TIFF compressions explained

Group 3: The universal protocol for sending fax documents across telephone lines. The Group 3 protocol specifies CCITT T.4 data.

Group 4: A protocol for sending fax documents over ISDNs (integrated services digital networks). The Group 400 protocol supports images of up to 400 dpi resolution.

TIFF Packbit is a lossless compression scheme that is supported by virtually all applications that can import TIFF graphics.

BMP

BMP files are a historic file format for Windows[®] operating system. Images for black and white are 1 bit per pixel. This file format is only available for the black and white version of the product.

BMP structure

A BMP file consists of either three or four parts. The first part is a header, which includes the position of the image and the number of colours to be displayed. This is followed by an information section, which contains the image width (part 2), height (part 3), and the type of compression (part 4).

PCX

The PCX format is a relatively simple format that provides a minimum of compression using Run Length Encoding (RLE). RLE means that the file can be read from start to finish in one pass. This is only available for the black and white raster product option.

PCX structure

The PCX file itself contains two parts: the first part is called the header, which contains information about the image; the second part is the image data, which contains actual image data and colour information.

Chapter 5 Data compression

The data volumes for each file format are influenced by the level of data compression.

Image compression

When an image is compressed, duplicated data that has no value is removed or saved in a shorter form, reducing a file's size. For example, if large areas of water are the same tone, only the value for one pixel needs to be saved, together with the locations of the other pixels with the same colour. When the image is edited or displayed, the compression process is reversed. When raster is compressed, not only are the data volumes reduced but the user can download, display, edit and transfer images more quickly.

There are two forms of compression: lossless and lossy:

Lossless compression

As its name suggests, lossless compression does not lose information within an image. A lossless compression retains the original quality of an image when it is uncompressed. This process doesn't provide much compression, so file sizes remain large. Lossless compression is used mainly where detail is important, such as when planning to make large prints.

Lossy compression

This process degrades images to some degree, meaning that the decompressed image isn't quite the same as the original. The more an image is compressed, the more degraded it becomes. In many situations, such as posting images on the Internet or printing small- to medium-sized prints, the image degradation isn't so obvious. If a lossy compressed image, like the one shown in figure 3 below, is over enlarged the degradation will become apparent, and therefore 1:10 000 Scale Raster is not supplied using this compression.

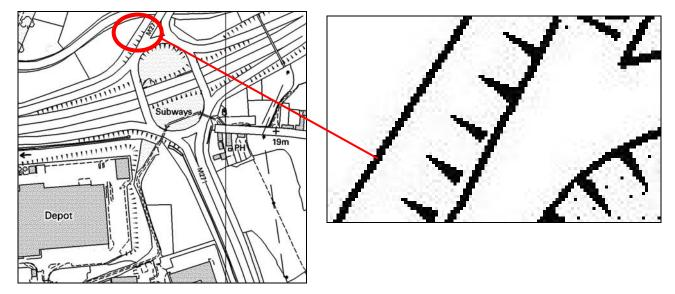


Figure 3: Enlarged lossy compressed image

TIFF

TIFF is one of the most commonly used *lossless* image formats. TIFF is primarily designed for raster data interchange, and is supported by numerous image-processing applications. This permits much more efficient access to very large files that have been compressed.

Chapter 6 Georeferencing

To be able to view each tile in the correct geographic relation to the National Grid and to each other, the tiles must be georeferenced. GIS typically provide georeferencing as part of their functionality, but for each set of tiles it is necessary to provide the information on how the tiles should be ordered.

Ordnance Survey provides this information in a set of georeferencing files, also known as world files. A complete set for 1:10 000 Scale Raster is available to download free of charge from the 1:10 000 Scale Raster product page on the Ordnance Survey website.

There are several different types of world file. Prior to downloading one of the sets, customers are advised to check with their system suppliers to find out which type their system supports.

The conventions behind the files' creation can be found in chapter 4 of the technical specification. By using the conventions outlined there, this means that other datasets using the same conventions can be imported into the same GIS to add value to the raster map. So, for example, overlaying a routing or logistics network over the map or displaying a customer's demographic information.

The georeferencing files should be saved in the same directory as the files of the map tiles themselves.

Chapter 7 Revision

The product is updated via a revision programme. The revision programme for 1:10 000 Scale Raster is determined by assessing the following factors:

- known surveyed change indicated by the surveyor;
- change indicated by photogrammetric survey (which includes rural survey sweep); and
- consideration is given to how long since an area was last revised.

Priority is given to prestige sites categorised as significant items of change, such as major road construction projects.

All tiles in the revision programme are fully revised, which means that all surveyed change is included in the revision, not just significant items of survey change.

Where a line feature ends by intersecting the tile edge, it is matched with its corresponding feature on the adjacent tile so that both features end on the same unique coordinate, and both features have the same feature code. The representation of detail across the tile edge will be of a cartographically acceptable standard when plotted or displayed at scale. This is shown in figure 4 below.





Before 1:10 000 scale edgematch

After 1:10 000 scale edgematch has taken place

Figure 4: Edgematching

A list of all of the tiles that comprise national cover is updated every month on the product page. This downloadable table provides the date of last revision for every tile in the product.

Annexe A Product and service performance report form

Ordnance Survey welcomes feedback from its customers about 1:10 000 Scale Raster.

If you would like to share your thoughts with us, please print a copy of this form and when completed post or fax it to the address below.

| Your name: |
|---|
| Organisation: |
| Address: |
| |
| |
| Postcode: |
| Phone: |
| Fax: |
| Email: |
| Quotation or order reference: |
| Please record your comments or feedback in the space below. We will acknowledge receipt of your form within three (3) working days and provide you with a full reply or a status report within 21 working days. |
| |

If you are posting this form, please send it to:

1:10 000 Scale Raster Product Manager, Ordnance Survey, Romsey Road, SOUTHAMPTON, SO16 4GU. If you wish to return it by fax, please dial 023 8079 2615.

Any personal information that you supply with this report form will be used by Ordnance Survey only in the improvement of its products and services. It will not be made available to third parties.

1:10 000 Scale Raster

Technical specification

Contents

| Section | | Page no |
|--------------|--|---------|
| Introduction | | • |
| | Purpose of this specification and disclaimer | |
| | Copyright in this specification | |
| Chapter 1 | Specification | |
| Chapter 2 | Legend | 17 |
| Chapter 3 | Georeferencing | 18 |
| Chapter 4 | Image file directory (TIFF) | 19 |
| | TIFF | |
| | Colour image directory (TIFF) | 20 |
| | Black and white image directory (TIFF) | |
| | Other formats for black and white raster data | 22 |
| | PCX: Monochrome image directory | 22 |
| | BMP: Black and white image directory | |
| Annexe A | Glossary | 23 |
| Annexe B | Other minor detail that is not included on 1:10 000 Scale Raster product | |

v2.1 - 10/2007

Introduction

Purpose of this specification and disclaimer

This is the technical specification (hereafter referred to as the specification) applicable to the 1:10 000 Scale Raster (hereafter referred to as the product) which is referred to in the Framework Direct Licence, Specific Use Framework Partner Licence or your other customer contract for the product.

We may change the information in this specification at any time, giving you the notice period specified in the customer contract made between you and Ordnance Survey.

We do not accept responsibility for the content of any third party websites referenced or accessed in or through this specification, any other contractual documentation, and/or the Ordnance Survey website.

Copyright in this specification

This specification, (including for the avoidance of doubt any mapping images reproduced herein), is © Crown copyright 2007. All rights reserved.

Any part of this specification may be copied for use internally in your organisation or business so that you can use 1:10 000 Scale Raster for the purpose for which it is licensed to your organisation or business (but not otherwise).

No part of this specification may be reproduced or transmitted in any form or by any means (including electronically) for commercial exploitation without the prior written consent of Ordnance Survey.

No part of this specification may be copied or incorporated in products, services or publications that you generate for onward sale, or as free promotional or support materials, without the prior written consent of Ordnance Survey.

Chapter 1 Specification

The following chapters include information about 1:10 000 scale colour/black and white raster data, file compression, symbology, georeferencing and formats.

Specification 1:10 000 Scale Raster

Data source 1:10 000 scale production database

England 5 702Scotland 4 014Wales 1 008

Tile size 5 km by 5 km

Availability National coverage

Resolution 400 dots per inch

Data structure Raster

stipple and other minor detail (see annexe B)

Colour

Transfer format TIFF 8-bit compressed (LZW*) and uncompressed

Storage volumes per tile Uncompressed: approx. 60 Mb

Compressed: 8 Mb-15 Mb

Black and White

Transfer format TIFF uncompressed, BMP, PCX, TIFF Group 3 compression, TIFF Group 4

compression and TIFF Packbits

NOTE: MapInfo® version 8 supports TIFF Group 4 compression.

Storage volumes per tile Uncompressed: 8 Mb

Compressed: 0.3 Mb-6 Mb

Update frequency Continuous update (see chapter 7 in the user quide)

Greyscale: A high-quality alternative to black and white data is to use a GIS to convert colour data to greyscale format.

NOTE: Greyscale file sizes are significantly larger than black and white data, for example, greyscale 60 Mb uncompressed, black and white 8 Mb uncompressed.

* If LZW compressed formats are used then registration may be required. Guidance on the Unisys[®] license is available on the Unisys website at www.unisys.com/about__unisys/lzw/.

1:10 000 Scale Raster is supplied in both colour and black and white, uncompressed and compressed formats.

Colour raster formats:

Black and white raster formats, including:

TIFF 8-bit uncompressed

• TIFF uncompressed

TIFF 8-bit LZW compressed

BMP

PCX

TIFF group 3 compression

• TIFF group 4 compression

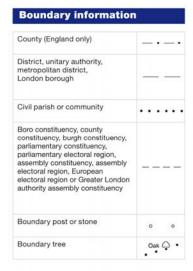
Tiff Packbits

NOTE: MapInfo version 8 supports TIFF Group 4 compression.

Chapter 2 Legend

1:10 000 Scale Raster

Legend



| Area of wooded vegetation | 00 | #4 |
|----------------------------------|--------|----------|
| Non-coniferous trees | ۵۵ | 00 |
| Non-coniferous trees (scattered) | 0 | ۵ |
| Coniferous trees | ** | #1 |
| Coniferous trees (scattered) | * | * |
| Positioned tree | ۷ | Ž. |
| Orchard | 4 | <u>۵</u> |
| Coppice or osiers | rk. | Ж. |
| Rough grassland | sviTe, | ,Tr., |
| Heath | Wr | ii Mili |
| Scrub | On_ | On. |

| Buildings | |
|--------------------|--|
| General building | |
| Important building | |
| Glasshouse | |

| ÓS S | ordnance Survey® |
|------|---------------------|
|------|---------------------|

| Height information in metres | |
|--|------------------|
| Spot heights (fixed by ground survey) | + 101 m |
| Bench mark (where shown) | ← BM 123.45 m |
| Triangulation station | Δ |

| Pylon, flare stack or lighting tower | |
|--|--------|
| General detail | |
| Underground detail | |
| Overhead detail | |
| Narrow gauge railway | |
| Multi-track railway | |
| Single track railway | |
| Point feature (for example GP/MS/MP) | |
| Non-Roman antiquity | Castle |
| Site of (antiquity) | 4 |
| Telephone line (where shown) | |
| Electricity transmission line (with poles) | |

| Water feature | 4 |
|---------------------------|--------|
| Direction of flow arrows | - |
| Mean high water (springs) | MHW(S) |
| Mean low water (springs) | MLW(S) |

The representation of a road, track or path is no evidence of a right of way.

Ordnance Survey and the OS Symbol are registered trademarks of Ordnance Survey, the national mapping agency of Great Britain.

Ordnance Survey @ Crown copyright

D03942 1106 Version 2.1b

| Gravel pit | 450300 |
|-------------------------|----------|
| | 1357555 |
| Rock | 22.2 |
| Rock (scattered) | , -, - |
| Shingle | 2500 |
| Mud | Mud |
| Boulders | 2000 |
| Boulders (scattered) | |
| Refuse tip or slag heap | (EEE) |
| Sand | Sand |
| Sand pit | |
| Slopes | 11111111 |
| Top of cliff | recent |

Common abbreviations

| Boundary information | on |
|----------------------|---|
| UA Bdy | Unitary authority |
| Dist Bdy | District |
| Met Dist Bdy | Metropolitan district |
| C | Community |
| CP Bdy | Civil parish |
| Boro Const Bdy | Borough constituency |
| | County constituency |
| | Burgh constituency |
| EER Bdy | European electoral region |
| LB Bdy | London borough |
| Asly Const Bdy | Assembly constituency |
| Asly ER | Assembly electoral region |
| P Const Bdy | Scottish parliamentary constituency |
| PER Bdy | Scottish parliamentary electoral region |
| GL Asly ConstGreat | er London authority assembly constituency |

| Other information | |
|-------------------|---------------------------|
| CG | Cattle grid |
| Chy | Chimney |
| Coli | College |
| Ct | Court |
| El Sub Sta | Electricity sub station |
| FB | Footbridge |
| FI Sk | Flare stack |
| Fn | Fountain |
| FS | Flagstaff |
| GP | Guide post |
| LC | Level crossing |
| Liby | Library |
| Meml | Memorial |
| MHW(s) | Mean high water (springs) |
| MLW(s) | Mean low water (springs) |
| Mon | Monument |
| MP, MS | Mile post or stone |
| NTL | Normal tidal limit |
| P, Ps | Post(s) or pole(s) |
| PH | Public house |
| PO | Post Office |
| Pol Sta | Police station |
| PW | Place of worship |
| Sch | School |
| Spr | Spring |
| Sta | Station |
| Tk | Tank or track |
| W | Well |

Chapter 3 Georeferencing

A definition for registering raster images within a geographic framework is the process of assigning map coordinates to the raster image data and resampling the pixels of the image to conform to the map projection grid. This allows tiles of map data to be located in their correct geographic position relative to the map projection and also to themselves.

Great Britain is surveyed and mapped using the Transverse Mercator (or Gauss-Kruger) projection, so all raster tiles will be mapped to this projection as it applies to Ordnance Survey National Grid if using World or TAB files supplied by Ordnance Survey.

Within the MIF record header the following information will be found under COORDSYS:

CoordSys Earth Projection 8, 79, "m", -2, 49, 0.9996012717, 400000, -100000 Bounds (4.17232513428e-011, 7.7486038208e-011) (700000, 1300000)

This information relates to the Transverse Mercator projection, its position relative to the rest of the world and also an individual tile's position relative to the projection. The record header is constructed as (not all fields have to be used):

| CoordSys Earth Projection 8 | the 8 relates to a MapInfo identifier, in this case the Transverse Mercator projection. |
|---|---|
| 79 | a MapInfo identifier, in this case this relates to Ordnance Survey of Great Britain 1936, Airy ellipsoid. |
| "m" | relates to the unit of measurement, in this case metres. |
| -2 | this is the origin of the projection in respect of longitude. |
| 49 | this is the origin of the projection in respect of latitude. |
| 0.9996012717 | indicates the distortion of the tile at the central meridian. A value of 1.0 would indicate no distortion at all. However, distortion within this projection is minimal even at the far western or eastern limits. |
| 400000, -100000 | these figures indicate the false origin of the British National Grid. They represent the south-west corner of the Transverse Mercator projection, which overlays Great Britain, so all coordinates for any tile, no matter what scale, will always be positive. |
| Bounds: (4.17232513428e- 011, 7.7486038208e-011) | these values represent the minimum bounding X and Y coordinates for the tile. |
| (700000, 1300000) | these values represent the maximum bounding X and Y coordinates for the tile. |

Chapter 4 Image file directory (TIFF)

The image file directory for TIFF format will contain a selection of the following entries:

Tag 254 (NewSubfileType)

An indication of the kind of data contained in this sub-file, for example, Value = 0

Tag 256 (ImageWidth)

The number of columns in the image, the number of pixels per row, for example, Value = 7874

Tag 257 (ImageLength)

The number of rows of pixels in the image, for example, Value = 7874

Tag 258 (BitsPerSample)

Number of bits per component, for example, value = 8

Tag 259 (Compression)

Compression scheme used on the image data, for example, value = 5 (LZW)

Tag 262 (Photo.Interpretation)

The colour space of the image data, for example, value = 3 (RGB Palette).

Tag 270 (ImageDescription)

A string that describes the subject of the image, for example, value = 1:10 000 HP40NE

Tag 273 (StripOffsets)

For each strip, the byte offset of that strip, for example, 1st 4 values = 64827 64970 65113 65268

Tag 278 (RowsPerStrip)

The number of rows in each strip, for example, value = 1

Tag 279 (StripByteCounts)

For each strip, the number of bytes in that strip after compression, for example, 1st 4 values = 143 143 155 155

Tag 282 (XResolution)

The number of pixels per Resolution Unit in the Image Width, for example, value = 400/1

Tag 283 (YResolution)

The number of pixels per Resolution Unit in the Image Length, for example, value = 400/1

Tag 296 (ResolutionUnit)

Units used for Resolution, for example, value = 2 (Inch)

Tag 306 (DateTime)

Date and time of image creation, for example, value = 2006:06:30 12:38:41

Tag 320 (ColourMap)

Look-up table, for example, value = 1st 4 values = 65535 0 0 0

Tag 33432 (Copyright)

Copyright notice, for example, value = ORDNANCE SURVEY CROWN COPYRIGHT 2004

NOTE: The values given above are relevant to 1:10 000 scale data.

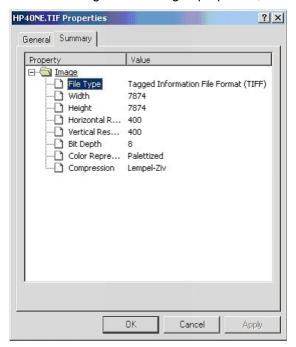
TIFF

Colour image directory (TIFF)

| | Tag number | TIFF 8-bit uncompressed | TIFF 8-bit |
|---------------------------|------------|---|---|
| | | | LZW compressed |
| File Byte Order : | | MM (Big-endian) | MM (Big-endian) |
| Magic Number : | | 42 | 42 |
| Number of fields in IFD : | | 16 | 16 |
| NewSubfileType | 254 | 0 | 0 |
| Image Width | 256 | 7874 | 7874 |
| ImageLength | 257 | 7874 | 7874 |
| BitsPerSample | 258 | 8 | 8 |
| Compression | 259 | 1 | 5 |
| | | (Uncompressed) | (LZW) |
| Photo.Interpretation | 262 | 3 (RGB Palette) | 3 (RGB Palette) |
| ImageDescription | 270 | 1:10000 TILE HP40NE | 1:10000 TILE HP40NE |
| XResolution | 282 | 400/1 | 400/1 |
| YResolution | 283 | 400/1 | 400/1 |
| ResolutionUnit | 296 | 2 (Inch) | 2 (Inch) |
| DateTime | 306 | 2006:09:20 11:20:04 | 2006:09:20 11:20:04 |
| ColorMap | 320 | 1st 4 values = 65535 0 0 0 | 1st 4 values = 65535 0 0 0 |
| Copyright | 33432 | ORDNANCE SURVEY CROWN COPYRIGHT 2004 | ORDNANCE SURVEY CROWN COPYRIGHT 2004 |

The tag values listed in the above table are relevant to 1:10 000 scale Motorola® TIFF raster data.

It should be noted that customers can access tag information from a raster file image by right clicking on a TIFF data image and looking at properties, and then left clicking on summary.



Black and white image directory (TIFF)

| | Tag number | TIFF Packbits | TIFF Uncompressed | Group 4 compression | Group 3 compression |
|-------------------------|---------------|--------------------------------------|--------------------------------------|--------------------------------------|--------------------------------------|
| File Byte Order: | | MM (Big-endian) | MM (Big-endian) | MM (Big-endian) | MM (Big-endian) |
| Magic Number: | | 42 | 42 | 42 | 42 |
| Number of fields in IFD | | 15 | 15 | 16 | 17 |
| NewSubfileType | 254 | 0 | 0 | 0 | 0 |
| Image Width | 256 | 7874 | 7874 | 7874 | 7874 |
| ImageLength | 257 | 7874 | 7874 | 7874 | 7874 |
| BitsPerSample | 258 | 1 | 1 | 1 | 1 |
| Compression | 259 | 32773 | 1 | 4 | 3 |
| | | (PackBits) | (Uncompressed) | (Group 4 Fax) | (Group 3 Fax) |
| Photo.Interpretation | 262 | 1 | 1 | 0 | 0 |
| | | (BlackIsZero) | (BlackIsZero) | (WhiteIsZero) | (WhiteIsZero) |
| FillOrder | 266 | N/A | N/A | 2 | 2 |
| ImageDescription | 270 | 1:10000 TILE HP40NE | 1:10000 TILE HP40NE | 1:10000 TILE HP40NE | 1:10000 TILE HP40NE |
| XResolution | 282 | 400/1 | 400/1 | 400/1 | 400/1 |
| YResolution | 283 | 400/1 | 400/1 | 400/1 | 400/1 |
| ResolutionUnit | 296 | 2 (Inch) | 2 (Inch) | 2 (Inch) | 2 (Inch) |
| T4Options | 292 | N/A | N/A | N/A | 4 |
| DateTime | 306 | 2006:09:20 11:50:05 | 2006:09:20 11:50:05 | 2006:09:20 11:50:05 | 2006:09:20 11:50:05 |
| Copyright | 33432 | Ordnance Survey crown copyright 2004 |

The tag values listed in the above table are relevant to 1:10 000 scale Motorola TIFF raster data.

Other formats for black and white raster data

PCX: Monochrome image directory

| File type | PCX | |
|--------------|------|---|
| Palette | | 24-Bit |
| Manufacturer | 10 | ZSoft.pcx |
| Version | 5 | Version 3.0+ of PCPaintbrush.Includes 24-bit .PCX files |
| Encoding | 1 | Bits per Pixel per Plane |
| Window Xmin | 0 | |
| Window Ymin | 0 | |
| Window Xmax | 7873 | |
| Window Ymax | 7873 | |
| Window HDpi | 400 | Horizontal Resolution |
| Window VDpi | 400 | Vertical Resolution |
| Reserved | 0 | |
| No of Planes | 1 | |
| PaletteInfo | 1 | |
| HScreenSize | 0 | Horizontal screen size in pixels (PB IV/IV+ only) |
| VScreenSize | 0 | Vertical screen size in pixels (PB IV/IV+ only) |

The values listed in the above table are relevant to 1:10 000 scale Motorola PCX raster data.

BMP: Black and white image directory

| FileType | BM (Windows or OS/2 single-image BMP) |
|---------------------|---------------------------------------|
| Reserved1 | 0 |
| Reserved2 | 0 |
| Pixel offset | 62 |
| Header Size | 40 (Windows 3.x / Windows NT BMP) |
| Pixel width | 7874 |
| Pixel height | 7874 |
| Planes | 1 |
| Bits per pixel | 1 |
| Compression | 0 (Uncompressed) |
| Size of Bitmap | 7779512 |
| X Pixels per metre | 15748 |
| Y Pixels per metre | 15748 |
| Colours in palette | 2 |
| Significant Colours | 0 |

The values listed in the above table are relevant to 1:10 000 scale Motorola BMP raster data.

Annexe A Glossary

The purpose of this chapter is to provide a glossary of terms used in the definition of products, services, licensing and other terms and conditions for 1:10 000 Scale Raster.

American Standard Code for Information Interchange (ASCII)

A standard binary coding system used to represent characters within a computer.

Binary digit (BIT)

The smallest possible unit of data, resulting from a choice between 0 and 1.

Boundary

A boundary forms the division between two similar real-world objects, for example, property boundary or administrative boundary, and is defined by one or more lines.

Byte

A unit of computer storage of binary data, usually comprising 8 bits, equivalent to a character.

Character

A distinctive mark; an inscribed letter; one of a set of writing symbols.

Character code

The binary representation of a single element of a character set; for example, EBCDIC, ASCII.

Coordinate pair

A coordinate pair is an easting and a northing (see rectangular coordinates).

Coordinate transformation

A computational process of converting an image or map from one coordinate system to another.

Compact disc

Read only memory (CD-ROM). A data storage medium. A 12-cm disc similar to the audio CD. It is an alloy disc pitted with tiny holes and then coated in plastic. A laser head reads the pattern of the holes and translates them into binary data.

Copyright

The sole legal right to print or publish a work. Crown Copyright subsists in all Ordnance Survey publications for a 50-year period, from the end of the year in which they were first published, by virtue of the *Copyright Designs and Patents Act 1988*.

Customer

An organisation or individual that makes use of Ordnance Survey's data supply facilities. This includes both direct sales customers of Ordnance Survey as well as customers of Licensed Partners. It does not include anyone, or any organisation, that has access to Ordnance Survey material without charge.

Data

A representation of facts, concepts or instructions in a formalised manner suitable for communication, interpretation or processing.

Database

An organised, integrated collection of geographic data, which may or may not be spatial data. It is stored so that specific applications can access the data by different logical paths. A database is accessed and managed by a database management system (software for managing database information).

Data format

A specification that defines the order in which data is stored or a description of the way data is held in a file or record.

Data quality

Attributes of a dataset that define its suitability for a particular purpose, such as completeness, positional accuracy, currency and so on.

Data structure

The defined logical arrangement of data as used by a system for data management; a representation of a data model in computer form.

Data transfer medium

This is the means by which computer files are transferred from one computer to another. Transfer media may be subdivided into communications media and physical media.

Dataset

Data as supplied in a particular format to customers, whether internal or external to Ordnance Survey.

Density

A measure of the number of units of data held on a stated length of storage surface. For example, some magnetic tapes may be recorded at a density of 1 600 bits per inch (bpi). Often referred to as packing density.

Delivery mechanism

The method of supply of data to a customer (such as offline and online).

Descriptive name

A name describing a real-world object or feature (for example, School) as shown on the 1:10 000 Scale Raster map.

Definitive name

The name as shown on the 1:10 000 Scale Raster map.

Digital

Data that is expressed as numbers (digits) in computer-readable form.

Digital update

The supply of digital data to a customer at a predetermined interval of time if, when the time interval has elapsed, the map has reached an agreed level of change.

Direct sale

A direct transaction between Ordnance Survey and a customer.

Distinctive name

A text feature that form(s) a name that distinguishes it from other text features of the same type, for example, Millbrook School.

Dots per inch (dpi)

The resolution, or fineness, of a raster image.

Eastings

See rectangular coordinates.

FCW

The Enhanced Compressed Wavelet (ECW) raster image compression software has been designed to compress, display, serve on the Internet and distribute raster. The key characteristic of wavelet-based compressions is that it is able to preserve a very good quality of the image with high compression ratios.

This compression format uses mathematical wavelet transformations to store image data rather than storing a grid of values for image pixels such as TIFF or other common formats. This allows a great reduction in the amount of disk space it takes to store large images, whilst retaining nearly all the original image's quality, colour and detail.

ECW is a lossy format, meaning that some information is lost when the image is converted from its original format to the ECW format. However, wavelet compression is very good at retaining the character of images, so the amount of loss is very small.

JPEG

An image named after the Joint Photographic Experts Group, it uses a lossy compression format. It is designed for compressing a full colour or greyscale images of natural, real-world scenes and works well on photographs. It is the de facto standard for photographs on the web.

Encoding

The process of converting information to a computer-readable form, for example, digitising maps.

Extended binary Coded decimal Interchange code (EBCDIC)

An 8-bit-character encoding scheme. For example, 100111100. These can also be letters or specific characters, for example, + =.

Feature

A geographic entity such as a building or stream, either taken from a map or surveyed directly from the real world. Can be a point/symbol, text or line.

Format

The specified arrangement of data, for example, the layout of a printed document, the arrangement of the parts of a computer instruction, the arrangement of data in a record.

Geographic coordinates

Coordinates, usually expressed as latitudes and longitudes, which define position on the Earth's surface.

Georef

A definition for registering raster images within a geographic framework, is the process of assigning map coordinates to the raster image data and resampling the pixels of the image to conform to the map projection grid.

Gigabyte (Gb)

1 073 741 824 bytes, a measure of data storage capacity (see megabyte).

Kilobyte (Kb)

1 024 bytes, a measure of data storage capacity.

Licensed Partner

Any organisation that has entered into a formal licence agreement with Ordnance Survey to market map information or to incorporate map data with their application or service.

Linear feature

Map feature in the form of a line (for example, river, boundary) that may or may not represent a real-world (existent) feature.

Local origin

The local origin of rectangular coordinates is the south-west corner of the 1 km by 1 km National Grid square they identify.

Map scale

The ratio between the extent of a feature on the map and its extent on the ground, normally expressed as a representative fraction, for example, 1:1250, 1:50 000 and so on.

Megabyte (Mb)

1 048 576 bytes, a measure of data storage capacity (see gigabyte).

National Grid

The metric grid on the Transverse Mercator projection used by Ordnance Survey on all post-Second World War mapping to provide an unambiguous spatial reference in Great Britain for any place or entity, whatever the map scale.

MrSid

MrSid (Multi-resolution Seamless Image Database) is a wavelet-based image compressor, viewer and file format for large raster images that enables instantaneous viewing and manipulation of images locally and over networks while maintaining maximum image quality.

Northings

See rectangular coordinates.

Oracle[®]

The relational database management system used for the 1:50 000 Scale Gazetteer.

Order

A request from a customer for the supply of map data. The scope of an order may be constrained by an agreement for a period licence service.

Origin

The zero point in a system of rectangular coordinates.

Pixel

In the 1:10 000 scale product a **pixel** is a single point represented by a square.

Points

A pair of coordinates.

Raster data

Attribute data expressed as an array of pixels, with spatial position implicit in the ordering of the pixels.

Real-world object

The real-world feature represented by a feature, for example, a building, a fence, a wood.

Rectangular coordinates

Also known as x-y coordinates and as eastings and northings. These are two-dimensional coordinates that measure the position of any point relative to an arbitrary origin on a plane surface (for example, a map projection, a digitising table or a VDU screen).

Stipple

Used to produce light or dark shading (for example, building /water fill); this is dependent on spacing of the dots – the denser the dots, the darker the effect.

String

A set of items that can be arranged into a sequence according to a rule.

Supply format

The file format in which the data is supplied to the customer.

Tag

Tags are unique numbers that are used for identifying specific information in TIFF files, for example, image width, image length, bits per sample, photo interpretation and resolution.

Terminator

Character, or character string, or field, or record used to signal the end of a record, or section, or volume or database.

Tile

A unit of map used to divide large areas into regular and more manageable sizes.

TIFF

TIFF is a tagged image file format-based file format for storing and interchanging raster images with the most recent version – 6.0 published in 1992.

Transfer format

The format used to transfer data between computer systems. In general usage, this can refer not only to the organisation of data but also to the associated information, such as attribute codes, which are required in order to successfully complete the transfer.

Transfer medium

The physical medium on which digital data is transferred from one computer system to another. For example, compact disc.

UNIX®

An operating system that supports multitasking and is used by many work stations and mini computers.

Update

The process of adding to and revising existing digital map data to take account of change.

Volume

A physical unit of the transfer medium, that is a single disk, or a single DVD.

Annexe B Other minor detail that is not included on 1:10 000 Scale Raster product

- · Airfield identification mark, runway approach lights, signal square
- · Anchorage points for radio and television masts
- Bollards, capstans, dolphins, mooring posts / rings
- Bus shelter
- · Cranes (not travelling), hoists
- · Drinking fountain, pump, hydrant, water point
- · Electricity pillar
- Hopper
- Inspection pit
- Icehouse
- Letter box
- · Lighting tower
- · Pavement pecks
- · Permanent way pecks along railways
- Railway detail (switch, slip, buffer, retarder, signal light, loading gauge, mail pick-up, signal post, water point)
- Ramp
- · Saluting battery, gun
- Sand drag
- · Water taps / troughs

Electricity transmission lines carried on single poles are shown in 1:10 000 scale basic areas (mountain and moorland) only. Those extending into other geographic areas are terminated at suitable points of detail or at a pole in a surveyed position either just inside or outside of the basic area.

The underground portions of the railways in London are not shown and stations whose entrances appear at surface level are described as Sta.