

# **Customer Information**

Write to: Customer Service Centre.

Ordnance Survey, Romsey Road, SOUTHAMPTON, United Kingdom

SO16 4GU

Telephone: 08456 05 05 05 (Lo-call) Textphone:

023 8079 2906

By email: customerservices@ordnancesurvey.co.uk Website: www.ordnancesurvey.co.uk/leisure

Reproduction in whole or in part by any means is prohibited without the prior written permission of Ordnance Survey. Ordnance Survey, the OS Symbol and OS are registered trademarks of Ordna Survey, the national mapping agency of Great Britain. Made, printed and published by Ordnance Survey, Southampton, United Kingdom. Crown copyright

### General Information

#### ND FEATURES



Buildings

I

Wood

٠. Public telephone



Airport (scheduled flights) with / without customs

Airport (non-scheduled flights) with customs facilities

 $\oplus$ 

Heliport

Ϋ́ Windmill

ì Wind turbine

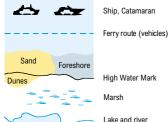
党 Î

Lighthouse, in use / disused

National Trail

National Trail - Long Distance Route - Long Distance Path

#### **WATER FEATURES**



ANTIQUITIES

※ Native fortress Site of battle (with date)

Roman antiquity Roman road (course of)

Castle =

Other antiquities

ROUNDARIES

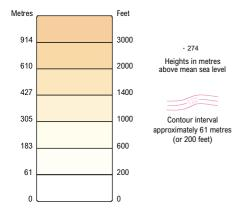




Canal

National Park

## RELIEF Heights in metres



# SCALE 1: 250 000 1 cm to 2.5 km 0 Kilometres

0 Miles

1 km = 0.6214 mile 1 grid square equals 10 kilometres

5

5 1 mile = 1.61 km

10

# 1:250 000 Scale Colour Raster

## Communications

#### **PRIMARY ROUTES**

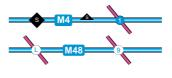
These form a network of recommended through routes which complement the motorway system. Selected places of major traffic importance are known as Primary Route Destinations and are shown on this map thus NEWTOWN/Y DRENEWYDD.

#### ROADS Not necessarily rights of way

Dual carriageway

Dual carriageway

Dual carriageway



Motorway with service area, service area (limited access) and junction with junction number

Motorway junction with limited interchange

Motorway under construction, proposed, with opening date where known

Primary route with service area full & limited opening

Primary route with roundabout or multiple level junction full & limited interchange

Primary route under construction, proposed

Main road with toll and road tunnel

Main road with roundabout or multiple level junction

Main road under construction, proposed

Secondary road with gradient steeper than 1 in 7 or 14%

Narrow road with passing places

Road generally more than 4m wide

Road generally less than 4m wide

Road with restricted access



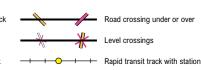
Distances in miles between markers

# **RAILWAYS**

A499

**A861** 





#### Tourist Information

Ť	Abbey, Cathedral, Priory	•	Nature or forest trail
*	Aquarium	1	Nature reserve
X	Camp site	$\Rightarrow$	Other tourist feature
<b></b>	Caravan site	P&R	Park and Ride
, <del></del> X	Camping and caravan site	<del>/\</del>	Picnic site
	Castle	AG.	Preserved railway
$\mathcal{G}$	Cave	*	Racecourse
M	Country park	3	Skiing
X	Craft centre	*	Theme Park
***	Garden	3/6	Viewpoint
	Golf course or links	<b>\</b>	Wildlife park
<b>A</b>	Historic house		World Heritage
i	Information centre / seasonal		Youth hostel
ьĞі.	Motor racing		Zoo
	Museum		