Strategi[®] User guide 6



www.ordnancesurvey.co.uk

Preface

This user guide contains all the information you need to make effective use of Strategi[®]. It is designed to help you understand the information contained in the data, as well as providing detailed technical information and the data format specification.

This user guide has been checked and validated before issue and every endeavour made to ensure that the contents are accurate. If you find an error or omission, or otherwise wish to make a suggestion as to how this user guide can be improved, please contact us at the address shown under Contact details.

The contents of this user guide will be updated by the release of replacement chapters.

Contact details

The Customer Contact Centre will be pleased to deal with your enquiries:

 Phone:
 023 8030 5030

 Fax:
 023 8079 2615

 Email:
 customerservices@ordsvy.gov.uk.

Welsh Language HelpLine [in Welsh] phone: 08456 05 05 04.

or write to:

Customer Contact Centre Ordnance Survey Romsey Road SOUTHAMPTON United Kingdom SO16 4GU

Visit the Ordnance Survey® web site at: www.ordnancesurvey.co.uk



Product performance

If you have any problems with or identify any errors in the data, or this user guide, please complete the Product performance report form at appendix C and return it to us.

Liability

Your use of the Strategi product is subject to the terms and conditions of supply and use within the Customer contract held by you or your organisation, and those terms and conditions take precedence in the event of any inconsistency between the terms of the Customer contract and this user guide.

Ordnance Survey makes every effort to ensure that data supplied is free from errors and omissions. Your remedies in the event of the data supplied containing errors and omissions are as set out in the Customer contract. It is, however, the customer's responsibility to ensure that data ordered is suitable for the intended purpose.

Delivery of Strategi

You are advised to copy the supplied data to a back-up medium.

Data copyright

All Ordnance Survey digital map data are Crown copyright. Full details of the conditions under which our digital map data may be processed and/or manipulated or copied by a customer – whether or not for use on PCs or workstations or for making hard copies – are contained in Ordnance Survey leaflet: *Copyright 1 – Business use of our digital and conventional mapping*. This is available from Copyright Licensing at the address on the previous page. You should check the terms and conditions with us before using the data. It is also the responsibility of the holder of the digital map data to ensure that any plotted or printed output contains the required copyright acknowledgement.



User guide copyright

This document is © Crown copyright 2003. All rights reserved. It is supplied with Strategi to allow you to make effective use of the data. Any part of it may be copied for your own business use. Business use is defined as actions related to business decision making or as part of day-to-day operations associated with the running of your business or organisation. No part of this document may be copied or incorporated in products, services or publications you generate for onward sale or as free promotional or support material without the prior written permission of Ordnance Survey.

Printing this user guide

If you wish to print this user guide, it is suggested that it is bound on the left side.

Trademarks

Ordnance Survey, the OS Symbol, Land-Line, Landranger, Strategi and Travelmaster are registered trademarks and Routemaster is a trademark of Ordnance Survey, the national mapping agency of Great Britain.

ArcInfo, ArcView and ESRI are registered trademarks of Environmental Systems Research Institute, Inc.

Arial and Corsiva are registered trademarks and Times New Roman is a trademark of The Monotype Corporation.

AutoCAD and Autodesk are registered trademarks and DXF is a trademark of Autodesk Inc.

GEOPLAN is a registered trademark of Yellow Marketing Information Ltd.

Helvetica is a registered trademark of Heidelberger Druckmaschinen AG.

MapInfo is a registered trademark of MapInfo Corporation.



Contents

Chapter 1	Introduction	
	Using this user guide	10
	Strategi – an introduction	
	Strategi features	12
	Strategi benefits	12
	Strategi applications	
	What you need to use Strategi	14
	Computer hardware	
	Computer software	
	Strategi supply	
	Supply unit	
	Supply options	
	Transfer formats	
	Media	
	Update	
	Strategi version numbering (or specification)	
	NTF release	
	Strategi output options	17
Chapter 2	Strategi data structure	
	Data overview	
	Basic principles	
	Data structure	
	Features	
	Lines and points	
	Feature position	
	Feature attribute data	
	Feature codes	
	Names as attributes	
	Over codes	29
	Strategi application overview	
	Typical user scenarios	
Chapter 3	Strategi content	



	Feature theme description	
	Communications	
	Water features	
	Settlements	
	Boundaries	
	Land use	
	Other features	
	Miscellaneous	
	Text	
Chapter 4	Quality statement	
	Source of Strategi	
	Currency	
	Accuracy and resolution	
	Completeness	
Chapter 5	The National Grid	
Chapter 6	NTF explained	
	An overview of Strategi in NTF	
	Attribute codes for Strategi	
	Attribute values for Strategi	
	NTF feature codes for Strategi	
	Conventions used in this user guide	
	Jackson structure	
	Version management	
	Product version	
	Product release	
	NTF version	
	Information relevant to NTF	
	Coordinates	
	Bearings	
	Attribute codes	
	Transfer set structure	
	General	
	Section body	
	Point and line features	
	Name detail	



	Node detail	71
	Data supply structure	
Chapter 7	Record structures for the transfer of Strategi in NTF	
·	NTF record list	
	Volume Header Record [VOLHDREC] 01	
	Database Header Record [DBHREC] 02	
	Feature Classification Record [FEATCLASS] 05	
	Section Header Record [SECHREC] 07	
	Attribute Record [ATTREC] 14	
	Point Record [POINTREC] 15	
	Node Record NODEREC 16	
	Geometry Record [GEOMETRY1] 21	
	Line Record [LINEREC] 23	
	Attribute Description Record [ATTDESC] 40	
	Text Record [TEXTREC] 43	
	Text Position Record [TEXTPOS] 44	
	Text Representation Record [TEXTREP] 45	
	Volume Terminator Record [VOLTERM] 99	
Chapter 8	DXF explained	
	Introduction	
	An overview of Strategi in DXF	
	Data Exchange Format (DXF)	
	Structure of Strategi in DXF	
	Feature representation	
	Line features	
	Area features	
	Name features	
	Information specific to DXF	
	Coordinate system	
	Height	
	Layer names	
	Neatline	
	Grid	
	Copyright	
	Strategi DXF layers	



Chapter 9	DXF file structure for Strategi	
	General	
	Data structure	
	Header	
	Tables	
	Blocks	
	Entities section	
Chapter 10	An overview of Strategi in Mid/Mif	
	Strategi is available in Mid/Mif	
	Structure of Strategi in MapInfo	
	Line features	
	Area features	
	Names features	
	Drawing content and format	
	Coordinate system	
	Layer names	
	Neatline	
	Grid	
	Grid values	
	Important information	
Chapter 11	An overview of Strategi in ESRI shapefile	
	Symbology table	
Appendix A	Glossary	
Appendix B	Text classifications	
Appendix C	Product and service performance report form	
Appendix D	Strategi: (MapInfo) Mid/Mif layers	
	Important information	
	1 Communications	
	Motorway	
	Primary routes	
	A roads	
	B roads	
	Minor roads – over 4 metres wide	
	Minor roads – under 4 metres wide	
	Railways	



Airport	
Heliport	
Ferries	173
National trails, long distance path and route	
2 Water features	174
Coastline	174
Sea area seed (below MHW)	
Foreshore area	174
River – primary	
River – secondary	
Other river and drains	
Canal	
Inland water (lake, reservoir, loch, pond, shoreline and so on)	176
Lighthouse	176
Lightship	176
3 Settlements	177
Settlement attribute points	
Urban area	177
4 Boundaries	178
5 Land use	178
6 Other features	
Antiquities	
Others	
Tourist	
Height	
7 Miscellaneous	
8 Geographic text	
Primary route destination	
Non-Primary route destination	
Road numbers	
Dual junction divider line	
Motorway junction numbers	
Toll	
Road distance mileage	
Road distance marker	



184
184
184
184
185
185
184 185 185 185
185
186



Chapter 1 Introduction

Using this user guide

This chapter and chapter 2 provide an introduction to Strategi, describe the data structure and illustrate potential uses. Chapter 3 contains details of the content of the data. These chapters are designed to enable users to make effective use of Strategi. Please refer to the glossary if you are unfamiliar with the terms used.

For information on specific Strategi data formats, please refer to chapters 6 to 11 of this user guide.

All aspects of Strategi discussed in this user guide relate to Strategi in both BS 7567 (NTF v2.0) and DXF[™] (AutoCAD[®] release 12 compatible) formats. If the two format versions differ in their treatment of a particular aspect, the specific differences will be stated. Icons, as shown below, will be used to denote these differences.



For convenience BS 7567 (NTF v2.0 level 3) is referred to as NTF in this user guide.



Data Exchange Format (DXF) is referred to as DXF in this user guide.



Strategi – an introduction

Strategi is detailed digital map data, ideal for applications requiring an overview of geographical information on England, Scotland and Wales. It supports a wide range of applications, including planning or environmental analysis. Users can geographically link their business information with Strategi to analyse national trends or to provide a planning overview, for example, the provision of a framework for road scheme planning.

Full technical information on Strategi data transfer formats is contained in the chapters 6 to 11 of this user guide.

The purpose of chapters 6 to 11 is to:

- Provide a brief description of the presentation of Strategi in the two transfer formats in which it is supplied:
 - BS 7567 (NTF v2.0 Level 3).
 - Data Exchange Format (DXF) (conforming to AutoCAD release 12 with extended entity data).
 - Mid/Mif.
 - Shapefile.

As part of this description, data structure diagrams are used to give greater explanation where necessary.

• Provide Licensed Partners with as much detail as necessary to enable Strategi files in NTF, DXF, Mid/Mif or shapefile to be easily understood and processed by application software.

The term *data structure* used in these chapters refers to the organisation and sequence of the records in the data file and not to the geographical topology of the data.

Because of the fundamental differences in the data format of Strategi supplied in NTF, DXF, Mid/Mif and shapefile, this user guide devotes separate chapters to these transfer formats.

Chapters 6 to 11 should be read in conjunction with chapters 1 to 3, which describe the content of Strategi.

Chapters 10 and 11 give details of Mid/Mif and shapefile formats.



Strategi features

- Coded features that give each feature a specific category, allowing users to group like features for search, display and output routines.
- Strategi is defined as a limited link and node structure. It contains points, lines and nodes. Nodes have pointers to lines (links) that join at the node but there is no explicit topology within the data. Similarly, there are lines (links) that enclose an area containing a point (seed), and again there is no explicit topology between the lines (links) and point (seed). Some points (seeds) are not contained within areas enclosed by lines (links).
- Annual updating and Ordnance Survey's comprehensive intelligence gathering ensures that high standards of currency and integrity are maintained. Version 06.00 is revised to July 2002, with major roads advanced to September 2002.
- Names are stored in attribute records and are applied to features, such as rivers and roads, as attributes of these features. Names applying to geographical names include the cartographic position for screen display. These may also be included in the attribute record of the appropriate point or line feature.

Strategi benefits

The high specification of Strategi offers a number of benefits:

- National coverage.
- The definitive 1:250 000 scale dataset for Great Britain suited to multiple applications using a geographical information system (GIS), computer-aided design (CAD) and digital mapping systems.
- Structured vector format, offering maximum functionality and allowing you to build closed polygons.
- Annually updated from maintained data source.
- Supplied as seamless data.
- Gazetteer as part of the Strategi package a 1:250 000 scale names gazetteer is supplied. The text files will contain the settlement name, admin area, and National Grid coordinates.



Strategi applications

Strategi provides a comprehensive national database of geographical (spatial) information designed to support a wide range of applications. Strategi is a small scale cartographic base for strategic planning and analytical processes.

The list of potential applications is by no means exhaustive; some examples are:

- Route planning.
- Environmental analysis.
- What if? analysis.
- Statistical analysis for social, environmental or marketing decision making.
- Linking and integrating user's own information with spatial data.
- Customised graphic output.



What you need to use Strategi

Computer hardware

This product may be used on a wide range of hardware platforms (provided sufficient memory and storage facilities are available), varying from desktop PCs using GIS or CAD to mainframe computers with specialised translators and applications. However, file sizes have increased and you may need extra memory capacity, especially for DXF data.

Computer software

Strategi is supplied as data only and does not include software for data viewing or manipulation. Strategi supplied in NTF or DXF will require specific software such as GIS or CAD.

NTF is a nationally agreed standard for the transfer of geographical data. NTF allows users of GIS to customise their own definition of the data for display and/or plotting for their specific applications.

Strategi is also available as data in Mid/Mif and shapefile formats, which require specific software such as MapInfo[®] Professional or ArcView[®].



Strategi supply

Supply unit

Strategi is supplied as seamless data files. Great Britain is supplied as two files – GB north and GB south. Country coverages are hard-cut to 5 km from the national border.

Supply options

The options for data supply are as follows for both NTF, DXF, Mid/Mif and Shapefile formats:

- A complete database of Great Britain
- Country datasets:
 - England
 - Scotland
 - Wales

Transfer formats

This user guide supports the following formats:

- BS 7567 (NTF v2.0 Level 3).
- DXF conforming to AutoCAD release 12 with extended entity data.

Media

Strategi is supplied on CD-ROM only.



Update

Updates are provided for each operative year of your licence.

Strategi version numbering (or specification)

The following gives details of the product specification identity and their relationship to Ordnance Survey data capture specifications. This user guide reflects the product specification current at the date of this user guide. Version details of these specifications are also stated.

Product Strategi	Product specific Strategi_02.00	ation		
Transfer format	Transfer format specifications:			
Name	BS 7567 (NTF v2.0)	DXF (release 12)		
Level	3	, ,		
Version	2	1		
Issue date	15 May 1992	1 January 1997		

NTF release

The current release is NTF v2.0 and will be supplied until further notice. The NTF version is indicated by the {NTFVER} field of the Volume Header Record [VOLHDREC]. The effective date of the definition of NTF v2.0 in Strategi is 15 May 1992 and is indicated by the {DDATE} field of the Database Header Record.



Strategi output options

Strategi is inert data. It requires software (not provided by Ordnance Survey) to display it on a screen or to plot it out as hard copy.

The parameters defining colours, line styles, text styles, symbols and so on should be built into user software.

Strategi may be customised by viewing or plotting features in different colours, line styles and scales to suit different applications. Certain classes of features may be omitted from customised plans on the basis of selection by feature code and attributes.



BS 7567

The parameters defining colours, line styles, text styles, symbols and so on are embedded within the DXF file, as is customary with this CAD format.

The resolution of Strategi will support plotted or displayed output at a range of scales around the nominal scale of the source mapping.

User warning:

Plotting at too small a scale will result in a map of cluttered appearance, with text too small to be legible.

A suggested output within 25% of a map's source scale should allow all data to be sensibly plotted or displayed.



Chapter 2 Strategi data structure

Data overview

Basic principles

Lines and/or links represent all linear features, for example, roads, railways, rivers, lakes and so on.

Points represent individual map entities and may be either free standing or enclosed by line features.

Nodes represent intersections and direction changes between links.

Each feature has associated geometry; this may be a single coordinate pair for a single point feature for a railway station or two or more coordinate pairs for a linear feature.

Each feature is classified by means of a feature code that may have one or more associated attributes.

Seed points are representative points that have attributes describing an area feature. They may fall within a polygon or be free standing.



Data structure

Strategi data is defined as a geometrically structured link and node (see figure 2.1) database. Geographical features are represented as: **points** – these are fixed positionally by one coordinate pair, for example, a roundabout feature; or **lines** – a series of connected coordinated points to represent, digitally, linear map features such as roads, rivers, settlement boundaries and so on. Points and lines within the data model determine the **geometric** (positional) characteristics of the data.

Lines and points within the data model also have associated **attributes** – these give the point or line entities meaning, that is they represent the descriptive characteristic of an entity such as a feature code, a name or a numerical value.

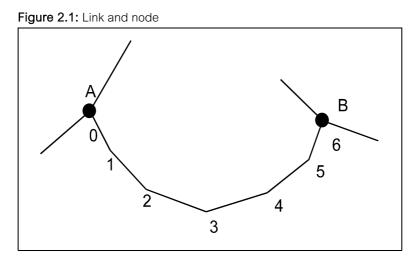


All features having the same feature code will be recorded on the same layer. DXF has a limited link and node structure; within this structure a feature may be a name, point or line. Each feature is free standing (its topological relationship to any other feature is not expressed in the data).

Other important data structural concepts include:

Networks are interconnecting linear features structurally related by means of an explicit point described as a node. Between the nodes are series of non-intersecting line segments described as links; hence, link and node – see figure 2.1. This is of special interest in GIS for network analysis processes such as shortest path computations. Proprietary GIS software is used to build and maintain networks for linear features such as roads, railways and so on. However, not all data with the potential to be a network is structured into one.

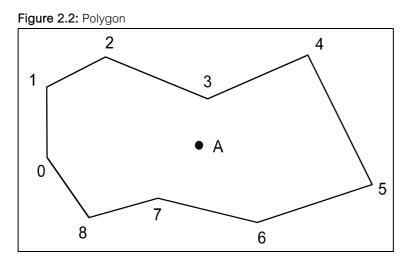




Points A and B are nodes, as they intersect with other features. The line A–B is the link and, in this example, is made up of six individual line segments.

Polygons are continuous areas defined by sets of bounding closed lines. These are implicit within the data, but can be explicitly created with appropriate software. Stored within recognisable polygons are **seed points**, sometimes described as centroids, which hold information about that polygon, for example, a town name. Unnamed polygons have a seed point that exists simply to represent the polygon feature, for example, an unnamed woodland area.





Point A is the polygon seed point for the area; attached to this point will be attributes, such as the feature code, which define it, and its definitive name – if it is named on the map. The polygon in this example comprises nine individual line segments.

There are also free-standing seed points that are not associated with a defining polygon. An example of such free-standing seed points is a geographical seed such as the *South Downs*.

GIS software provides the functionality to store, manage and manipulate this digital map data. The properties of Strategi make it suitable as the basis for users wishing to develop such applications.



Features

Strategi has two feature classes:

- point features; and
- line features.

These are arranged into recognisable map entities such as: roads, rivers, railways and lakes for line features; roundabouts, windmills, motorway junctions, and airports for point features. A full listing of individual features is given in chapters 6 and 8 for NTF and DXF respectively.

Each feature has two components:

- feature position; and
- attribute data.



Each feature recorded in Strategi should be considered as a DXF entity. Line features are recorded as DXF line(s) or polyline(s).

Point features will be recorded in the data as INSERT BLOCKS. Certain standard symbols are defined in the BLOCKS section of the data file. Attributes are stored as extended entity data.

Lines and points

Real-world geographical features are represented in the digital map data as geometric structures of lines and points. Each line or point has a geometric and attribute component.

The geometric component defines the positional characteristic of the feature, and implicit relationships exist between the lines and points based on relative position. The attribute component defines the descriptive characteristics of the feature.

Points may exist independently of lines.



An example of a geometric structure is shown in figure 2.3a.

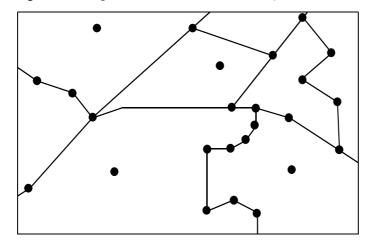
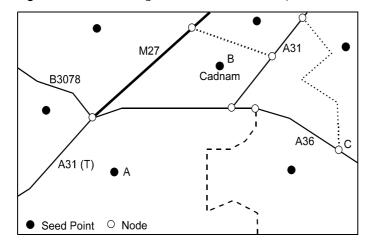


Figure 2.3a: A geometric structure of lines and points and nodes



Figure 2.3b: The same geometric structure as map features



Lines and points from the geometric structure become features when a meaning, the feature code, has been added – for example, roads are created from lines, or settlements from points.

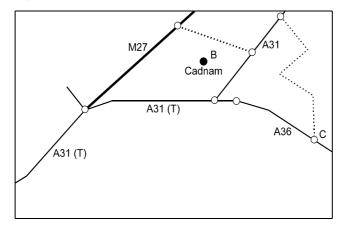
In figure 2.3b:

- Point A is a seed point that has attached to it a feature code, identifying it in this case as a woodland area.
- Point B is a seed point with a feature code that identifies it as an urban area; the seed will also carry its distinctive name attribute Cadnam.
- Point C is a special case of a point feature that shares a unique coordinate junction between intersecting features in this case, where the A36 intersects with the urban area. This is an example of a node.

Some lines and points are common to more than one map feature; as shown in figure 2.4a the area – Cadnam – shares its boundaries with the M27, A31(T), A31 and A36.



Figure 2.4a: Overlapping features



These overlapping features are stored separately within the data, as shown in figures 2.4b and 2.4c.



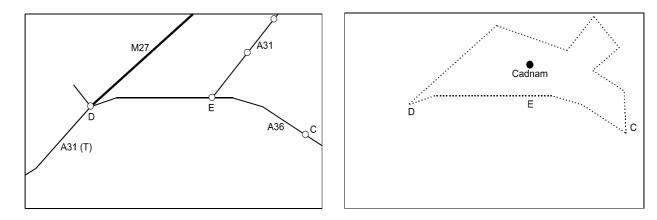


Figure 2.4b: Separate storage of overlapping features. Figure 2.4c: Separate storage of overlapping features.

The common line (D–E) to the A31(T) and the settlement polygon, and the common line (E–C) to the A36 and the settlement polygon, each represent two lines. The geometry of each feature is stored separately in the data.

Note: Within these examples, road numbers are attributes of the features.



Feature position

The geometry of map features is defined in terms of coordinates. All coordinates used in Strategi are based on the National Grid coordinate referencing system, and are quoted to a 1 m resolution.

Due to limitations of the map scale, features are generalised to give the clearest representation of the real ground position. Certain features will take priority over others according to their importance and their contribution to the usefulness of the map data. As a result of this process features may be omitted or moved to aid clarity and avoid unnecessary clutter.

The National Grid as it applies to Strategi is explained more fully in chapter 5.

Feature attribute data

An attribute is the descriptive characteristic of a feature, that is, a non-spatial element.

The geometry of the lines and points within the data would be meaningless unless they are assigned some distinguishing property. In Ordnance Survey map data terms, an attribute can be a feature code (in NTF these are numeric codes), or a distinctive name or number such as Birmingham or M40.

Attribute codes relevant to NTF and DXF are described more fully within chapters 6 to 9.



Feature codes

DXF

Each feature is classified by means of a feature code (FC). These feature codes are allocated when each feature is initially interpreted and captured from the map base. Thus an A road dual carriageway is distinguished by the feature code allocated to it from a B road single carriageway and other kinds of line feature.

Each feature is classified as belonging to a specific feature layer. These layers range in value from G8060570 to G8065901, using the *Layer Naming Convention for CAD in the Construction Industry Version 2*, which is based upon the guidelines laid down in BS 1192: Part 5 – *Guide for structuring of computer graphic information*. These feature layers are listed in chapter 8.

A further four text feature codes for layout of footnotes are included. These feature codes are listed in chapter 8.

In order to display the attributes stored as extended entity data, the following two scripts are required. These two files – *Showeed.lsp* and *Showeed.dcl* – are contained in the EXE directory on the Ordnance Survey-supplied CD-ROM and should be placed in a directory in the AutoCAD preferences search string. This should include the directory containing the map data files in DXF.

To utilise the scripts, type the following at the AutoCAD command line prompt within a drawing session:

```
AutoCAD: (load "showeed")
AutoCAD: eedd
```

Selecting a map feature will now display the allied attributes of that feature in a dialogue box. To interrogate other features, the *Re-Select* option on the user dialogue box should be chosen. The *Cancel* option will return the user to a normal AutoCAD session.

If the *eedd* command is repeated at the command prompt, the facility will again be available to the user.

The visibility of extended entity data to software other than AutoCAD release 12 will be constrained by the functionality of those individual software applications.



Each feature is classified as belonging to a specific feature code. These feature codes are listed in chapter 6.

These differences in the data are inferred during translation from Ordnance Survey's internal data format to the required customer transfer format.



Names as attributes

The criteria for names attribute attachment are as follows:

Rivers and roads	each portion of the line, where named in the data.
Place names	a chosen seed point in the urban area.
Other names	free standing seed points.

Not all stored data is named.

It is possible, with appropriate software, for users to add other names or values of their own choice as attributes of features.

Over codes

The *over* code allows you to give priority to features that go over other features. This code can apply to roads, canals and railways. In NTF this information is explicitly transferred in the node record, and relative levels of the links on the ground are assigned 1 for a level feature or 2 for a feature that crosses over the level feature. However, in Strategi the node record identifies all links as at level 1, and the *over* information is contained within the feature code for that feature.



Strategi application overview

Typical user scenarios

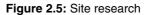
Strategi is a national database of Great Britain, and can form the geographical information base for use with a GIS. Here are two examples:

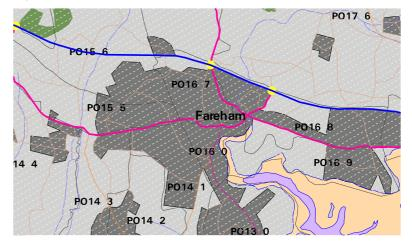
Example 1: Site research for a large-scale multiple retail outlet

Increasingly, retail businesses are looking for competitive advantage; therefore, investment in retail outlets requires careful, efficient, objective and quantified approaches to planning. Where are the ideal locations to site these? What is the local infrastructure like? What is the demographic profile of the local population?

Scenario: A retailer is looking for a site in Hampshire. The company's criteria for selection are as follows:

- the site must be within a 3 km buffer of a motorway junction;
- the site must be within a catchment area of a large urban settlement; and
- the nearest competitor should not be within 5 km – information derived from the retailer's own competitor database.





GEOPLAN[®] postcode data supplied courtesy of Geoplan. **Note:** Postcode data is **not** supplied with Strategi.

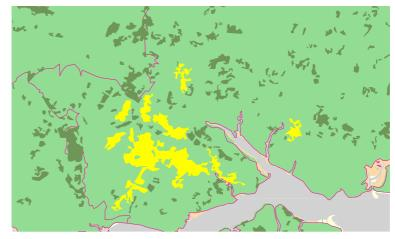
Additionally, the researcher needs to know which postcodes are contained within this settlement area to enable the company to link to their own demographic database.



Strategi user guide chapter 2 v6.0 3/2003 © crown copyright Page 30

Example 2: Environmental analysis

Scenario: Within the county of Hampshire an environmental authority needs to know which woodland parcels (land areas) of 500 hectares or more are contained wholly within the county, to assist them in their woodland management programme. Figure 2.6: Woodland parcels – light areas indicate woodlands of 500 hectares or more.





Chapter 3 Strategi content

Feature theme description

On the following pages, the feature codes are grouped into themes for easy reference, with explanatory notes where appropriate.

Strategi feature codes are numerically listed in detail in chapter 6 for NTF and chapter 8 for DXF.

Note: Names, where recorded as attributes, appear in all themes.



Feature codes are prefaced with G806 for DXF.

Communications

Feature description	Feature code
Motorways	
normal	5310
over other feature	5312
under construction	5300
under construction, over	5301
planned	5311
Motorway tunnel	5313
Motorway junction	
full access	5370
limited access	5371
under construction	5372



Feature description	Feature code
Primary routes	
Dual carriageway	5320
over other feature	5322
under construction	5302
under construction, over	5303
planned	5321
roundabout	5355
Single carriageway	5323
over other feature	5325
under construction	5304
under construction, over	5305
planned	5324
roundabout	5375
Narrow	5326
over other feature	5327
Tunnel	5373
A roads	
Dual carriageway	5330
over other feature	5332
under construction	5306
under construction, over	5307
planned	5331
roundabout	5356
Single carriageway	5333
over other feature	5335
under construction	5308
under construction, over	5309
planned	5334
roundabout	5376
Narrow	5336
over other feature	5337
tunnel	5358



Feature description	Feature code
B roads	
Dual carriageway	5340
over other feature	5342
roundabout	5357
Single carriageway	5343
over other feature	5345
roundabout	5377
Narrow	5346
over other feature	5347
Tunnel	5359
Minor roads – over 4 m wide	
Normal	5350
over other feature	5351
roundabout	5374
tunnel	5353
Minor roads – under 4 m wide	
Normal	5405
over other feature	5406
roundabout	5408
tunnel	5407
Dead end roads	5403
Dead end roads, over	5404
Other track or road	5384
Other track or road, over	5385
Additional road features	
Multilevel junction (primary A, B and minor roads)	5379
full access	5389
limited access	5378
under construction	
Roundabout – under construction (all roads)	5381
Gradient – 1 in 7 (14%) or steeper (primary A and B roads only)	5380
Road tunnel end symbol (all tunnels)	5314
Toll bar (all roads)	5382



Feature description	Feature code
Services (motorway, primary routes and A roads) full access	5360
limited access Services station (non-24 hour – primary and A roads only)	5361 5392
Railways	
Standard gauge over other feature	5510 5511
Narrow gauge	5512
over other feature	5513
Railway tunnel	5514
Railway tunnel end symbol	5515
Railway line under construction	5519
Railway station	5520
Rapid transit station	5521
Rapid transit line	5522
Rapid transit line, over	5523
Rapid transit tunnel	5524
Rapid transit line (U/C)	5525
Level crossing	
classified roads	5530
unclassified roads	5531
Airport	
with customs, no schedule flights	5839
without customs facilities	5840
with permanent customs facilities	5841
Heliport	5845
Ferries	
vehicular ferry route	5390
ferry route link	5393
National trails, long distance path and route	5825



All roads classified by the Department for Transport (DfT) are represented in the data, and identified as dual carriageway, single carriageway or narrow roads with passing places. Please note, however, that for clarity, a selection of classified roads have been omitted.

Vehicular ferries are included within the data and form part of the road network via links.

Roads are broken at junctions with other roads and at road classification changes.

Railway information includes all standard-gauge railways and their associated infrastructure such as stations and tunnels. However, again please note that for clarity a selection of railway stations have been omitted.

Narrow-gauge railways are included where space permits.

Water features

Feature description	Feature code
Coastline natural, man-made and offshore rocks above mean high water (MHW)	5110
Sea area seed (below MHW)	5115
Foreshore area sand, outer limit sand, inner limit sand seed other, outer limit other, inner limit other seed	5120 5494 5121 5122 5495 5123
River (primary) source middle lower	5211 5212 5213
River (secondary) source middle	5221 5222



Feature description	Feature code
Other river and drains	5230
Canal	
normal	5240
over other feature	5242
tunnel	5241
tunnel end symbol	5243
Inland water (lake, reservoir, loch, pond, shoreline and so on)	
outer limits	5250
inner limit	5490
area seed	5251
Lighthouse	
in use	5140
disused	5142
Lightship	5141

Rivers and canals are broken at intersections and do not pass through lakes and reservoirs.

All rivers are stored as single lines from the source to high water mark. A point is identified where a river enters an estuary. From the estuary point to the sea, the banks are coded as coastline, with the river name as an attribute of a geographical area seed point.

Lake and reservoir shorelines are broken where a river or canal enters or exits. A dam or barrage is not distinguished from the shore.

Coastal foreshore detail identifies differences between natural and man-made coastline. Foreshore detail is identified as sand or other, which makes sand areas easily identifiable.

Information on lighthouses and lightships is also included and is represented by a point feature.

Sea areas are identified with an unbounded sea seed point, its precise position is not important. Examples of sea seed points include those that denote the Bristol Channel and Falmouth Bay.



Settlements

Feature description	Feature code
Settlement attribute points	
city	5427
town	5413
village	5416
landmark feature (retail/industrial estates and so on)	5419
Urban area	
large, outer limit	5420
large, inner limit	5492
large, seed	5421
small, outer limit	5422
small, inner limit	5493
small, seed	5423

Settlements show outer limits and open spaces within urban area outer limits.

Primary and non-primary route destinations are held as an attribute of the settlement feature codes.



Boundaries

Feature description	Feature code
National boundary	5710
National primary attribute point	5715
County boundary	5720
County primary attribute point	5725
Unitary authority boundary	5740
Unitary authority primary attribute point	5744
District boundary	5730
District primary attribute point	5733
Associated area boundary (arbitrary boundary, for example, between islands)	5750
Administrative area detached attribute point	5734
National, forest park boundary	5820
National, forest park attribute point	5821

Effective date - 1 April 2000.

The data associated with administrative area seed points contains the name of the administrative area. This is the means by which separated areas of the same administrative area unit are linked together.

Seed points have associated boundary codes. In the case of national seed points there are coastline and boundary. In the case of county seed points there are coastline, national and county boundaries. In the case of district seed points there are coastline, national, county and unitary boundaries. Any number of separated areas of the same administrative area unit may carry the seed point code.

Offshore islands will carry administrative area seed points but not the national seed point. Small islands and rocks, coded as point features, do not have area seed points. There is no logical connection in the data between them and ceremonial units.



Land use

Feature description	Feature code
Wood, forest outer margin inner limit seed	5610 5491 5611
Marsh	5612
Island area attribute point	5621
Geographical area attribute point (parks, moors, woodland, headland, fens, commons, plains, large hills and summits, small hills and other physical features)	5620

Woodland margins and clearings are included in the land use category along with woodland area seeds.



Other features

Feature description	Feature code
Antiquities	
Roman road	5810
antiquity line detail (dyke, wall and so on)	5812
hill fort	5815
battlefield	5816
Landmark/antiquity dot (hotel, ruin, castle and so on)	5838
Telephone dot	5837
Television or radio mast	5835
Wind powered generator	5843
Windmill	5844
Tourist	
abbey, cathedral, priory (open to the public)	5860
aquarium (open to the public)	5875
camping and caravanning combined site	5805
camp site	5861
caravan site	5862
castle (open to the public)	5877
cave (open to the public)	5876
country park (open to the public)	5867
craft centre (open to the public)	5873
ferry box outline	5890
ferry boat	5887
ferry catamaran	5892
ferry hovercraft	5888
garden (open to the public)	5886
golf course	5863
historic house (open to the public)	5878
motor racing circuit	5879
museum (open to the public) nature or forest trail	5864 5869
Hature of forest train	2009



Feature description	Feature code
nature reserve	5880
other tourist attraction (open to the public)	5883
park and ride	5806
picnic site	5865
preserved railway	5871
racecourse	5885
ski slope	5884
telephone (motoring organisation)	5849
telephone (public)	5847
theme park (open to the public)	5851
tourist information centre (open all year)	5866
tourist information centre (seasonal)	5889
viewpoint (360°)	5882
viewpoint (limited)	5881
wildlife centre (open to the public)	5874
youth hostel	5868
zoo (open to the public)	5870
Height	
spot height dots	5901

Miscellaneous

Feature description	Feature code
100 km accentuated grid line	5397
10 km grid line	5398
Dual junction driver line	5109
Road distance marker – motorway	5108
Road distance marker – primary and A road	5107



Text

Note: Font styles apply only to	NTF; text for DXF is STANDARD
---------------------------------	-------------------------------

Feature description	Feature code	Font
Primary route destination		
city	5025	Helvetica [®] Narrow Bold
town	5041	Helvetica Narrow Bold
village	5049	Helvetica Narrow Bold
Non-primary route destination		
city	5026	Helvetica Narrow Bold
town	5006	Helvetica Narrow Bold
village	5040	Helvetica Narrow
Road numbers		
motorway	5031	Helvetica
primary route	5032	Helvetica
A road	5033	Helvetica
B road	5034	Helvetica Oblique
Dual junction divider line	5109	-
Motorway junction numbers		
full access	5042	Helvetica Narrow
limited access	5043	Helvetica Narrow
Toll	5038	Helvetica Bold
Road distance mileage		
motorway	5036	Helvetica Bold
primary and A road	5037	Helvetica Bold
Road distance marker		
motorway	5108	-
primary and A road	5107	-



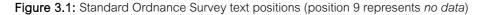
Feature description	Feature code	Font
Geographical area names (parks, moors, woodlands, commons, moors, plains)	5060	Helvetica Narrow Oblique
Large hills, ranges and summits	5061	Helvetica Bold Oblique
Named hills, islands and rocks	5062	Helvetica Narrow Oblique
Other text (airports without customs facilities, heliport, hotel, oil refinery and so on)	5016	Helvetica Narrow
Water features (river, lake, loch, reservoir, bay, sea, ocean and so on)	5020	Helvetica Narrow Oblique
Tourist feature	5044	Helvetica Light
Ferry annotation	5039	Helvetica
National trails, long distance path and route	5045	Helvetica Bold
National park, forest park	5046	Helvetica Bold
Spot height values	5090	Helvetica Light
Antiquities Roman (AD43–AD420) non-Roman	5081 5082	Helvetica Light Zapf Chancery Bold
County name	5721	Helvetica
Unitary authority name	5741	Helvetica
District name	5731	Helvetica

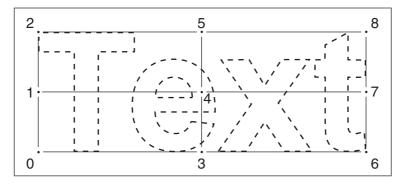
Includes all cartographically positioned names from the Road Map series (previously Travelmaster[®]). Names have been transferred in their stored map positions. In addition, an extra 3 000 names have been included that did not appear on the Travelmaster series.

The font and point size of the text is transferred, which enables the user to define the appearance of the text.

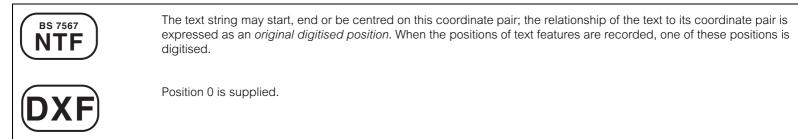
Ordnance Survey convention for the digitising of names is as follows: all names are digitised as point features, given as X and Y National Grid coordinates. The point has been digitised relative to the map feature it describes, and the actual point will represent one of the standard positions as illustrated in figure 3.1 on the next page.







Names are normally placed on the printed map parallel to the horizontal grid. However, names of linear features are orientated to appear parallel to them, for example, rivers.





Chapter 4 Quality statement

Source of Strategi

Strategi data has been digitised from Ordnance Survey's published mapping at 1:250 000 scale. Originally the data was derived from the Routemaster[™] series of mapping; Routemaster was subsequently superseded by Travelmaster and the Road Map series, Ordnance Survey's current 1:250 000 scale printed map series. There has also been some reference, where necessary, to Ordnance Survey's Landranger[®] (1:50 000 scale) map series.

Currency

Strategi updates are released annually. Each update is a replacement dataset for all Strategi data held. The updates represent Strategi features as at a date that falls, typically, during the preceding July, with major roads information advanced to the end of that year.

A replacement dataset for all Strategi data held under your contract will be supplied annually.



Accuracy and resolution

The resolution of the coordinate system is 1 m. However, it is not possible to calculate meaningful accuracy limits for this data, due to both the graphic nature and scale of the source 1:250 000 scale mapping.

Such mapping is subject to map generalisation – information is cartographically represented in areas where accurate positional representation would cause confusing clutter on the map. Features are selected and positioned according to a predefined specification criterion, adjusting or omitting detail where appropriate.

Nevertheless, the original data was digitised to an accuracy of 0.1 mm, at scale, of the line centre of the original document. The shape of any feature is not altered within this tolerance. When the original centreline is regenerated from the original data by joining coordinates with straight lines, no point on the line should deviate from the original centre by more than 0.2 mm.

All updates of the data are carried out by an experienced cartographer using intelligence documents maintained by Ordnance Survey. New data is input using best fit techniques and is subject to map generalisation as with the original data.

Completeness

Completeness is a measure of the correspondence between the real world and the specified data content.

During digitising all source data is checked against source documents to ensure conformance to specification.



Chapter 5 The National Grid

Strategi features are identified by a National Grid reference relative to the National Grid origin.

The National Grid divides Great Britain into squares 100 km by 100 km. Each of the squares has a unique two-letter reference, for example, HY in the diagram alongside .


To convert the absolute coordinates given in Strategi data to a 100 m grid reference, use the first number of the x and y coordinates to determine the reference letter (in the example below 03 and 10 equate to HY) and add this to the combined second, third and fourth coordinate numbers. For example:

absolute x coordinate: 03234444

and

absolute y coordinate: 10678888

equate to HY234678.





Chapter 6 NTF explained

Note: For convenience, BS 7567 (NTF v2.0 Level 3) is referred to as NTF.

An overview of Strategi in NTF

Strategi data is supplied in the British Standard national format common to most of Ordnance Survey's digital map data products, namely NTF, and is transferred in Level 3 as variable length records. An overview of the data structure of a Strategi data file is shown in diagrammatic form on pages 63 and 64. The convention used for the diagrams is in the industry standard adopted for Jackson Structured Programming (JSP).

The British Standard for NTF stipulates the following for Level 3:

'This level supports a variety of data models that may include network data, polygons, semantic relationships and complex features – for example, a school consisting of its buildings, boundaries, playing fields.'

This level is designed for:

- Transferring basic geometry and simple features through the use of geometry and feature records.
- Relating basic geometrical and topological elements to one or more features through the use of chain, polygon and complex line records.
- Combining features to form complex features through the use of collection and complex polygon records.
- Using text records both to relate text strings to features and cartographic output.
- Referencing and positioning external features, for example, raster data.

The record structure at this level may also be defined to be compatible with data in Levels 1 and 2.

Chapters 6 and 7 should be read in conjunction with chapters 1, 2 and 3, which describe the structure and content of Strategi.



The governing body for the industry standard NTF is the British Standards Institution (BSI).

Their address is:

389 Chiswick High Road LONDON W4 4AL

Phone: 020 8996 9000 Fax: 020 8996 7400

Any queries relating to the Strategi product should be referred to our Sales Information Helpdesk at the address shown at the beginning of this user guide.

The following pages give a detailed breakdown of the data structure of Strategi in NTF. This is a two-stage procedure that consists of:

- detailed listings of feature codes, descriptions and attributes; and
- descriptions of the data record structure.



Attribute codes for Strategi

Attributes which are used in the supply of Strategi are:

Abbreviation	Description	Explanation and examples
СМ	County name	Administrative area county name, for example, KENT COUNTY.
DE	Date	The date of the last amendment, for example, 20001128.
DN	District name	Administrative area district name, for example, THANET DISTRICT.
FE	Ferry access	Shows method of vehicular access to ferry, for example, roll-on roll-off.
FF	Ferry from	Shows ferry departure location.
FI	Ferry time	Shows normal crossing time.
FM	Feature name	Feature name, for example, Southampton, River Test.
FP	Ferry type	Shows type of ferry, for example, boat or catamaran.
FR	Ferry restrictions	For example, all year or seasonal.
FT	Ferry to	Shows ferry destination.
GS	GIS	Intelligence unique identifier, for example, 33596.
HI	Height – imperial	Shows height as an imperial measurement.
HM	Height – metric	Shows height as a metric measurement.
LO	Location	Identifies location, for example, on motorway, primary/non-primary route.
NU	Numbered feature	Numbered feature, for example, M27 or junction number.
OR	Orientation	Used to describe the orientation of a point feature from grid east, anticlockwise. If absent
		the feature is not deemed to have an orientation.
OW	Owner	Property owner, for example, ENGLISH HERITAGE.
RB	Point (bounded)	Point bounded by line features, for example, a lake.
RJ	Restriction north	Restricted junction – northbound.
RL	Restriction south	Restricted junction – southbound.
RM	Restriction east	Restricted junction – eastbound.
RQ	Restriction west	Restricted junction – westbound.
RU	Point (unbounded)	Point not bounded by line features, for example, SOUTH DOWNS.
RW	Restriction clockwise	Restricted junction – clockwise.
RZ	Restriction anticlockwise	Restricted junction – anticlockwise.
TX	Text	Graphic text associated with a name.
UE	Usage	Indicates status, for example, under construction, open 24 hours and so on.
UN	Unitary name	Administrative area unitary authority name, for example, FIFE.



Attribute values for Strategi

Feature	Code	Attribute	Value	Value description
Park and Ride	5806	UE	1	Operates all year with a minimum open time Monday-Saturday
Park and Ride	5806	UE	2	Seasonal or Saturday only.
Service station (24 hour)	5360, 5361	UE	3	Open 24 hours, under construction.
Service station (24 hour)	5360, 5361	UE	4	Open 24 hours, operational.
Service station (non-24 hour)	5392	UE	5	Not open 24 hours, under construction (from 2002)
Service station (non-24 hour)	5392	UE	6	Not open 24 hours, operational (from 2002).
Service station (24 hour)	5360, 5361	LO	1	Motorway.
Service station (24 hour)	5360, 5361	LO	2	Primary route.
Service station (24 hour)	5360, 5361	LO	3	A-class road.
Service station (non-24 hour)	5392	LO	2	Primary route.
Service station (non-24 hour)	5392	LO	3	A-class road.
Settlement attribute points	5413, 5416, 5427	LO	4	Primary route destination.
Settlement attribute points	5413, 5416, 5427	LO	5	Non-primary route destination.
Airport/Heliport	5839, 5840, 5841, 5845	UE	7	GB only.
Airport/Heliport	5839, 5840, 5841, 5845	UE	8	European.
Airport/Heliport	5839, 5840, 5841, 5845	UE	9	Worldwide.



NTF feature codes for Strategi

Feature code	Feature name	NTF abbreviated feature name	Graphic type	NTF attribute	Value
5006	Non-primary route destination town graphic text	NPR Destination Town Graphic Text	Text	DE, TX	-
5016	Other graphic text	Other Graphic Text	Text	DE, TX	-
5020	Water feature graphic text	Water Feature Graphic Text	Text	DE, TX	-
5025	Primary route destination city graphic text	PRD City Graphic Text	Text	DE, TX	-
5026	NonTextprimary route destination city graphic text	NPR Destination City Graphic Text	Text	DE, TX	-
5031	Motorway number graphic text	Motorway Number Graphic Text	Text	DE, TX	-
5032	Primary route number graphic text	Primary Route Number Graphic Text	Text	DE, TX	-
5033	A road number graphic text	A Road Number Graphic Text	Text	DE, TX	-
5034	B road number graphic text	B Road Number Graphic Text	Text	DE, TX	-
5036	Road distance mileage (motorway) graphic text	Road Distance Mileage (Motorway) Graphic Text	Text	DE, TX	-
5037	Road distance (primary and A) graphic text	Road Distance (Primary & A) Graphic Text	Text	DE, TX	-
5038	Toll graphic text	Toll Graphic Text	Text	DE, TX	-
5039	Ferry annotation graphic text	Ferry Annotation Graphic Text	Text	DE, TX	-
5040	NonTextprimary route village graphic text	NPR Village Graphic Text	Text	DE, TX	-
5041	Primary route destination town graphic text	PRD Town Graphic Text	Text	DE, TX	-
5042	Motorway junction number (full access) graphic text	Motorway Junc No (Full Access) Graphic Text	Text	DE, TX	-
5043	Motorway junction number (limited access) graphic text	Motorway Junc No (Ltd Access) Graphic Text	Text	DE, TX	-
5044	Tourist feature graphic text	Tourist Feature Graphic Text	Text	DE, TX	
5045	National trail, long distance path and route graphic text	Long Distance Footpath Graphic Text	Text	DE,TX	-
5046	National park/forest park graphic text	National Park/Forest Park Graphic Text	Text	DE, TX	-
5049	Primary route destination village graphic text	PRD Village Graphic Text	Text	DE, TX	-
5060	Geographic area graphic text	Geographic Area Graphic Text	Text	DE, TX	-
5061	Large hills, ranges and summits graphic text	Large Hills and Ranges Graphic Text	Text	DE, TX	-



Feature code	Feature name	NTF abbreviated feature name	Graphic type	NTF attribute	Value
5062	Named hills, islands and rocks graphic text	Hills, Islands and Rocks Graphic Text	Text	DE, TX	-
5081	Roman antiquity graphic text (AD43–AD420)	Roman Antiquity Graphic Text	Text	DE, TX	-
5082	Non-Roman antiquities graphic text	Non-Roman Antiquities Graphic Text	Text	DE, TX	-
5090	Spot height values	Spot Height Values Metric/Imperial	Text	DE, TX	-
5107	Road distance marker (primary and A)	Road Distance Marker (Primary & A)	Point	DE, OR	-
5108	Road distance marker (motorway)	Road Distance Marker (Motorway)	Point	DE, OR	-
5109	Dual junction graphic text divider line	Dual Junction Graphic Text Divider Line	Point	DE, OR	-
5110	Coastline	Coastline (Natural)	Line	DE	-
5115	Sea seed below mean high water	Sea Seed Below Mean High Water	Point	DE, RU	-
5120	Foreshore (sand, outer limit)	Foreshore (Sand, outer limit)	Line	DE	-
5121	Foreshore (sand) seed	Foreshore (Sand) Seed	Point	DE, RB	-
5122	Foreshore (other) and offshore rocks	Foreshore (Other, outer limit)	Line	DE	
	exposed at mean low water, outer limit)				-
5123	Foreshore (other) and offshore rocks	Foreshore (Other) Seed	Point	DE, RB	
	exposed at mean low water seed				-
5140	Lighthouse (in use)	Lighthouse (in use)	Point	GS, FM, DE	-
5141	Lightship	Lightship	Point	GS, FM, DE	-
5142	Lighthouse (disused)	Lighthouse (disused)	Point	GS, FM, DE	-
5200	Unspecified node	. . ,			
5211	River (primary), source	River (Primary), Source	Line	FM, DE	-
5212	River (primary), middle	River (Primary), Middle	Line	FM, DE	-
5213	River (primary), lower	River (Primary), Lower	Line	FM, DE	-
5221	River (secondary), source	River (Secondary), Source	Line	FM, DE	-
5222	River (secondary), middle	River (Secondary), Middle	Line	FM, DE	-
5230	River (other and drains)	River (Other and Drains)	Line	DE	-
5240	Canal	Canal	Line	FM, DE	-
5241	Canal tunnel	Canal Tunnel	Line	FM, DE	-
5242	Canal (over)	Canal (Over)	Line	FM, DE	-
5243	Canal tunnel (end symbol)	Canal Tunnel (end symbol)	Point	DE, OR	-
5250	Inland water (outer limit)	Inland Water (outer limit)	Line	DE	-
5251	Inland water seed	Inland Water Seed	Point	DE, RB	-
5300	Motorway (under construction)	Motorway (U/C)	Line	DE, NU	-
5301	Motorway (under construction, over)	Motorway (U/C, over)	Line	DE, NU	-
		,			



Feature code	Feature name	NTF abbreviated feature name	Graphic type	NTF attribute	Value
5302	Primary route, dual carriageway (under construction)	Primary Route, DC (U/C)	Line	DE, NU	-
5303	Primary route, dual carriageway (under construction, over)	Primary Route, DC (U/C, over)	Line	DE, NU	-
5304	Primary route, single carriageway (under construction)	Primary Route, SC (U/C)	Line	DE, NU	-
5305	Primary route, single carriageway (under construction, over)	Primary Route, SC (U/C, over)	Line	DE, NU	-
5306	A road, dual carriageway (under construction)	A Road, DC (U/C)	Line	DE, NU	-
5307	A road, dual carriageway (under construction, over)	A Road, DC (U/C, over)	Line	DE, NU	-
5308	A road, single carriageway (under construction)	A Road, SC (U/C)	Line	DE, NU	-
5309	A road, single carriageway (under construction, over)	A Road, SC (U/C, over)	Line	DE, NU	-
5310	Motorway	Motorway	Line	DE, NU	-
5311	Motorway, planned	Motorway, Planned	Line	DE, NU	-
5312	Motorway (over)	Motorway (over)	Line	DE, NU	-
5313	Motorway tunnel	Motorway Tunnel	Line	DE, NU	-
5314	Road tunnel (end symbol)	Road Tunnel (end symbol)	Point	DE, OR	-
5320	Primary route, dual carriageway	Primary Route, D/C	Line	DE, NU	-
5321	Primary route, dual carriageway planned	Primary Route, D/C Planned	Line	DE, NU	-
5322	Primary route, dual carriageway (over)	Primary Route, D/C (over)	Line	DE, NU	-
5323	Primary route, single carriageway	Primary Route, S/C	Line	DE, NU	-
5324	Primary route, single carriageway planned	Primary Route, S/C Planned	Line	DE, NU	-
5325	Primary route, single carriageway (over)	Primary Route, S/C (over)	Line	DE, NU	-
5326	Primary route, narrow	Primary Route, Narrow	Line	DE, NU	-
5327	Primary route, narrow (over)	Primary Route, Narrow (over)	Line	DE, NU	-
5330	A road, dual carriageway	A Road, D/C	Line	DE, NU	-
5331	A road, dual carriageway planned	A Road, D/C Planned	Line	DE, NU	-
5332	A road, dual carriageway (over)	A Road, D/C (over)	Line	DE, NU	-
5333	A road, single carriageway	A Road, S/C	Line	DE, NU	-



Feature code	Feature name	NTF abbreviated feature name	Graphic type	NTF attribute	Value
5334	A road, single carriageway planned	A Road, S/C Planned	Line	DE, NU	-
5335	A road, single carriageway (over)	A Road, S/C (over)	Line	DE, NU	-
5336	A road, narrow	A Road, Narrow	Line	DE, NU	-
5337	A road, narrow (over)	A Road, Narrow (over)	Line	DE, NU	-
5340	B road, dual carriageway	B Road, D/C	Line	DE, NU	-
5342	B road, dual carriageway (over)	B Road, D/C (over)	Line	DE, NU	-
5343	B road, single carriageway	B Road, S/C	Line	DE, NU	-
5345	B road, single carriageway (over)	B Road, S/C (over)	Line	DE, NU	-
5346	B road, narrow	B Road, Narrow	Line	DE, NU	-
5347	B road, narrow (over)	B Road, Narrow (over)	Line	DE, NU	-
5350	Minor road over 4 m wide	Minor Road over 4 m Wide	Line	DE	-
5351	Minor road over 4 m wide (over)	Minor Road over 4 m Wide (over)	Line	DE	-
5353	Minor road over 4 metres wide tunnel	Minor Road over 4 metres wide Tunnel	Line	FM, DE	-
5355	Roundabout (primary route, dual carriageway)	Roundabout (Primary Route, D/C)	Point	DE	-
5356	Roundabout (A road, dual carriageway)	Roundabout (A Road, D/C)	Point	DE	-
5357	Roundabout (B road, dual carriageway)	Roundabout (B Road, D/C)	Point	DE	-
5358	A road tunnel	A Road Tunnel	Line	DE, NU	-
5359	B road tunnel	B Road Tunnel	Line	DE, NU	-
5360	Service station (full access – 24 hour)	Service Station (Full Access – 24 hour)	Point	GS	-
				NU	-
				UE	3, 4
				LO	1, 2, 3
				DE	-



-_

OR



Feature code	Feature name	NTF abbreviated feature name	Graphic type	NTF attribute	Value
5361	Service station (limited access)	Service Station (Limited Access – 24 hour)	Point	GS NU UE LO RJ RM RL RQ RW RZ DE OR	- 3, 4 1, 2, 3 - - - - - - -
5370 5371	Motorway junction (full access) Motorway junction (limited access)	Motorway Junction (Full Access) Motorway Junction (Limited Access)	Point Point	GS, DE, NU GS, RJ, RM, RL, RQ, RW, RZ, DE NU	-
5372	Motorway junction (under construction)	Motorway Junction (U/C)	Point	GS, DE, NU	-
5373	Primary route tunnel	Primary Route Tunnel	Line	DE, NU	-
5374	Roundabout (minor road over 4 metres wide)	Roundabout (Minor Road over 4 m Wide)	Point	DE	-
5375	Roundabout (primary route, single carriageway)	Roundabout (Primary Route, S/C)	Point	DE	-
5376	Roundabout (A road, single carriageway)	Roundabout (A Road, S/C)	Point	DE	-
5377	Roundabout (B road, single carriageway)	Roundabout (B Road, S/C)	Point	DE	-
5378	Multilevel junction (under construction)	Multi-Level Junction (U/C)	Point	GS, DE	-
5379	Multilevel junction (full access)	Multi-Level Junction (Full Access)	Point	GS, NU, DE	-
5380	Gradient 1 in 7 (14%) or steeper on primary, A and B roads	Gradient 1 In 7 Or Steeper	Point	GS, DE, OR	-
5381	Roundabout (under construction)	Roundabout (U/C)	Point	DE	-
5382	Toll bar	Toll Bar	Point	DE, OR	-
5384	Other track or road	Other Track or Road	Line	DE	-
5385	Other track or road (over)	Other Track or Road (over)	Line	DE	-



Feature code	Feature name	NTF abbreviated feature name	Graphic type	NTF attribute	Value
5389	Multilevel junction (limited access)	Multi-Level junction (Limited Access)	Point	GS, NU, RJ, RM RL, RQ, RW, RZ, DE	
5390	Vehicular ferry route	Vehicular Ferry Route	Line	GS, FE, FR, FP, FF, FT, FI, DE	-
5392	Service Station (non 24 hour)	Service Station (non 24 hour)	Point	GS, NU, UE, LO, DE, OR	5, 6, 2, 3
5393	Ferry route link	Ferry Route Link	Line	GS, FE, FR, FP, FF, FT, FI, DE	-
5397	100 km accentuated grid line	100 Km Accentuated Grid Line	Line		-
5398	10 km grid line	10 Km Grid Line	Line		-
5403	Dead end road	Dead End Road gen under 4 m wide	Line	DE	-
5404	Dead end road (over)	Dead End Road gen under 4 m wide (over)	Line	DE	-
5405	Minor road under 4 m wide	Minor Road under 4 m wide	Line	DE	-
5406	Minor road under 4 m wide (over)	Minor Road under 4 m wide (over)	Line	DE	-
5407	Minor road under 4 m wide tunnel	Minor Road under 4 m wide Tunnel	Line	FM, DE	-
5408	Roundabout (minor road under 4 metres wide)	Roundabout (Minor Road under 4 m wide)	Point	DE	-
5413	Town attribute point	Town Attribute Point	Point	FM CM or UN DE, LO	- 4, 5 -
5416	Village attribute point	Village Attribute point	Point	FM, DE CM or UN	-
5419	Landmark attribute point	Landmark Attribute Point	Point	LO FM CM or UN DE	4, 5 -
5420	Large urban area (outer limit)	Large Urban Area (outer limit)	Line	DE	-
5421	Large urban area seed	Large Urban Area Seed	Point	DE, RB	-
5422	Small urban area (outer limit)	Small Urban Area (outer limit)	Line	DE	-
5423	Small urban area seed	Small Urban Area Seed	Point	DE, RB	-
5.20				,	



Feature code	Feature name	NTF abbreviated feature name	Graphic type	NTF attribute	Value
5427	City attribute point	City Attribute Point	Point	FM, DE CM or UN	-
				LO	4, 5
5490	Inland water (inner limit)	Inland Water (inner limit)	Line	DE	-
5491	Wood/forest (inner limit)	Wood/Forest (inner limit)	Line	DE	-
5492	Large urban area (inner limit)	Large Urban Area (inner limit)	Line	DE	-
5493	Small urban area (inner limit)	Small Urban Area (inner limit)	Line	DE	-
5494	Foreshore (sand, inner limit)	Foreshore (Sand, inner limit)	Line	DE	-
5495	Foreshore (other) and offshore rocks exposed at mean low water, inner limit	Foreshore (Other inner limit)	Line	DE	-
5510	Railway, standard gauge	Railway, Standard Gauge	Line	DE	-
5511	Railway, standard gauge (over)	Railway, Standard Gauge (over)	Line	DE	-
5512	Railway, narrow gauge	Railway, Narrow Gauge	Line	DE	-
5513	Railway, narrow gauge (over)	Railway, Narrow Gauge (over)	Line	DE	-
5514	Railway tunnel	Railway Tunnel	Line	DE	-
5515	Railway tunnel (end symbol)	Railway Tunnel (end symbol)	Point	DE, OR	-
5519	Railway, standard gauge (under construction)	Railway, Standard Gauge (U/C)	Line	DE	-
5520	Railway station	Railway Station	Line	GS, FM, DE	-
5521	Rapid transit station	Rapid Transit Station	Line	GS, FM, DE	-
5522	Rapid transit line	Rapid Transit Line	Line	DE	-
5523	Rapid transit line (over)	Rapid Transit Line (over)	Line	DE	-
5524	Rapid transit tunnel	Rapid Transit Tunnel	Line	DE	-
5525	Rapid transit line (U/C)	Rapid Transit Line (U/C)	Line	DE	-
5530	Level crossing on classified road	Level Crossing on Classified Road	Point	GS, DE, OR	-
5531	Level crossing on unclassified road	Level Crossing on Unclassified Road	Point	GS, DE, OR	-
5610	Wood/forest (outer limit)	Wood/Forest (outer limit)	Line	DE	-
5611	Wood/forest seed	Wood/Forest Seed	Point	DE, RB	-
5612	Marsh	Marsh	Point	DE	-
5620	Geographic area attribute point	Geographic Area Attribute Point	Point	FM, DE, RU	-
5621	Island area attribute point	Island Area Attribute Point	Point	FM, DE, RB	-
5710	National boundary	National Boundary	Line	DE	-
5715	National primary attribute point	National Primary Attribute Point	Point	FM, DE, RU	-



Feature code	Feature name	NTF abbreviated feature name	Graphic type	NTF attribute	Value
5720	County boundary	County Boundary	Line	DE	-
5721	County name graphic text	County Name Graphic Text	Text	DE, TX	-
5725	County primary attribute point	County Primary Attribute Point	Point	CM, DE, RU	-
5730	District boundary	District Boundary	Line	DE	-
5731	District name graphic text	District Name Graphic Text	Text	DE, TX	-
5733	District primary attribute point	District Primary Attribute Point	Point	DN, CM, DE, RU	-
5734	Administrative detached attribute point	Administrative Detached Attribute Point	Point	DN CM or UN, DE, RB	-
5740	Unitary authority boundary	Unitary Boundary	Line	DE	-
5741	Unitary authority name graphic text	Unitary Name Graphic Text	Text	DE, TX	-
5744	Unitary authority primary attribute point	Unitary Primary Attribute Point	Point	UN, DE, RU	-
5750	Associated area boundary	Associated Area Boundary	Line	DE	-
5805	Camping and caravanning combined site	Camping and Caravanning Combined Site	Point	GS, DE	-
5806	Park and ride	Park and Ride	Point	GS	-
				UE	1, 2
				DE	-
5810	Roman road	Roman Road	Line	FM, DE	-
5812	Antiquity line detail (dyke, wall and so on)	Antiquity Line Detail (dyke, wall and so on)	Line	FM, DE	-
5815	Hill fort	Hill Fort	Point	GS, FM, DE	-
5816	Battlefield	Battlefield	Point	GS, FM, DE	-
5820	National park/forest park	National Park/Forest Park	Line	DE	-
5821	National park/forest park attribute point	National Park/Forest Park Attrib Point	Point	FM, DE, RB	-
5825	National trail, long distance path and route	Long Distance Footpath	Line	FM, DE	-
5835	Television, radio mast or tower	Television, Radio Mast or Tower	Point	GS, DE	-
5837	Telephone dot	Telephone Dot	Point	DE	-
5838	Landmark/antiquity dot	Landmark/Antiquity dot	Point	GS, FM, DE	-
5839	Airport with customs but no schedule flights	Airport Non Sch with Perm cust facilities	Point	GS, FM, CM or UN,	
				UE, DE	7,8,9



Feature code	Feature name	NTF abbreviated feature name	Graphic type	NTF attribute	Value
5840	Airport without customs facilities	Airport without customs facilities	Point	GS, FM, CM or UN, UE,	7,8,9
				DE, DE	7,0,9
5841	Airport with permanent customs facilities	Airport with Perm customs facilities	Point	GS, FM, CM or	
	where no prior notification is necessary			UN,	700
				UE, DE	7,8,9
5843	Wind powered generator	Wind Powered Generator	Point	GS, DE	-
5844	Windmill	Windmill	Point	GS, DE	-
5845	Heliport	Heliport	Point	GS, FM, UE, DE	-
5847	Public telephone	Public Telephone	Point	DE	-
5849	Motoring organisation telephone	Motoring Organisation Telephone	Point	DE	-
5851	Theme park (open to the public)	Theme Park (open to the public)	Point	GS, FM, DE	-
5860	Abbey, cathedral, priory (open to the public)	Abbey, Cath, Priory (open to the public)	Point	GS, FM, OW DE	-
5861	Camp site	Camp Site	Point	GS, DE	-
5862	Caravan site	Caravan Site	Point	GS, DE	-
5863	Golf course	Golf Course	Point	GS, DE	-
5864	Museum (open to the public)	Museum (open to the public)	Point	GS, FM, OW, DE	-
5865	Picnic site	Picnic Site	Point	GS, DE	-
5866	Tourist information centre (open all year)	Tourist Info Centre (open all year)	Point	GS, DE	-
5867	Country park (open to the public)	Country Park (open to the public)	Point	GS, FM, DE	-
5868	Youth hostel	Youth Hostel	Point	GS, DE	-
5869	Nature or forest trail	Nature Or Forest Trail	Point	GS, DE	-
5870	Zoo (open to the public)	Zoo (open to the public)	Point	GS, FM, DE	-
5871	Preserved railway	Preserved Railway	Point	GS, FM, DE	-
5873	Craft centre (open to the public)	Craft Centre (open to the public)	Point	GS, FM, DE	-
5874 5875	Wildlife centre (open to the public)	Wildlife Centre (open to the public)	Point Point	GS, FM, DE GS, FM, DE	-
	Aquarium (open to the public)	Aquarium (open to the public)			-
5876 5877	Cave (open to the public) Castle (open to the public)	Cave (open to the public) Castle (open to the public)	Point Point	GS, DE GS, FM, OW, DE	-
5878	Historic house (open to the public)	Historic House (open to the public)	Point	GS, FM, OW, DE GS, FM, OW, DE	-
5879	Motor racing circuit	Motor Racing Circuit	Point	GS, FM, DE GS, FM, DE	-



Feature code	Feature name	NTF abbreviated feature name	Graphic type	NTF attribute	Value
5880	Nature reserve	Nature Reserve	Point	GS, FM, OW, DE	-
5881	Viewpoint (limited)	Viewpoint (Limited)	Point	GS, DE, OR	-
5882	Viewpoint (360°)	Viewpoint (360°)	Point	GS, DE	-
5883	Other tourist attraction (open to the public)	Other Tourist Attract (open to the public)	Point	GS, FM, OW, DE	-
5884	Ski slope	Ski Slope	Point	GS, DE	-
5885	Racecourse	Racecourse	Point	GS, FM, DE	-
5886	Garden (open to the public)	Garden (open to the public)	Point	GS, FM, OW, DE	-
5887	Ferry boat	Ferry Boat	Point	DE	-
5888	Ferry hovercraft	Ferry Hovercraft	Point	DE	-
5889	Tourist information centre (seasonal)	Tourist Info Centre (seasonal)	Point	GS, DE	-
5890	Ferry box outline	Ferry Box Outline	Line	DE	-
5892	Ferry catamaran	Ferry Catamaran	Point	DE	-
5901	Spot height dots	Spot Height Dots	Point	HI, HM, DE, GS	

Conventions used in this user guide

Certain conventions are adopted as an aid to interpretation. In some cases the convention is dropped where the context is self-evident.

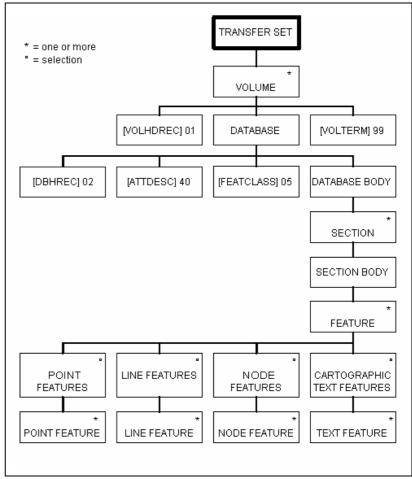
- [] Square brackets are placed around record names, for example, [VOLHDREC].
- {} A pair of braces denote field names, for example, {REC_DESC} is the Record Descriptor Field.
- [] 90 A two-digit number following square brackets denotes the Record Descriptor, which uniquely identifies the record name between the brackets.
- <S> This is the space character (ASCII code 32).
- <3S> This denotes three successive space characters.
- % The percentage character (ASCII code 37).



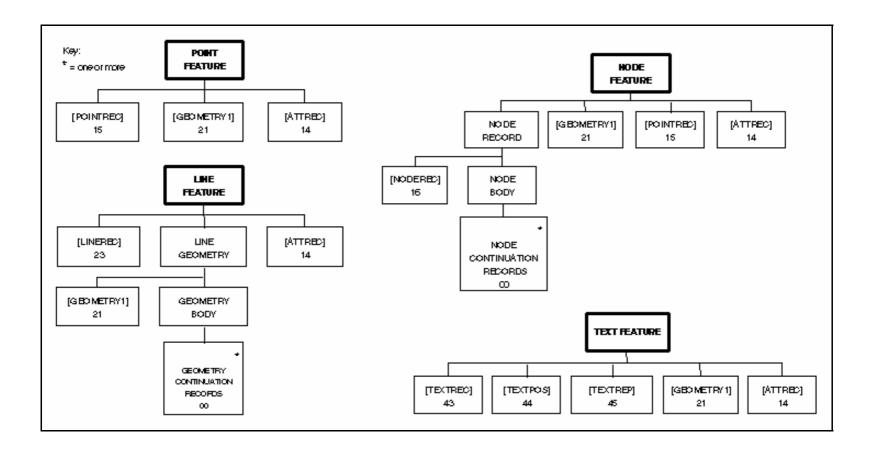
Jackson structure

Data supplied in this format has variable length records. An overview of the data format of a Strategi file in NTF is shown in the adjacent two diagrams. The convention used for diagramming data files is the industry standard adopted for Jackson Structured Programming (JSP).

The diagrams are examples of Strategi files and no fixed record sequence or relationship is implied.









Version management

The product version number and the release number are specified in the Database Header Record [DBHREC], as supplied in NTF.

Product version

Each version of Strategi is defined by a unique **product version number** and relates to the specification of the data being supplied. The product version number takes the form **xx.yy**, where xx is the major product number and yy is the minor change number. Thus version 02.04 would indicate that this is the major product version 02, and that this is the fourth minor amendment to the product specification.

This user guide reflects the product specification current at the date of this user guide, that is, Strategi_02.00. The effective date of this product specification is 1 September 2000 and is indicated by the {FCDATE} field of the Database Header Record [DBHREC].

Product release

The release number takes the form xx.yy, where xx is the sequential release within a year and yy is the year of the release. Thus release 01.01 would indicate that this is the first data release in 2001 and is indicated by the {DBNAME} field of the Database Header Record [DBHREC].

Product releases do not necessarily include a change of product version (specification).

NTF version

The current version is NTF v2.0 Level 3 and will be supplied until further notice. The NTF version is indicated by the {NTFVER} field of the Volume Header Record [VOLHDREC]. The effective date of the definition of NTF v2.0 in Strategi is 15 May 1992 and is indicated by the {DDATE} field of the Database Header Record [DBHREC].



Information relevant to NTF

Coordinates

Coordinate values and the number of coordinate pairs in a feature are transferred in the Two-dimensional Geometry Record [GEOMETRY1].

All coordinates within the data are expressed as strings of seven numeric characters. Leading zeros are present to complete the seven characters.

All coordinates are full National Grid coordinates, measured from the absolute origin (0,0).

Bearings

Bearings are transferred in the {ORIENT} field of the Node Record [NODEREC].

Bearings are National Grid bearings, in degrees, measured clockwise from grid north.

The start of line bearing, indicated by a value of 1 in the {DIR} field of the Node Record [NODEREC], is the bearing of the first segment of the line. The direction is from the start of the line to the next pair of coordinates or, if there are only two coordinate pairs, from the start to the end of the line.

The end of line bearing, indicated by a 2 in the {DIR} field, is the bearing of the last segment of the line. The direction is from the end of the feature to the last-minus-one pair of coordinates.

Attribute codes

Attribute codes provide supplementary information on a feature, providing such qualifying information as feature code, feature name, orientation and so on.

In NTF the structure of user-defined attributes is described in the Attribute Description Record [ATTDESC].

The actual attribute detail of a record is written in the Attribute Record [ATTREC].



Transfer set structure

The beginning of each transfer set is structured with the following introductory, or leading, records:

Database Header Record [DBHREC]: this gives details of:

- The database name.
- NTF release date.
- Feature classification table name.
- Release date that applies to the whole of the transfer set.

Attribute Description Record [ATTDESC]: this lists and gives a description of the attributes that can be applied to features within the transfer set.

Feature Classification Record [FEATCLASS]: this lists and gives descriptions of all possible feature codes for the transfer set.

These introductory records are followed by the data requested by you, which are contained in the section.

The section consists of two parts:

- Section Header Record [SECHREC]: this gives the National Grid coordinates of the section and on unformatted media informs you that a new section is starting; and
- Section body: this comprises all the features within the section.



General

The following are the record definitions for the transfer of Strategi data in NTF:

- Volume Header Record [VOLHDREC]
- Database Header Record [DBHREC]
- Feature Classification Record [FEATCLASS]
- Attribute Description Record [ATTDESC]
- Section Header Record [SECHREC]
- Section body (see Point and line features overleaf):
 - Name detail
 - Node detail
- Volume Terminator Record [VOLTERM]



Section body

This comprises all the features within the tile that correspond to the feature types selected by you.

Point and line features

Point feature

Each point feature is depicted by the use of the following records:

	Description in NTF
POINT RECORD	[POINTREC]
GEOMETRY RECORD	[GEOMETRY1]
ATTRIBUTE RECORD	[ATTREC]

Line feature

Each line feature is depicted by the use of the following records:

	Description in NTF
LINE RECORD	[LINEREC]
GEOMETRY RECORD	[GEOMETRY1]
GEOMETRY	
CONTINUATION	
RECORDS	
ATTRIBUTE RECORDS	[ATTREC]

Geometry records

Geometry records contain the coordinate position(s) in metres of the feature. Point features contain one coordinate pair; line features contain two or more coordinate pairs. Geometry continuation records are used where required. {X_COORDS}, {Y_COORDS} and {QPLAN} are treated as separate fields.



Name detail

Each cartographically positioned name is depicted by the use of the following records:

	Description in NTF
TEXT RECORD	[TEXTREC]
TEXT POSITION RECORD	[TEXTPOS]
TEXT REPRESENTATION RECORD	[TEXTREP]
GEOMETRY RECORD	[GEOMETRY1]
ATTRIBUTE RECORD	[ATTREC]

Records

Text details are only given when a name has been cartographically positioned. The Attribute Record [ATTREC] contains the definitive name and is pointed to by the Text Record [TEXTREC].

The Text Record points to the Attribute Record [ATTREC] and also points to the Text Position Record [TEXTPOS].

The Text Position Record refers back to the Text Record and points to the Geometry Record, containing the coordinates of the digitised position. The Text Position Record also points to the Text Representation Record [TEXTREP], which contains the standard digitising position and orientation of the text.

All other names are held as attributes only.



Node detail

Node feature

Each node feature is depicted by the use of the following records:

-		Description in NTF
	NODE RECORD	[NODEREC]
i	NODE	
ł	CONTINUATION	
-	RECORD	
[GEOMETRY RECORD	[GEOMETRY1]
	POINT RECORD	[POINTREC]
	ATTRIBUTE RECORD	[ATTREC]

Records

Node record transfers details of the bearings and number of lines that meet at a point or node.

The Node Record contains references to each Line Record that meets at that node and to the Geometry Record. The Geometry Record is referenced by the Point Records containing the feature attributes of the node.

Where lines do not meet at a previously specified point feature, a special point feature, with an attribute FC of 5200 – *unspecified node*, is created.

The Node Record can contain details of up to five line features that meet at a node. Further lines meeting at that node are written to the Node Continuation Record.

It is important to note that, although the Node Record contains references to its appropriate point and line features, the point and line features do not contain references to the node.



Data supply structure

Record size

NTF data is written to the output device in variable length records, with a maximum record length of 80 characters, which includes {CONT_MARK} and {EOR}.

Record terminator {EOR}

The end of record terminator is the per cent (%) (ASCII 37) character.

Formatted media (transfer set less than media capacity)

01	VOLUME HEADER RECORD	01
02	DATABASE HEADER RECORD	
40	ATTRIBUTE DESCRIPTION RECORD	
05	FEATURE CLASSIFICATION RECORD	
07	SECTION HEADER RECORD	
	Tile 1 data	
99	VOLUME TERMINATION RECORD	
01	VOLUME HEADER RECORD	01
02	DATABASE HEADER RECORD	
40	ATTRIBUTE DESCRIPTION RECORD	
05	FEATURE CLASSIFICATION RECORD	
07	SECTION HEADER RECORD	
	Tile 2 data	
99	VOLUME TERMINATION RECORD	
	and so on	
	Tile n data	
99	VOLUME TERMINATION RECORD	



Chapter 7 Record structures for the transfer of Strategi in NTF

NTF record list

This list comprises the valid record types used in the Strategi NTF transfer set.

Descriptor	Description	Record name
01	Volume Header Record – defines the donor and data type	[VOLHDREC]
02	Database Header Record – transfers data about the database	[DBHREC]
05	Feature Classification Record – defines data classifications	[FEATCLASS]
07	Section Header Record – coordinate and structure types, unit scale, factors and so on	[SECHREC]
14	Attribute Record – defines the attributes for line and point records	[ATTREC]
15	Point Record – identifies the definition of node points	[POINTREC]
16	Node Record – defines the topological relationship between links and nodes	[NODEREC]
21	Two-dimensional Geometry Record – defines the two-dimensional geometry for a link or node	[GEOMETRY1]
23	Line Record – identifies the definition of a link	[LINEREC]
40	Attribute Description Record – defines attribute descriptions and their fields	[ATTDESC]
43	Text Record – identifies the Text Position Record and Attribute Record	[TEXTREC]
44	Text Position Record – identifies the Text Representation Record and Geometry Record	[TEXTPOS]
45	Text Representation Record – defines the font, text height and digitised position	[TEXTREP]
99	Volume Terminator Record – defines the end of the transfer set	[VOLTERM]



Volume Header Record [VOLHDREC] 01

Field REC_DESC	Position 01:02	Format A2	Value example	Description
DONOR	03:22	A20	ORDNANCE SURVEY<5S>	N
RECIPIENT	23:42	A20	<20S>	Not used
TRANDATE	43:50	DATE	yyyymmdd	Date of processing
SERIAL	51:54	14	0000	Not used
VOLNUM	55:56	12		Volume number 01–99
NTFLEVEL	57:57	11	3	
NTFVER	58:61	R4.2	0200	Version 2.0
NTFOR	62:62	A1	V	Variable length records
EOR	63:63	A1	%	(%) on unformatted media or
			<\$>	default % on formatted media
DIVIDER	64:64	A1	\	Divider used in [ATTREC]
CONT_MARK	65:65	11	0	No continuation record
EOR	66:66	A1	%	Record terminator

Record example:

010RDNANCE SURVEY 2001111200000130200V \0%) %		
1		2	3	4	5	6	7	8
1234567890	123456789012345678901234567890123456789012345678901234567890123456789012345678901234567890							

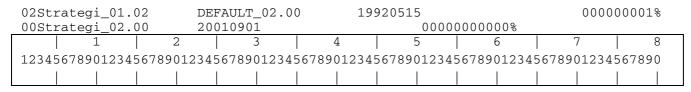


Database Header Record [DBHREC] 02

Record 1

Field REC_DESC	Position 01:02	Format A2	Value example	Description
DBNAME	03:22	A20	Strategi_01.02<6S>	Database name
DDNAME	23:42	A20	DEFAULT 02.00<7S>	
DDATE	43:50	DATE	19920515	Release date of NTF version being used
DDBASE	51:70	A20	<20S>	Not used
DDBDATE	71:78	DATE	0000000	Not used
CONT_MARK	79:79	11	1	Continuation record follows
EOR	80:80	A1	%	Record terminator
Record 2				
Field	Position	Format	Value example	Description
REC_DESC	01:02	A2	00	Continuation record
FCNAME	03:22	A20	Strategi_02.00<6S>	Data specification
FCDATE	23:30	DATE	20010901	Date of data specification
DQNAME	31:50	A20	<20S>	Not used
DQDATE	51:58	DATE	0000000	Not used
DATA_MODEL	59:60	12	00	
CONT_MARK	61:61	11	0	No continuation record
EOR	62:62	A1	%	Record terminator

Record example:





Feature Classification Record [FEATCLASS] 05

Field	Position	Format	Value example	Description
REC_DESC	01:02	A2	05	
FEAT_CODE	03:06	A4	5310	Four-character feature code
CODE_COM	07:16	A10	<10S>	Not used
STCLASS	17:36	A20	<20S>	Not used
FEATDES	37:*	A*		Feature description
DIVIDER	*+1:*+1	A1	/	
CONT_MARK	*+2:*+2	11	0	No continuation record
EOR	*+3:*+3	A1	%	Record terminator

* = variable integer.

Record example:

0	55310				Motorway	\0%			
		1	2	3	4	5	6	7	8
12	234567	8901234	5678901234	5678901234	5678901234	5678901234	5678901234	5678901234	567890



Section Header Record [SECHREC] 07

Record 1

Field REC_DESC	Position 01:02	Format A2	Value example	Description
SECT_REF	03:12	A10	WALES<5s>	File name
COORD_TYP	13:13	11	2	Rectangular
STRUC_TYP	14:14	11	1	Vector
XYLEN	15:19	15	00007	Seven-character coordinate fields
XY_UNIT	20:20	1	2	Metres
XY_MULT	21:30	R10.3	000001000	Default
Z_LEN	31:35	15	00000	Not used
Z_UNIT	36:36	11	0	Not used
Z_MULT	37:46	R10.3	000001000	Default
X_ORIG	47:56	I10	000000000	X coordinate of SW corner of unit (not used)
Y_ORIG	57:66	I10	000000000	Y coordinate of SW corner of unit (not used)
Z_DATUM	67:76	110	000000000	Not used
CONT_MARK	77:77	11	1	Continuation record follows
EOR	78:78	A1	%	Record terminator



Record 2

Field	Position	Format	Value example	Description
REC_DESC	01:02	A2	00	Continuation record
XMIN	03:12	I10	000000000	
YMIN	13:22	110	000000000	
XMAX	23:32	I10	0000700000	
YMAX	33:42	I10	0001300000	
XY_ACC	43:47	R5.2	00000	Not used
Z_ACC	48:52	R5.2	00000	Not used
SURV_DATE	53:60	DATE	0000000	Not used
LAST_AMND	61:68	DATE	yyyymmdd	Date last amended
COPYRIGHT	69:76	DATE	yyyymmdd	Copyright date
CONT_MARK	77:77	11	0	No continuation record
EOR	78:78	A1	%	Record terminator

Record example:

07WALES	21000	0720000	0010000000	000000010	0000000000	0000000000	0000000000	001%
0000000000000000000000000000000130000000								
1	.	2	3	4	5	6	7	8
123456789001234567890012345678900123456789001234567890012345678900123456789000000000000000000000000000000000000								



Attribute Record [ATTREC] 14

All records will have FC and DE attributes. All others are optional.

Point Record example: Field REC_DESC ATT_ID	Position 01:02 03:08	Format A2 I6	Value example 14 000001	Description
First attribute: Feature c		E a mar a f		Description
Field VAL_TYPE	Position 09:10	Format A2	Value example	Description Feature code
VALUE	11:14	14	5611	Woodland seed
Second attribute: Date				
Field	Position	Format	Value example	Description
VAL TYPE	15:16	A2	DE	Date
VALUE	17:24	DATE	YYYYMMDD	Date of last change
Third attribute: Bounded	l representati	ve point		
Field	Position	Format	Value example	Description
VAL_TYPE	25:26	A2	RB	Representative point
VALUE	27:27	A1	0	
Fourth attribute: Feature	name			
Field	Position	Format	Value example	Description
VAL_TYPE	28:29	A2	FM	Representative point
VALUE	30:44	A15	SHERWOOD FOREST	
DIVIDER	45:45	A1	/	
CONT_MARK	46:46	11	0	No continuation record
EOR	47:47	A1	%	Record terminator
Would appear as:				

14000001FC5611DE19980107RB0FMSHERWOOD FOREST\0%

Ordnance Survey® Strategi user guide chapter 7 v6.0 3/2003 © crown copyright Page 79 Other examples of use of ATTREC for point features:

14000002FC5115DE00000000RU00%

This indicates {ATT_ID} 2, feature code 5115: the sea, which is a representative point of an unbounded area.

14000003FC5520DE19940718FMSOUTHAMPTON PARKWAY\0%

This indicates {ATT_ID} 3, feature code 5520: a railway station, with the proper name of Southampton Parkway.

14000015FC5380DE199904040R08500%

This indicates {ATT_ID} 15, feature code 5380: a gradient 1 in 7 or steeper, symbol orientated at 85.0 degrees.

Attribute Record: Line

The following attributes are optional:

FM: Feature name NU: Numbered feature

Line record example:

Field	Position	Format	Value example	Description
REC_DESC	01:02	A2	14	
ATT_ID	03:08	I6	000001	
First attribute: Feature co	de			
Field	Position	Format	Value example	Description
VAL_TYPE	09:10	A2	FC	Feature code
VALUE	11:14	I4	5810	Roman road
Second attribute: Date Field VAL_TYPE VALUE	Position 15:16 17:24	Format A2 DATE	Value example DE YYYYMMDD	Description Date Date of last change



Third attribute: Feature name

Field	Position	Format	Value example
VAL_TYPE	25:26	A2	FM
VALUE	27:40	A14	WATLING STREET
DIVIDER	41:41	A1	\
CONT_MARK	42:42	11	0
EOR	43:43	A1	%

Description Proper name

No continuation record Record terminator

Would appear as:

14000001FC5810DE00000000FMWATLING STREET\0%

Other examples of use of ATTREC for line features:

14000003FC5825DE0000000FMDORSET COAST PATH 0%This indicates {ATT_ID} 3, feature code 5825: Long-distance footpath named Dorset Coast Path.

Text record example: Field REC_DESC ATT_ID	Position 01:02 03:08	Format A2 I6	Value example 14 000001	Description
First attribute: Feature co Field VAL_TYPE VALUE	Position 09:10 11:14	Format A2 I4	Value example FC 5040	Description Feature code Positioned name
Second attribute: Date Field VAL_TYPE VALUE	Position 15:16 17:24	Format A2 DATE	Value example DE YYYYMMDD	Description Date Date of last change



Third attribute: Independent text

Field	Position	Format	Value example	Description
VAL_TYPE	25:26	A2	TX	Independent text
VALUE	27:38	A12	CUDDER POINT	
DIVIDER	39:39	A1	\	
CONT_MARK	40:40	11	0	No continuation record
EOR	41:41	A1	%	Record terminator

Record example:

1400000	01FC5040	DE1999111	8TXCUDDER F	POINT\0%				
	1	2	3	4	5	6	7	8
1234567	8901234	567890123	45678901234	5678901234	5678901234	5678901234	5678901234	567890



Point Record [POINTREC] 15

Field REC DESC	Position 01:02	Format A2	Value example	Description
POINT_ID	03:08	16	000488	Sequential number of Point Record, starting at 000001
GEOM_ID	09:14	16	004804	Sequential number of [GEOMETRY1] record, starting at 000001
NUM_ATT	15:16	12	01	
ATT_ID	17:22	16	004804	Sequential number of [ATTREC] record, starting at 000001
				If the point feature has no associated [ATTREC], then {ATT_ID} is set to 000000
CONT_MARK	23:23	11	0	No continuation record
EOR	24:24	A1	%	Record terminator
Record example				

Record example:

1500048	88004804	010048040%						
	1	2	3	4	5	6	7	8
123456789012345678901234567890123456789012345678901234567890123456789012345678901234567890								



Node Record [NODEREC] 16

Field	Position	Format	Value example	Description
REC_DESC	01:02	A2	16	
NODE_ID	03:08	16	002896	Sequential number of Node Record, starting at 000001
GEOM_ID_OF_POINT	09:14	16	004804	Identity of a [GEOMETRY1] record containing the
				position of the node
NUM_LINKS	15:18	14	0004	Number of links that meet at the node, on Ordnance
				Survey 1:250 000 scale data the maximum is 9

The following fields are the detail pertaining to each link – they are repeated as many times as the value of {NUM_LINKS}. Node records with {NUM_LINKS} greater than 5 require a continuation record starting with 00 {REC_DESC}.

Field	Position	Format	Value example	Description
DIR	19:19	11	2	1 if the start of a line, 2 if the end of a line
GEOM_ID_OF_LINK	20:25	16	004921	{GEOM_ID} of linked feature
ORIENT	26:29	R4,1	2260	Bearing, measured clockwise from grid north, of the
LEVEL	30:30	11	1	first or last segment of the linked feature Relative levels of the links on the ground; always 1 (default) for level features; <i>over</i> information by feature code

At the record end:

Field	Position	Format	Value example	Description
CONT_MARK	*.*	11	0	No continuation record or
			1	continuation record follows
EOR	*+1:*+1	A1	%	Record terminator

* = variable integer.



Record example:

Г	10002	1			505452001		1100521016:		
		T		3	4	5	6	/	8
	12345	678901234	5678901234	567890123	4567890123	34567890123	345678901234	1567890123	4567890

16002896004804000420049212260120050343200110050350450110052101650109



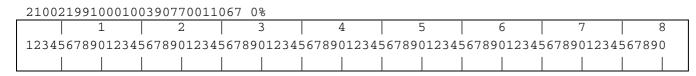
Geometry Record [GEOMETRY1] 21

GEOMETRY1 associated with [POINTREC] 15 and [TEXTREC]43

Field REC_DESC	Position 01:02	Format A2	Value example	Description
GEOM_ID	03:08	16	002199	Sequential number of [GEOMETRY1] record, starting at 000001
GTYPE	09:09	1	1	Point feature
NUM_COORD	10:13	14	0001	Point has 1 coordinate pair
X_COORD	14:20	17	0039077	X coordinate
Y_COORD	21:27	17	0011067	Y coordinate
QPLAN	28:28	A1	<s></s>	Not used
CONT_MARK	29:29	1	0	No continuation record
EOR	30:30	A1	%	Record terminator

Note: {X_COORD} and {Y_COORD} are given in metres from the National Grid origin.

Record example:





GEOMETRY1 associated with LINEREC

Field	Position	Format	Value example	Description
REC_DESC	01:02	A2	21	
GEOM_ID	03:08	16	015671	Sequential number of [GEOMETRY1] record, starting at 000001
GTYPE	09:09	1	2	Line feature
NUM_COORD	10:13	14		Number of coordinates pairs, in the range
				0002–9999
X_COORD	14:20	17		X coordinate
Y_COORD	21:27	17		Y coordinate
QPLAN	28:28	A1	<\$>	Not used
CONT_MARK	*.*	11	0	No continuation record or
			1	continuation record follows
EOR	*+1:*+1	A1	%	Record terminator

This record may contain many CONTINUATION 00 records.

* = variable integer.

Notes:

{X_COORD} and {Y_COORD} are given in metres from the origin of the National Grid. | {X_COORD}, {Y_COORD} and {QPLAN} are repeated until {NUM_COORD} has been transferred.

Record example:

 210156712001500375900009990
 00376400009940
 00376800009840
 00376400009740
 1%

 0000376000009650
 00376100009570
 00376000009520
 00375100009530
 00374500009510
 1%

 0000375900009900
 0%
 00374700009840
 00375100009530
 00375100009500
 1%

 1
 2
 3
 4
 5
 6
 7
 8

 12345678901236



Line Record [LINEREC] 23

Field	Position	Format	Value example	Description
REC_DESC	01:02	A2	23	
LINE_ID	03:08	16	004804	Sequential number of [LINEREC] record, starting at 000001
GEOM_ID	09:14	16	005369	Sequential number identifier of attached [GEOMETRY1] record, starting at 000001
NUM_ATT	15:16	12	01	
ATT_ID	17:22	16	005369	Sequential number of attached [ATTREC] record, starting at 000001. If the line feature has no associated [ATTREC] then {ATT_ID} is set to 000000.
CONT_MARK	23:23	11	0	No continuation record
EOR	24:24	A1	%	Record terminator

Record example:



Attribute Description Record [ATTDESC] 40

Field	Position	Format	Value example	Description
REC_DESC	01:02	A2	40	
VAL_TYPE	03:04	A2		See table on following page
FWIDTH	05:07	A3		See table on following page
FINTER	08:12	A5		See table on following page
ATT_NAME	13:*	A*		See table on following page
DIVIDER	*:*	A1	\	
FDESC	*:*	A*		See table on following page
DIVIDER	*.*	A1	\	
CONT_MARK	*.*	11	0	No continuation record
EOR	*.*	A1	%	Record terminator

* = variable integer

Record example:

40NU	A*	NUMBER	ED FEA	TURE\R	3 DAC	ROAD JUNC	CTION NUN	1BERS\0	ð			
	1		2	3		4	5	6	5	7		8
123456789012345678901234567890123456789012345678901234567890123456789012345678901234567890												



Valid contents of ATTDESC for Strategi

40DE00 40L000 40UE00 40HI00 40HM00 40OR00 40FC00 40NU 40RB00)1I1)1I1)4I4)4I4)4R4,1)4R4,1)4A4 A*	DATE\DATE\0% LOCATION\LOCATION\0% USAGE\USAGE\0% HEIGHT_IMPERIAL\HEIGHT IMPERIAL\0% HEIGHT_METRIC\HEIGHT METRIC\0% ORIENTATION\ORIENTATION\0% FEATURE CODE\NUMERIC FEATURE CODE\0% NUMBERED FEATURE\ROAD & ROAD JUNCTION NUMBERS\0% BOUNDED REPRESENTATION POINT\POINT SEEDING BOUNDED FEATURES\0%
40RD00		UNBOUNDED REPRESENTATION FOINT FOINT SEEDING BOONDED FEATURES (0%
40K000 40TX		TEXT/INDEPENDENT TEXT/0%
401X 40GS		GIS\GIS\0%
	A*	FEAT NAM\FEATURE NAME\0%
400W	A*	OWNER\O%
	A*	COUNTY NAME\COUNTY NAME\0%
40UN	A*	UNITARY NAME\UNITARY AUTHORITY NAME\0%
40DN	A*	DISTRICT_NAME\DISTRICT NAME\0%
40RJ	A*	RESTRICT_NORTH\RESTRICTIONS NORTH\0%
40RM	A*	RESTRICT_EAST\RESTRICTIONS EAST\0%
40RL	A*	RESTRICT_SOUTH\RESTRICTIONS SOUTH\0%
40RQ	A*	RESTRICT_WEST\RESTRICTIONS WEST\0%
40RW	A*	RESTRICT_CLOCK\RESTRICTIONS CLOCK\0%
40RZ	A*	RESTRICT_ANTICLOCK\RESTRICTIONS ANTICLOCK\0%
40FE	A*	FERRY_ACCESS\FERRY_ACCESS\0%
40FR	A*	FERRY_RESTRICT\FERRY RESTRICTIONS\0%
40FP	A*	FERRY_TYPE\FERRY TYPE\0%
40FF	A*	FERRY_FROM\FERRY_FROM\0%
40 FT	A*	FERRY_TO\FERRY TO\0%
40FI	A*	FERRY_TIME\FERRY TIME\0%



Text Record [TEXTREC] 43

Field	Position	Format	Value example	Description
REC_DESC	01:02	A2	43	
TEXT_ID	03:08	16	000003	Sequential number of [TEXTREC] starting at 000001
NUM_SEL	09:10	12	01	
SELECT	11:12	A2	00	
TEXT_CODE	13:16	A4	0000	
TEXP_ID	17:22	16	000003	Sequential number of [TEXTPOS] starting at 000001
NUM_ATT	23:24	12	01	
ATT_ID	25:30	16	000267	Next sequential number of [ATTREC]
CONT_MARK	31:31	1	0	No continuation record
EOR	32:32	A1	%	Record terminator

Record example:

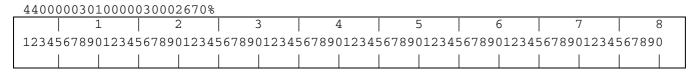
_	43000	003010000	000000301	0002670%					
		1	2	3	4	5	6	7	8
	12345	678901234	5678901234	5678901234	5678901234!	5678901234!	5678901234	5678901234!	567890



Text Position Record [TEXTPOS] 44

Field REC_DESC	Position	Format A2	Value example	Description
TEXP_ID	03:08	16	000003	Cross reference from [TEXTREC]
NUM_TEXR	09:10	12	01	
TEXR_ID	11:16	16	000003	Sequential number of [TEXTREP] starting at 000001
GEOM_ID	17:22	16	000267	Field contains the {GEOM_ID} of the [GEOMETRY1] record that contains the coordinates of the digitised position of the name
CONT_MARK	23:23	11	0	No continuation record
EOR	24:24	A1	%	Record terminator

Record example:





Text Representation Record [TEXTREP] 45

Field	Position	Format	Value example	Description
REC_DESC	01:02	A2	45	
TEXR_ID	03:08	16	000003	Cross reference from [TEXTPOS]
FONT	09:12	14	0004	0001–0009
TEXT_HT	13:15	R3,1	010	Height in millimetres 010–085
DIG_POSTN	16:16	1	3	Standard Ordnance Survey digitising position 0–8
ORIENT	17:20	R4,1	0000	Measured anticlockwise from grid east in the range
				0000–3599
CONT_MARK	21:21	1	0	No continuation record
EOR	22:22	A1	%	Record terminator

Record example:

 450000030004010300000%

 1
 2
 3
 4
 5
 6
 7
 8

 1234567890



Volume Terminator Record [VOLTERM] 99

Field	Position	Format	Value example	Description
_DESC	01:02	A2	99	
FREE_TEXT	03:*	A*		See note below
CONT_VOL	*+1:*+1	11	0	No continuation volume or
			1	continuation volume follows
EOR	*+2:*+2	A1	%	Record terminator

Notes:

If there are further volume(s) to follow then the FREE_TEXT field comprises the following message:

End Of Volume (nn). Transfer Set Continues On Volume (nn+1)

If there are no further volumes then the FREE_TEXT field will READ:

End Of Transfer Set

* = variable integer

Record examples:

99)End Of	Volume	01	Transf	fer Se	t Coi	ntinues	On	Volume	021%	
		1		2	2		1		5		6

	-	L	4	2	-	>	4			5	(2	4	/	c	>
12345	567890	01234	567890	012345	567890)12345	567890	12345	567890	012345	567890)1234	567890)12345	567890)

Template

9	99End Of	Trans	fer Se	et0%											
		1		2	3	4	1		5	6		5	7	8	3
1	2345678	901234	567890)12349	5678901234	1567890	01234	567890	012349	567890	1234	567890	01234	567890	С
														/	

Template



7

0

Chapter 8 DXF explained

Introduction

The purpose of this chapter and chapter 9 is to:

- Provide a brief description of the presentation of Strategi in the DXF transfer format.
 - Data Exchange Format (DXF) (conforming to AutoCAD release 12 with extended entity data). As part of this description, data structure diagrams are used to give greater explanation where necessary.
- Provide Licensed Partners with as much detail as necessary to enable Strategi files in DXF to be easily understood and processed by application software.

The term data structure used in these chapters refers to the organisation and sequence of the records in the data file and not to the geographical topology of the data.

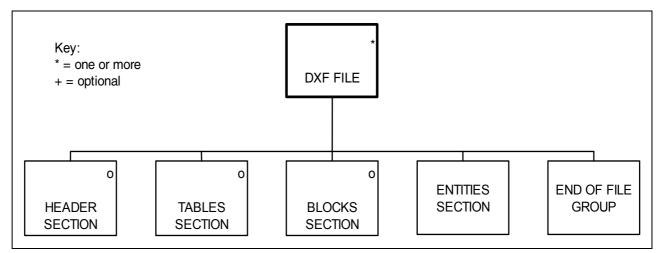
These chapters should be read in conjunction with chapters 1, 2 and 3, which describe the content of Strategi.



An overview of Strategi in DXF

Data Exchange Format (DXF)

Strategi is available in DXF, conforming to AutoCAD release 12 using extended entity data to store attributes. The transfer format is that defined by the NEDO Working Party for the exchange of two-dimensional drawings in the construction industry. An overview of the data structure of a Strategi file in DXF is shown below.



Structure of Strategi in DXF

Strategi has a limited *link and node* data structure; within this structure a feature may be a name, a point or a line (or series of lines forming a coherent unit). Each feature is free-standing; that is, its topological relationship to any other feature is **not** expressed in the data.



Feature representation

Features are classified by type and each type is placed in a separate DXF layer.

Line features

A feature is a subjective entity; that is, so long as the constituent lines are of the same description (layer), a feature need not fully describe a logical piece of detail.

The extent of a feature is determined by digitising conventions and does not always coincide with the topology. Each linear feature is composed of a string of XY coordinate pairs implicitly joined by straight lines.

The colour and line weights of some layers may differ when DXF is used with certain software packages.

Area features

Area features are not defined within vector link and node data. Features that might be thought of as *areas* are treated in the data as linear features, for example, a woodland outline is treated as a polyline in layer G8065610.

Name features

Name features are treated as free-standing text data. There is no explicit relationship (in the data) between a text feature and the point or line feature to which it belongs.

Ordnance Survey distinguishes between layer name types – for example, motorway numbers and water names – by placing each name type in a separate DXF layer.

Text has position, expressed as a single coordinate pair, held as X and Y National Grid coordinates. Text which is double- or treble-banked is treated as two or three separate features. The text string may be considered to be contained within an *envelope* whose bottom left corner is positioned on this coordinate pair. Text is oriented, that is, it may run from west to east across the map, or it may be plotted at some other angle measured anticlockwise from grid east.



Information specific to DXF

Coordinate system

The coordinate system is the National Grid.

The coordinates are to a resolution of 0.01 m. This is the resolution of the source data.

Height

No height attributes are applied to any feature.

Layer names

Layer Naming Convention for CAD in the Construction Industry Version 2, which is based upon the guidelines laid down in BS 1192: Part 5 – Guide for structuring of computer graphic information has been adopted.

Each layer name is an eight-character string. The first four characters relate to the AUG/Autodesk[®] system, with G (GIS) as the source of the information, and 800–899 as the part code. This product is **G806**.

The remaining four digits relate to existing Ordnance Survey digital map data in their own NTF system and are leading zero-filled.

For example, G8065310 – Motorways.

Neatline

Neatlines around the extent of the map data are added as lines in the ENTITIES section, (Layer name G8060572).

Grid

A grid is added as lines in the ENTITIES section (layer name G8060572). The grid is created by the translator and therefore must be specified before the translation takes place.

Copyright

© Crown copyright is inserted at the origin of the data (0,0).



Strategi DXF layers

Feature code	Feature name	Linetype	Line	Entity	Colour	Block
G8060571	Footnotes	STANDARD		TEXT	WHITE	ST_FOOTNO
G8060572	Grid lines and values	CONTINUOUS	1	INSERT/TEXT	WHITE	
G8060573	Grid values	STANDARD	1		WHITE	
G8060575	Default	CONTINUOUS	1	POLYLINE	WHITE	
G8065006	Non-primary route destination town graphic text	STANDARD		TEXT	WHITE	
G8065016	Other graphic text	STANDARD		TEXT	WHITE	
G8065020	Water feature graphic text	STANDARD		TEXT	CYAN	
G8065025	Primary route destination City graphic text	STANDARD		TEXT	GREEN	
G8065026	NonTextprimary route destination City graphic text	STANDARD		TEXT	WHITE	
G8065031	Motorway number graphic text	STANDARD		TEXT	BLUE	
G8065032	Primary route number graphic text	STANDARD		TEXT	GREEN	
G8065033	A road number graphic text	STANDARD		TEXT	RED	
G8065034	B road number graphic text	STANDARD		TEXT	ORANGE	
G8065036	Road distance mileage (motorway) graphic text	STANDARD		TEXT	WHITE	
G8065037	Road distance (primary and A) graphic text	STANDARD		TEXT	WHITE	
G8065038	Toll graphic text	STANDARD		TEXT	WHITE	
G8065039	Ferry annotation graphic text	STANDARD		TEXT	ORANGE	
G8065040	NonTextprimary route village graphic text	STANDARD		TEXT	WHITE	
G8065041	Primary route destination town graphic text	STANDARD		TEXT	GREEN	



Feature code	Feature name	Linetype	Line	Entity	Colour	Block
G8065042	Motorway junction number (full access) graphic text	STANDARD		TEXT	BLUE	
G8065043	Motorway junction number (limited access) graphic text	STANDARD		TEXT	WHITE	
G8065044	Tourist feature graphic text	STANDARD		TEXT	WHITE	
G8065045	National trail, long distance path and route graphic text	STANDARD		TEXT	GREEN	
G8065046	National park/forest park graphic text	STANDARD		TEXT	GREEN	
G8065049	Primary route destination village graphic text	STANDARD		TEXT	GREEN	
G8065060	Geographic area graphic text	STANDARD		TEXT	WHITE	
G8065061	Large hills, ranges and summits graphic text	STANDARD		TEXT	WHITE	
G8065062	Named hills, islands and rocks graphic text	STANDARD		TEXT	WHITE	
G8065081	Roman antiquity graphic text (AD43–AD420)	STANDARD		TEXT	WHITE	
G8065082	Non-Roman antiquities graphic text	STANDARD		TEXT	WHITE	
G8065090	Spot Height value graphic text	STANDARD		TEXT	WHITE	
G8065107	Road distance marker (primary and A)	CONTINUOUS		INSERT	GREEN	R_MARK
G8065108	Road distance marker (motorway)	CONTINUOUS		INSERT	BLUE	M_MARK
G8065109	Dual junction graphic text divider line	CONTINUOUS		INSERT	WHITE	DUTXDIVL
G8065110	Coastline and offshore rocks above mean high water	CONTINUOUS	3	POLYLINE	BLUE	
G8065115	Sea seed below mean high water	CONTINUOUS		INSERT	BLUE	SEEDPOINT
G8065120	Foreshore (sand, outer limit)	CONTINUOUS	1	POLYLINE	YELLOW	
G8065121	Foreshore (sand) seed	CONTINUOUS		INSERT	YELLOW	SEEDPOINT
G8065122	Foreshore (other) and offshore rocks exposed at mean low water, outer limit)	CONTINUOUS	1	POLYLINE	CYAN	



Feature code	Feature name	Linetype	Line	Entity	Colour	Block
G8065123	Foreshore (other) and offshore rocks exposed at mean low water seed	CONTINUOUS		INSERT	CYAN	SEEDPOINT
G8065140	Lighthouse (in use)	CONTINUOUS		INSERT	BLUE	LHINUSE
G8065141	Lightship	CONTINUOUS		INSERT	BLUE	LIGHTSHIP
G8065142	Lighthouse (disused)	CONTINUOUS		INSERT	BLUE	LHDISUSE
G8065200	Unspecified node	CONTINUOUS		INSERT	MAGENTA	CIRCLE (small)
G8065211	River (primary), source	CONTINUOUS	1	POLYLINE	CYAN	
G8065212	River (primary), middle	CONTINUOUS	1	POLYLINE	CYAN	
G8065213	River (primary), lower	CONTINUOUS	1	POLYLINE	CYAN	
G8065221	River (secondary), source	CONTINUOUS	1	POLYLINE	CYAN	
G8065222	River (secondary), middle	CONTINUOUS	1	POLYLINE	CYAN	
G8065230	River (other and drains)	CONTINUOUS	1	POLYLINE	CYAN	
G8065240	Canal	CONTINUOUS	1	POLYLINE	CYAN	
G8065241	Canal tunnel	DASHED	1	POLYLINE	CYAN	
G8065242	Canal (over)	CONTINUOUS	1	POLYLINE	CYAN	
G8065243	Canal tunnel (end symbol)	CONTINUOUS		INSERT	CYAN	C_TUN_E
G8065250	Inland water (outer limit)	CONTINUOUS	1	POLYLINE	CYAN	
G8065251	Inland water seed	CONTINUOUS		INSERT	CYAN	SEEDPOINT
G8065300	Motorway (under construction)	DASHED		POLYLINE	BLUE	
G8065301	Motorway (under construction, over)	DASHED		POLYLINE	BLUE	
G8065302	Primary route, dual carriageway (under construction)	DASHED		POLYLINE	GREEN	



Feature code	Feature name	Linetype	Line	Entity	Colour	Block
G8065303	Primary route, dual carriageway (under construction, over)	DASHED		POLYLINE	GREEN	
G8065304	Primary route, single carriageway (under construction)	DASHED		POLYLINE	GREEN	
G8065305	Primary route, single carriageway (under construction, over)	DASHED		POLYLINE	GREEN	
G8065306	A road, dual carriageway (under construction)	DASHED		POLYLINE	RED	
G8065307	A road, dual carriageway (under construction, over)	DASHED		POLYLINE	RED	
G8065308	A road, single carriageway (under construction)	DASHED		POLYLINE	RED	
G8065309	A road, single carriageway (under construction, over)	DASHED		POLYLINE	RED	
G8065310	Motorway	CONTINUOUS	3	POLYLINE	BLUE	
G8065311	Motorway, planned	DASHED	3	POLYLINE	BLUE	
G8065312	Motorway (over)	CONTINUOUS	3	POLYLINE	BLUE	
G8065313	Motorway tunnel	DASHED	1	POLYLINE	WHITE	
G8065314	Road tunnel (end symbol)	CONTINUOUS		INSERT	WHITE	
G8065320	Primary route, dual carriageway	CONTINUOUS	2	POLYLINE	GREEN	
G8065321	Primary route, dual carriageway planned	DASHED	2	POLYLINE	GREEN	
G8065322	Primary route, dual carriageway (over)	CONTINUOUS	2	POLYLINE	GREEN	
G8065323	Primary route, single carriageway	CONTINUOUS	1	POLYLINE	GREEN	
G8065324	Primary route, single carriageway planned	DASHED	1	POLYLINE	GREEN	
G8065325	Primary route, single carriageway (over)	CONTINUOUS	1	POLYLINE	GREEN	
G8065326	Primary route, narrow	CONTINUOUS	1	POLYLINE	GREEN	



Feature code	Feature name	Linetype	Line	Entity	Colour	Block
G8065327	Primary route, narrow (over)	CONTINUOUS	1	POLYLINE	GREEN	
G8065330	A road, dual carriageway	CONTINUOUS	2	POLYLINE	RED	
G8065331	A road, dual carriageway planned	DASHED	2	POLYLINE	RED	
G8065332	A road, dual carriageway (over)	CONTINUOUS	2	POLYLINE	RED	
G8065333	A road, single carriageway	CONTINUOUS	1	POLYLINE	RED	
G8065334	A road, single carriageway planned	DASHED	1	POLYLINE	RED	
G8065335	A road, single carriageway (over)	CONTINUOUS	1	POLYLINE	RED	
G8065336	A road, narrow	CONTINUOUS	1	POLYLINE	RED	
G8065337	A road, narrow (over)	CONTINUOUS	1	POLYLINE	RED	
G8065340	B road, dual carriageway	CONTINUOUS	2	POLYLINE	ORANGE	
G8065342	B road, dual carriageway (over)	CONTINUOUS	2	POLYLINE	ORANGE	
G8065343	B road, single carriageway	CONTINUOUS	1	POLYLINE	ORANGE	
G8065345	B road, single carriageway (over)	CONTINUOUS	1	POLYLINE	ORANGE	
G8065346	B road, narrow	CONTINUOUS	1	POLYLINE	ORANGE	
G8065347	B road, narrow (over)	CONTINUOUS	1	POLYLINE	ORANGE	
G8065350	Minor road over 4 metres wide	CONTINUOUS	1	POLYLINE	WHITE	
G8065351	Minor road over 4 metres wide (over)	CONTINUOUS	1	POLYLINE	WHITE	
G8065353	Minor road over 4 metres wide tunnel	DASHED		POLYLINE	WHITE	
G8065355	Roundabout (primary route, dual carriageway)	CONTINUOUS		INSERT	GREEN	RBOUT
G8065356	Roundabout (A road, dual carriageway)	CONTINUOUS		INSERT	RED	RBOUT



Feature code	Feature name	Linetype	Line	Entity	Colour	Block
G8065357	Roundabout (B road, dual carriageway)	CONTINUOUS		INSERT	ORANGE	RBOUT
G8065358	A road tunnel	DASHED		POLYLINE	RED	
G8065359	B road tunnel	DASHED		POLYLINE	ORANGE	
G8065360	Service station (full access)	CONTINUOUS		INSERT	BLUE	SERVICES
G8065361	Service station (limited access)	CONTINUOUS		INSERT	BLUE	SERV_LTD
G8065370	Motorway junction (full access)	CONTINUOUS		INSERT	BLUE	JUNCTION
G8065371	Motorway junction (limited access)	CONTINUOUS		INSERT	BLUE	JUNCTION
G8065372	Motorway junction (under construction)	CONTINUOUS		INSERT	WHITE	JUNCTION
G8065373	Primary route tunnel	DASHED		POLYLINE	GREEN	
G8065374	Roundabout (minor road over 4 metres wide)	CONTINUOUS		INSERT	WHITE	RBOUT
G8065375	Roundabout (primary route, single carriageway)	CONTINUOUS		INSERT	GREEN	RBOUT
G8065376	Roundabout (A road, single carriageway)	CONTINUOUS		INSERT	RED	RBOUT
G8065377	Roundabout (B road, single carriageway)	CONTINUOUS		INSERT	ORANGE	RBOUT
G8065378	Multilevel junction (under construction)	CONTINUOUS		INSERT	GREY	MULT_JUNC
G8065379	Multilevel junction (full access)	CONTINUOUS		INSERT	WHITE	MULT_JUNC
G8065380	Gradient 1 in 7 (14%) or steeper on primary, A and B roads	CONTINUOUS		INSERT	WHITE	GRADIENT
G8065381	Roundabout (under construction)	CONTINUOUS		INSERT	BLUE	RBOUT_UNC
G8065382	Toll bar	CONTINUOUS		INSERT	WHITE	TOLL
G8065384	Other track or road	CONTINUOUS		POLYLINE	WHITE	
G8065385	Other track or road (over)	CONTINUOUS		POLYLINE	WHITE	



Feature code	Feature name	Linetype	Line	Entity	Colour	Block
G8065389	Multilevel junction (limited access)	CONTINUOUS		INSERT	WHITE	MULT_LA
G8065390	Vehicular ferry route	DASHED	1	POLYLINE	WHITE	
G8065392	Service station (non-24 hour)	CONTINUOUS		INSERT	WHITE	SERV_N24
G8065393	Ferry route link	DASHED	1	POLYLINE	WHITE	
G8065397	100 km accentuated grid line	CONTINUOUS		POLYLINE	BLACK	
G8065398	10 km grid line	CONTINUOUS		POLYLINE	BLACK	
G8065403	Dead-end road gen under 4m wide	CONTINUOUS		POLYLINE	WHITE	
G8065404	Dead-end road gen under 4m wide (over)	CONTINUOUS		POLYLINE	WHITE	
G8065405	Minor road under 4 metres wide	CONTINUOUS		POLYLINE	WHITE	
G8065406	Minor road under 4 metres wide (over)	CONTINUOUS		POLYLINE	WHITE	
G8065407	Minor road under 4 metres wide tunnel	DASHED		POLYLINE	WHITE	
G8065408	Roundabout (minor road under 4 metres wide)	DASHED		INSERT	WHITE	RBOUT
G8065413	Town attribute point	CONTINUOUS		INSERT	GREEN	SEEDPOINT
G8065416	Village attribute point	CONTINUOUS		INSERT	WHITE	SEEDPOINT
G8065419	Landmark attribute point	CONTINUOUS		INSERT	WHITE	SEEDPOINT
G8065420	Large urban area (outer limit)	CONTINUOUS	3	POLYLINE	GREY	
G8065421	Large urban area seed	CONTINUOUS		INSERT	GREY	DLUASEED
G8065422	Small urban area (outer limit)	CONTINUOUS	3	POLYLINE	GREY	
G8065423	Small urban area seed	CONTINUOUS		INSERT	GREY	DLUASEED
G8065427	City attribute point	CONTINUOUS		INSERT	WHITE	SEEDPOINT
G8065490	Inland water (inner limit)	CONTINUOUS		POLYLINE	CYAN	
G8065491	Wood/forest (inner limit)	DASH-DOT	1	POLYLINE	GREEN	



Feature code	Feature name	Linetype	Line	Entity	Colour	Block
G8065492	Large urban area (inner limit)	CONTINUOUS	3	POLYLINE	GREY	
G8065493	Small urban area (inner limit)	CONTINUOUS	3	POLYLINE	GREY	
G8065494	Foreshore (sand, inner limit)	CONTINUOUS	1	POLYLINE	YELLOW	
G8065495	Foreshore (other) and offshore rocks exposed at mean low water, inner limit	CONTINUOUS	1	POLYLINE	CYAN	
G8065510	Railway, standard gauge	CONTINUOUS	3	POLYLINE	WHITE	
G8065511	Railway, standard gauge (over)	CONTINUOUS	3	POLYLINE	WHITE	
G8065512	Railway, narrow gauge	CONTINUOUS	1	POLYLINE	WHITE	
G8065513	Railway, narrow gauge (over)	CONTINUOUS	1	POLYLINE	WHITE	
G8065514	Railway tunnel	DASHED	1	POLYLINE	WHITE	
G8065515	Railway tunnel (end symbol)	CONTINUOUS		INSERT	WHITE	RY-TUN_E
G8065519	Railway line under construction	CONTINUOUS		POLYLINE	WHITE	
G8065520	Railway station	CONTINUOUS		POINT	WHITE/RED	STATION
G8065521	Rapid transit station	CONTINUOUS		POLYLINE	WHITE	
G8065522	Rapid transit line	CONTINUOUS		POLYLINE	WHITE	
G8065523	Rapid transit line (over)	CONTINUOUS		POLYLINE	WHITE	
G8065524	Rapid transit tunnel	DASHED		POLYLINE	WHITE	
G8065525	Rapid transit line (U/C)	CONTINUOUS		POLYLINE	WHITE	
G8065530	Level crossing on classified road	CONTINUOUS		INSERT	WHITE	LEVCROSS
G8065531	Level crossing on unclassified road	CONTINUOUS		INSERT	WHITE	LEVCROSS
G8065610	Wood/forest (outer limit)	DASH-DOT	1	POLYLINE	GREEN	



Feature code	Feature name	Linetype	Line	Entity	Colour	Block
G8065611	Wood/forest seed	CONTINUOUS		INSERT	GREEN	WOODSEED
G8065612	Marsh	CONTINUOUS		INSERT	GREEN	MARSH
G8065620	Geographic area attribute point	CONTINUOUS		INSERT	WHITE	SEEDPOINT
G8065621	Island area attribute point	CONTINUOUS		INSERT	WHITE	SEEDPOINT
G8065710	National boundary	DASH-DOT	1	POLYLINE	WHITE	
G8065715	National primary attribute point	CONTINUOUS		INSERT	WHITE	SEEDPOINT
G8065720	County boundary	DASHED	1	POLYLINE	WHITE	
G8065721	County name graphic text	STANDARD		TEXT	WHITE	
G8065725	County primary attribute point	CONTINUOUS		INSERT	WHITE	SEEDPOINT
G8065730	District boundary	DASHED		POLYLINE	WHITE	
G8065731	District name graphic text	STANDARD		TEXT	WHITE	
G8065733	District primary attribute point	CONTINUOUS		INSERT	WHITE	DIS_AP
G8065734	Administrative detached attribute point	CONTINUOUS		INSERT	WHITE	ADM_AP
G8065740	Unitary authority boundary	DASHED		POLYLINE	WHITE	
G8065741	Unitary authority name graphic text	STANDARD		TEXT	WHITE	
G8065744	Unitary authority primary attribute point	CONTINUOUS		INSERT	WHITE	UNI_AP
G8065750	Associated area boundary	DASHED		POLYLINE	WHITE	
G8065805	Camping and caravanning combined site	CONTINUOUS		INSERT	WHITE	CAMPCAR
G8065806	Park and ride	CONTINUOUS		INSERT	WHITE	PANDR
G8065810	Roman road	CONTINUOUS	1	POLYLINE	WHITE	
G8065812	Antiquity line detail (dyke, wall and so on)	CONTINUOUS	1	POLYLINE	WHITE	



Feature code	Feature name	Linetype	Line	Entity	Colour	Block
G8065815	Hill fort	CONTINUOUS		INSERT	WHITE	HILLFORT
G8065816	Battlefield	CONTINUOUS		INSERT	WHITE	BATTLE
G8065820	National park/forest park	CONTINUOUS	1	POLYLINE	YELLOW	
G8065821	National park/forest park attribute point	CONTINUOUS		INSERT	YELLOW	SEEDPOINT
G8065825	National trail, long distance path and route	DASHED	1	POLYLINE	GREEN	
G8065835	Television, radio mast or tower	CONTINUOUS		INSERT	WHITE	MAST
G8065837	Telephone dot	CONTINUOUS		INSERT	WHITE	PHONEDOT
G8065838	Landmark/antiquity dot	CONTINUOUS		INSERT	WHITE	LANDOT
G8065839	Airport with customs (no scheduled flights)	CONTINUOUS		INSERT	WHITE	AIRCUST
G8065840	Airport without customs facilities	CONTINUOUS		INSERT	RED	AIRNOCUST
G8065841	Airport with permanent customs facilities where no prior notification is necessary	CONTINUOUS		INSERT	GREEN	AIRCUST
G8065843	Wind powered generator	CONTINUOUS		INSERT	WHITE	WINDGEN
G8065844	Windmill	CONTINUOUS		INSERT	WHITE	WINDMILL
G8065845	Heliport	CONTINUOUS		INSERT	WHITE	HELIPORT
G8065847	Public telephone	CONTINUOUS		INSERT	WHITE	PUBTEL
G8065849	Motoring organisation telephone	CONTINUOUS		INSERT	WHITE	MOTTEL
G8065851	Theme park (open to the public)	CONTINUOUS		INSERT	WHITE	THEMEPK
G8065860	Abbey, cathedral, priory (open to the public)	CONTINUOUS		INSERT	WHITE	ABBEY
G8065861	Camp site	CONTINUOUS		INSERT	WHITE	CAMP
G8065862	Caravan site	CONTINUOUS		INSERT	WHITE	CARAVAN
G8065863	Golf course	CONTINUOUS		INSERT	WHITE	GCOURSE



Feature code	Feature name	Linetype	Line	Entity	Colour	Block
G8065864	Museum (open to the public)	CONTINUOUS		INSERT	WHITE	MUSEUM
G8065865	Picnic site	CONTINUOUS		INSERT	WHITE	PICSITE
G8065866	Tourist information centre (open all year)	CONTINUOUS		INSERT	WHITE	TICA
G8065867	Country park (open to the public)	CONTINUOUS		INSERT	GREEN	CTPARK
G8065868	Youth hostel	CONTINUOUS		INSERT	WHITE	YHOST
G8065869	Nature or forest trail	DASHED		INSERT	GREEN	NTRAIL
G8065870	Zoo (open to the public)	CONTINUOUS		INSERT	WHITE	Z00
G8065871	Preserved railway	CONTINUOUS		INSERT	WHITE	PRESRLY
G8065873	Craft centre (open to the public)	CONTINUOUS		INSERT	WHITE	CRAFTC
G8065874	Wildlife centre (open to the public)	CONTINUOUS		INSERT	GREEN	WILDC
G8065875	Aquarium (open to the public)	CONTINUOUS		INSERT	CYAN	AQUAM
G8065876	Cave (open to the public)	CONTINUOUS		INSERT	WHITE	CAVE
G8065877	Castle (open to the public)	CONTINUOUS		INSERT	WHITE	CASTLE
G8065878	Historic house (open to the public)	CONTINUOUS		INSERT	WHITE	HISHSE
G8065879	Motor racing circuit	CONTINUOUS		INSERT	WHITE	MRCIRC
G8065880	Nature reserve	CONTINUOUS		INSERT	GREEN	NATRES
G8065881	Viewpoint (limited)	CONTINUOUS		INSERT	WHITE	VIEW
G8065882	Viewpoint (360°)	CONTINUOUS		INSERT	WHITE	VIEW360
G8065883	Other tourist attraction (open to the public)	CONTINUOUS		INSERT	WHITE	OTOURA
G8065884	Ski slope	CONTINUOUS		INSERT	WHITE	SKISL



Feature code	Feature name	Linetype	Line	Entity	Colour	Block
G8065885	Racecourse	CONTINUOUS		INSERT	WHITE	RACEC
G8065886	Garden (open to the public)	CONTINUOUS		INSERT	GREEN	GARDEN
G8065887	Ferry boat	CONTINUOUS		INSERT	CYAN	FERRY
G8065888	Ferry hovercraft	CONTINUOUS		INSERT	CYAN	HOVER
G8065889	Tourist information centre (seasonal)	CONTINUOUS		INSERT	WHITE	TICS
G8065890	Ferry box outline	CONTINUOUS		POLYLINE	CYAN	
G8065892	Ferry catamaran	CONTINUOUS		INSERT	CYAN	САТАМ
G8065901	Spot height dots	CONTINUOUS		INSERT	WHITE	SEEDPOINT



Chapter 9 DXF file structure for Strategi

General

The following paragraphs describe the DXF group and section structure for the transfer of Strategi.

It is assumed that the reader of this chapter is familiar with the AutoCAD reference manual, which is published by Autodesk Ltd, Cross Lane, GUILDFORD, GU1 1UJ, or an equivalent document published by the reader's software supplier if a CAD package other than AutoCAD is to be used.

The following section gives a detailed breakdown of the data structure of Strategi in DXF.

This is a two stage procedure which consists of:

- 1 Diagrammatic view of the data structure with a preceding outline description of that part of the data structure.
- 2 Detailed examples of the record sequence and contents of the data structure. A diagram of the record group precedes each example.



Data structure

The following diagrams (figures 9.1–9.17) represent the data structure of DXF. Where one element of a figure is the starting point for another figure; this is indicated beneath the relevant box.

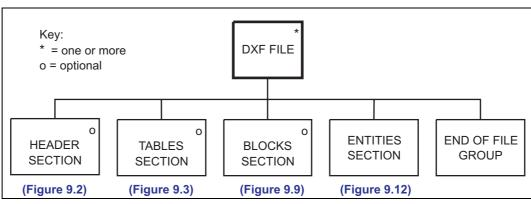
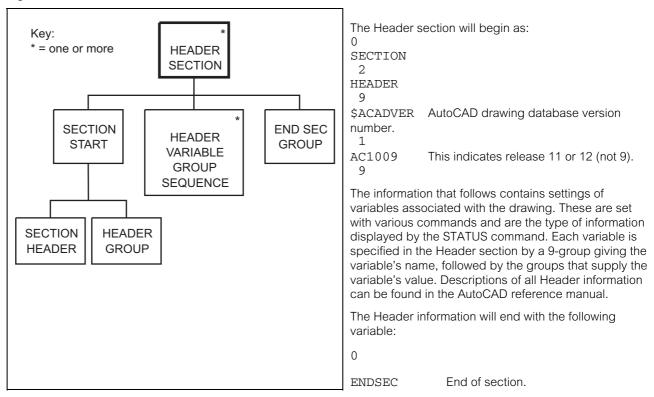


Figure 9.1: Level 1



Header

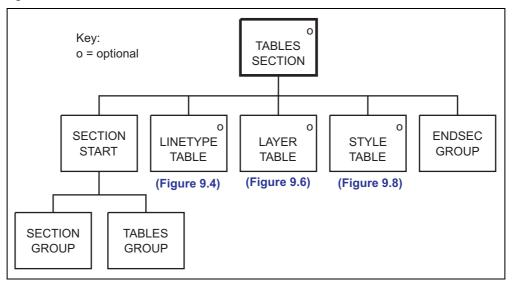
Figure 9.2: Level 2





Tables

Figure 9.3: Level 2

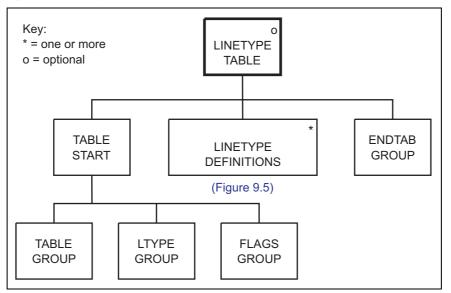


The tables section will follow the header section and will contain three tables:

- Linetype table
- Layer table
- Style table



Figure 9.4: Linetype table level 3

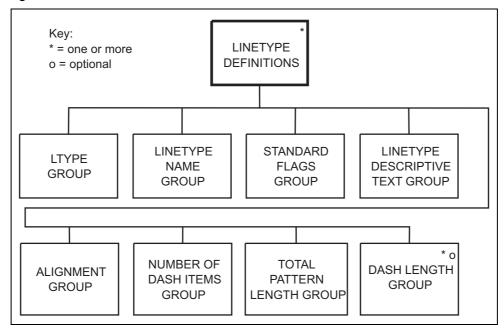


The linetype table will contain definitions for the following line types:

- solid line (CONTINUOUS)
- dashed line (DASHED)
- dash-dot line (DASH-DOT)



Figure 9.5: Level 4



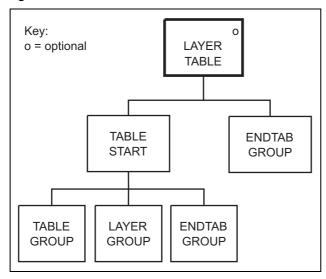




0.5 49 -0.25 0 LTYPE 2 DASHDOT 70 0 3			
J			
··_·_· 72	_·_·_·	·_·_·	•_•_•_
65			
73			
4			
40			
1.0			
49			
0.5			
49			
-0.25			
49			
0.0			
49			
-0.25			
0			
ENDTAB			



Figure 9.6: Level 3



Details of the layer table can be seen in chapter 8.



Figure 9.7: Level 4

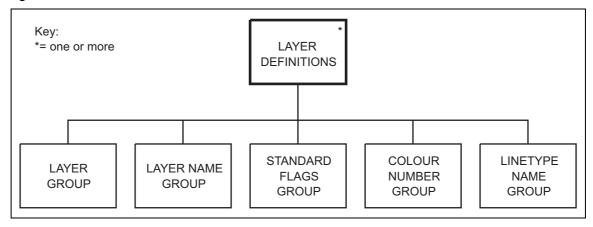
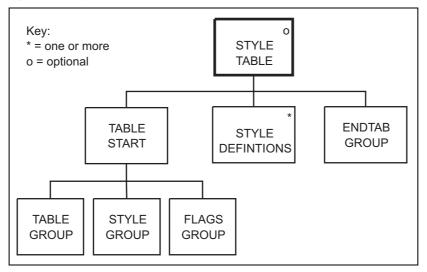




Figure 9.8: Style table level 3

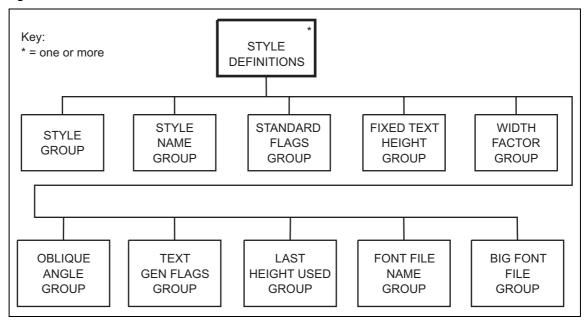


The style table will contain the text file load instructions for:

- SIMPLEX.SHX
- MONOTEXT.SHX



Figure 9.9: Level 4





Blocks

Figure 9.10: Level 2

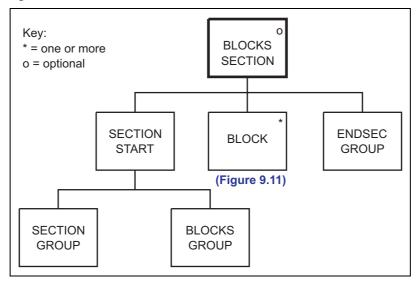
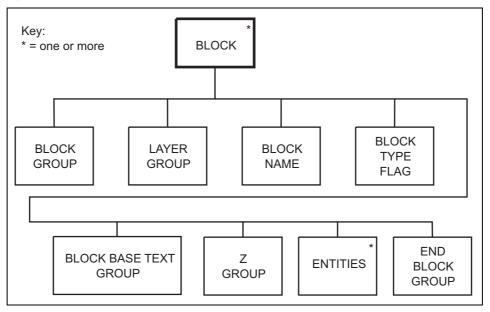




Figure 9.11: Level 3





Entities section

The entities section will contain DXF entities for Ordnance Survey map footnotes data (INSERT entities); grid and neatline (TEXT and LINE entities); Ordnance Survey features (TEXT, POLYLINE and INSERT entities); and extended entity data to store attributes. The structure of each different entity is as follows:

- **INSERT entities** these consist of: а INSERT entity type group (attribute number 0) Layer name group (8) Block name group (2) X coordinate group (10) Y coordinate group (20) • Z coordinate group (30) • X scale factor (41) optional ۰
- Y scale factor (42) optional
- Z scale factor (43) optional
- Rotation angle (50) optional if 0

(0)

(8)

(30)

(11)

- b LINE entities these consist of:
- LINE entity type group
- Layer name group
- Start X coordinate group (10)
- Start Y coordinate group (20)
- Start Z coordinate group
- End X coordinate group
- End Y coordinate group (21)
- End Z coordinate group (31)

с	POLYLINE entities - these cor	nsist of:
•	POLYLINE entity type group	(0)
•	Layer name group	(8)
•	Vertices follow flag	(66)
•	X elevation	(10) set to 0
•	Y elevation	(20) set to 0
•	Z elevation	(30)
•	Default starting width	(40) optional if 0
•	Default ending width	(41) optional if 0
•	A number of VERTEX entities	shown below
•	SEQEND group	(0)
d	VERTEX entities - these consist	st of:
•	VERTEX entity type group	(0)
•	Layer name group	(8)
•	X coordinate group	(10)
•	Y coordinate group	(20)
•	Z coordinate group	(30)
•	Starting width	(40) optional
•	Ending width	(41) optional
•	Bulge	(42) optional if 0
•	Vertex flags	(70) optional if 0
•	Curve fit tangent	(50) optional



- TEXT entities these consist of: е
- TEXT entity type group •

(0)

(8)

(10)

(20)

(30)

(40)

(1)

(71) optional if 0

- Layer name group ٠
- X coordinate group ٠
- Y coordinate group ٠
- Z coordinate group ٠
- Text height group •
- Text value ٠
- Rotation angle group (50) optional if 0 •
- Relative X scale factor (41) optional if 1 .
- Oblique angle (51) optional if 0 ٠
- Text style name (7) optional •
- Text generation flags ٠
- Horizontal justification type (72) optional if 0 •
- Vertical justification type (73) optional if 0 ٠

- f EXTENDED entities - these consist of:
- Application name (1001)٠
- Control string (1002) ٠
- String ٠

٠

- (1000) one or more (1002)
- Control string



Figure 9.12: Level 2

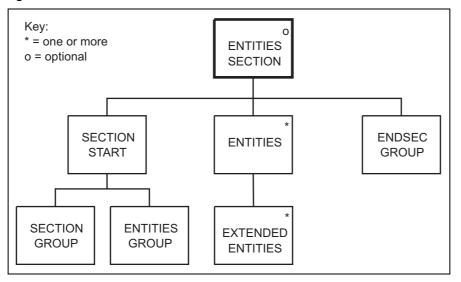




Figure 9.13: Level 3

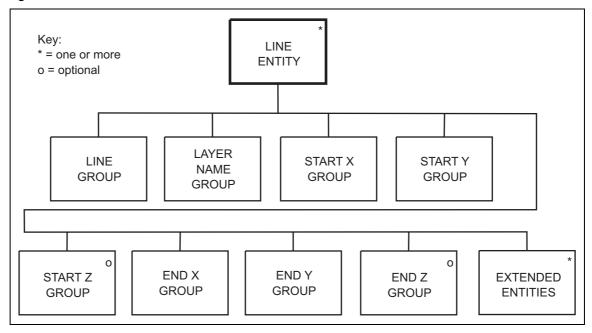




Figure 9.14: Level 3

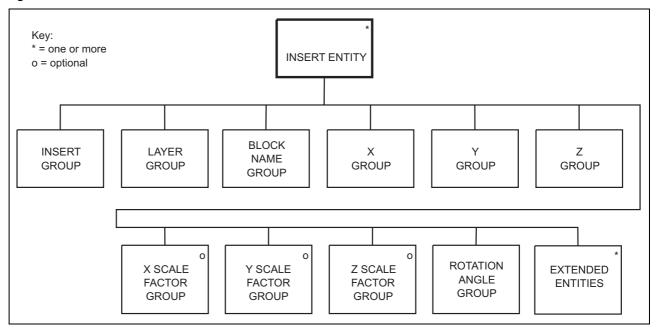




Figure 9.15: Level 3

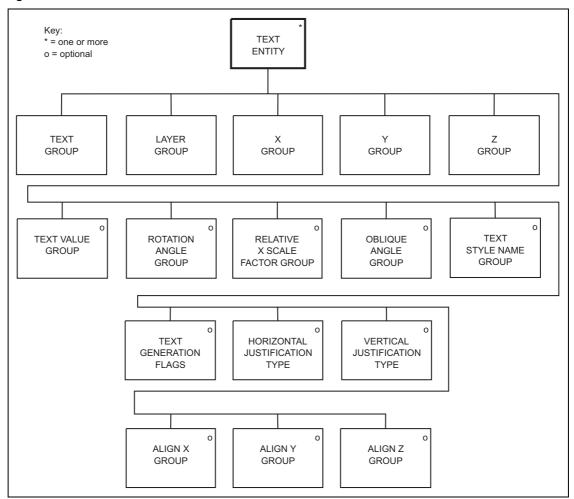




Figure 9.16: Level 3

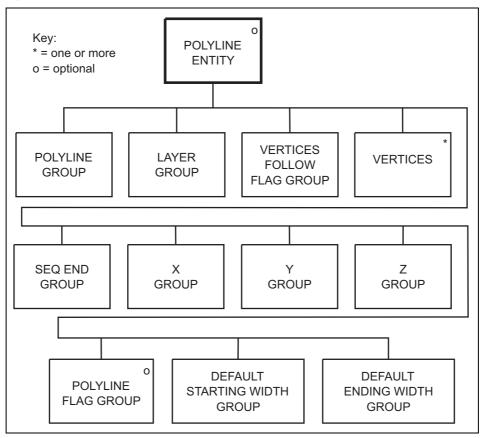
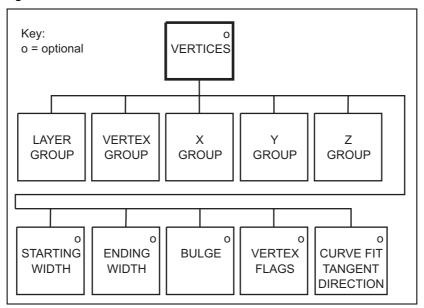




Figure 9.17: Level 4



End of file group

This group will end with DXF EOF (end of file) group.

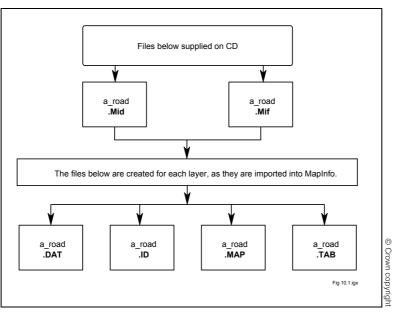


Chapter 10 An overview of Strategi in Mid/Mif

Strategi is available in Mid/Mif

The transfer format is as defined by the MapInfo Professional User's Guide:

'Mif Export – MapInfo Interchange Format (MIF) is an ASCII file format that can fully describe a MapInfo database. Both graphic and tabular data are exported into MIF files. The graphic data is in a file with a .mif extension, and the tabular data is in a file with a .mid extension. MIF files can be translated into other formats with other programs.'



An overview of the data structure of a Strategi file in Mid/Mif is shown below.

Once this is done, it is ready for use (the above example is for the A road layer).



Structure of Strategi in MapInfo

Strategi has a limited link and node data structure: within this structure a feature may be a name, a point or a line (or series of lines forming a coherent unit). Each feature is free-standing; that is, its topological relationship to any other feature is not expressed in the data.

Features are classified by type and each type is placed in a separate TAB layer.

Line features

A feature is a subjective entity; that is, so long as the constituent lines are the same description (layer), a feature need not fully describe a logical piece of detail.

The extent of a feature is determined by digitising conventions and does not always coincide with the topology. Each linear feature is composed of a string of XY coordinate pairs implicitly joined by straight lines.

The colour and line weights for the layers are defined by the parameter file shown in appendix D.

Area features

Area features are polygons with attributes added.

Names features

Names features are treated as free-standing text data. There is no explicit relationship (in the data) between a text feature and the point or line feature to which it belongs.

Ordnance Survey distinguishes between layer name types – for example, place names and station names – by placing each name type in a separate layer.



Text has an anchor position, expressed as a single coordinate pair held as X and Y offsets from the map origin (south-west corner). If there are any double- or treble- banked names they will be treated as two or three separate features. Anchor points at the bottom left hand corner and digitising positions define the text string content. Text is oriented, that is, it may run from west to east across the map, or it may be plotted at some angle measured anticlockwise from grid east.

Drawing content and format

Coordinate system

The coordinate system is National Grid (NG).

The NG coordinates are to a resolution of 0.01 metre. This is the resolution of the source data.

Layer names

MapInfo supports long filenames. This allows you to use up to 260 characters when naming your file. In addition, any one name within your directory path can be up to 255 characters. You can insert spaces in the filename and long filenames can have more than one "." in them. When using more than one ".", you must remember to type in the file extension in order to save the file correctly. For example, you can name a table as follows: \\spam\for.lunch.today.and.every day.dbf

Layer names were created and set when the original NTF data was translated (number of layers = 26). The Strategi Import Parameters in the translator highlights a feature code and allocates it to a layer. The logic behind which layer feature codes are allocated is due to the relationship of features.

Neatline

No neatline.

Grid

No grid.



Grid values

No grid values.

Important information

Certain feature codes that are used and defined in NTF, are not required or used in MapInfo. Some examples of this are: 5494: Foreshore – sand inner limit, 5250: Lake/other inland water outer limit.

Other feature codes that are not used: 5120, 5121, 5495, 5122, 5123, 5490, 5251, 5492, 5421, 5420, 5493, 5423, 5422, 5491, 5611 and 5610.

See appendix D, which provides details of feature codes.



Chapter 11 An overview of Strategi in ESRI shapefile

ESRI® shapefiles are a simple, non-topological format for storing the geometric location and attribute information of geographic features. A shapefile is one of the spatial data formats that you can work with in ArcView GIS.

The shapefile format defines the geometry and attributes of geographically-referenced features in as many as five files with specific file extensions that should be stored in the same project workspace. They are:

.shp – the file that stores the feature geometry.

.shx - the file that stores the index of the feature geometry.

.dbf – the dBASE file that stores the attribute information of features. When a shapefile is added as a theme to a view, this file is displayed as a feature table.

.sbn and .sbx – the files that store the spatial index of the features. These two files may not exist until you perform theme on theme selection, spatial join, or create an index on a theme's shape field. If you have write access to the source data directory, the index files will be persistent and remain after your ArcView session is complete. If you do not have write access to the source data directory, they will be removed when you close the project or exit ArcView.

.ain and .aih – the files that store the attribute index of the active fields in a table or a theme's attribute table. These two files may not exist until you perform Link on the tables. If you have write access to the source data directory, the index files will be persistent and remain after your ArcView session is complete. If you do not have write access to the source data directory, they will be removed when you close the project or exit ArcView.

The native shapefile format used by ArcView GIS does not support text, thus any text files converted into shapefile format will become a coverage of points. In order to display cartographic text in ArcView (including orientated text), it is necessary to translate the data into ArcInfo[®] Interchange Format (E00), and then use the Import 71 utility (supplied with ArcView) to convert the text data into an ARC coverage.

ArcView will display shapefiles (and ARC coverages) with a random point/line/region/text style each time they are opened. ArcView legend files can therefore be created to enable the data to be displayed with the same symbology whenever it is displayed. When using a legend file it is possible to display the features in a theme based on one of the theme's attributes (this essentially creates a thematic or unique values map). In a unique values map, a different colour is used to symbolise each value in an attribute.



Strategi user guide chapter 11 v6.0 3/2003 © crown copyright Page 137 Please see the table below for an overview of how the different features in Strategi are displayed (all themes using unique value legends will be displayed according to their feature code attribute).

In order for the legend files to work, they must have the same filename as the shapefiles to which they correspond, for example, 'motorways.shp' must have a legend file called 'motorways.avl'.

Structure as MID/MIF: see chapter 10.

Drawing content and format as MID/MIF: also see chapter 10.

Symbology table

Feature code	Description	Symbol	Legend
FC5006	NPR Destination Town Graphic Text	Unique	OTHERTEXT_T
FC5016	Other Graphic Text	Unique	OTHERTEXT_T
FC5020	Water Feature Graphic Text	Unique	OTHERTEXT_T
FC5025	PRD City Graphic Text	Unique	OTHERTEXT_T
FC5026	NPR Destination City Graphic Text	Unique	OTHERTEXT_T
FC5031	Motorway Number Graphic Text	Unique	TRANSTEXT_T
FC5032	Primary Route Number Graphic Text	Unique	TRANSTEXT_T
FC5033	A Road Number Graphic Text	Unique	TRANSTEXT_T
FC5034	B Road Number Graphic Text	Unique	TRANSTEXT_T
FC5036	Road Distance (Motorway) Graphic Text	Unique	TRANSTEXT_T
FC5037	Road Distance (Primary & A) Graphic Text	Unique	TRANSTEXT_T
FC5038	Toll Graphic Text	Unique	TRANSTEXT_T
FC5039	Ferry Annotation Graphic Text	Unique	TRANSTEXT_T
FC5040	NPR Village Graphic Text	Unique	OTHERTEXT_T



Feature code	Description	Symbol	Legend
FC5041	PRD Town Graphic Text	Unique	OTHERTEXT_T
FC5042	Mway Junc No (Full Access) Graphic Text	Unique	TRANSTEXT_T
FC5043	Mway Junc No (Ltd Access) Graphic Text	Unique	TRANSTEXT_T
FC5044	Tourist Feature Graphic Text	Unique	OTHERTEXT_T
FC5045	Long Distance Footpath Graphic Text	Unique	OTHERTEXT_T
FC5046	National Park/Forest Park Graphic Text	Unique	OTHERTEXT_T
FC5049	PRD Village Graphic Text	Unique	OTHERTEXT_T
FC5060	Geographical Area Graphic Text	Unique	OTHERTEXT_T
FC5061	Large Hills and Ranges Graphic Text	Unique	OTHERTEXT_T
FC5062	Hills, Islands and Rocks Graphic Text	Unique	OTHERTEXT_T
FC5081	Roman Antiquity Graphic Text	Unique	OTHERTEXT_T
FC5082	Non-Roman Antiquities Graphic Text	Unique	OTHERTEXT_T
FC5090	Spot Height Value Graphic Text	Unique	OTHERTEXT_T
FC5107	Road Distance Marker (Primary & A)	Unique	TRANSPT_P
FC5108	Road Distance Marker (Motorway)	Unique	TRANSPT_P
FC5109	Dual Junction Graphic Text Divider Line	Single	TRANSTEXT_P
FC5110	Coastline	Single	COASTLINE_L
FC5115	Sea Seed below Mean High Water	Single	SEEDS_P
FC5120	Foreshore (Sand, outer limit)	Unique	FORESHORE_A
FC5121	Foreshore (Sand) Seed	Single	FORESHORE_P
FC5122	Foreshore (Other, outer limit)	Unique	FORESHORE_A
FC5123	Foreshore (Other) Seed	Single	FORESHORE_P



Feature code	Description	Symbol	Legend
FC5140	Lighthouse (in use)	Unique	WATERFT_P
FC5141	Lightship	Unique	WATERFT_P
FC5142	Lighthouse (disused)	Unique	WATERFT_P
FC5200	Unspecified Node	Single	SEEDS_P
FC5211	River (Primary), Source	Single	RIVER_L
FC5212	River (Primary), Middle	Single	RIVER_L
FC5213	River (Primary), Lower	Single	RIVER_L
FC5221	River (Secondary), Source	Single	RIVER_L
FC5222	River (Secondary), Middle	Single	RIVER_L
FC5230	River (Other and Drains)	Single	RIVER_L
FC5240	Canal	Single	RIVER_L
FC5241	Canal Tunnel	Single	RIVER_L
FC5242	Canal (Over)	Single	RIVER_L
FC5243	Canal Tunnel (end symbol)	Single	RIVER_P
FC5250	Inland Water (outer limit)	Single	LAKES_A
FC5251	Inland Water Seed	Single	LAKES_P
FC5300	Motorway (U/C)	Single	MOTORWAY_L
FC5301	Motorway (U/C, over)	Single	MOTORWAY_L
FC5302	Primary Route, D/C (U/C)	Single	PRIMARYROAD_L
FC5303	Primary Route, D/C (U/C, over)	Single	PRIMARYROAD_L
FC5304	Primary Route, S/C (U/C)	Single	PRIMARYROAD_L
FC5305	Primary Route, S/C (U/C, over)	Single	PRIMARYROAD_L



Feature code	Description	Symbol	Legend
FC5306	A Road, D/C (U/C)	Single	AROAD_L
FC5307	A Road, D/C (U/C, over)	Single	AROAD_L
FC5308	A Road, S/C (U/C)	Single	AROAD_L
FC5309	A Road, S/C (U/C, over)	Single	AROAD_L
FC5310	Motorway	Single	MOTORWAY_L
FC5311	Motorway, Planned	Single	MOTORWAY_L
FC5312	Motorway (over)	Single	MOTORWAY_L
FC5313	Motorway Tunnel	Single	MOTORWAY_L
FC5314	Road Tunnel (end symbol)	Unique	TRANSPT_P
FC5320	Primary Route, D/C	Single	PRIMARYROAD_L
FC5321	Primary Route, D/C Planned	Single	PRIMARYROAD_L
FC5322	Primary Route, D/C (over)	Single	PRIMARYROAD_L
FC5323	Primary Route, S/C	Single	PRIMARYROAD_L
FC5324	Primary Route, S/C Planned	Single	PRIMARYROAD_L
FC5325	Primary Route, S/C (over)	Single	PRIMARYROAD_L
FC5326	Primary Route, Narrow	Single	PRIMARYROAD_L
FC5327	Primary Route, Narrow (over)	Single	PRIMARYROAD_L
FC5330	A Road, D/C	Single	AROAD_L
FC5331	A Road, D/C Planned	Single	AROAD_L
FC5332	A Road, D/C (over)	Single	AROAD_L
FC5333	A Road, S/C	Single	AROAD_L
FC5334	A Road, S/C Planned	Single	AROAD_L



Feature code	Description	Symbol	Legend
FC5335	A Road, S/C (over)	Single	AROAD_L
FC5336	A Road, Narrow	Single	AROAD_L
FC5337	A Road, Narrow (over)	Single	AROAD_L
FC5340	B Road, D/C	Single	BROAD_L
FC5342	B Road, D/C (over)	Single	BROAD_L
FC5343	B Road, S/C	Single	BROAD_L
FC5345	B Road, S/C (over)	Single	BROAD_L
FC5346	B Road, Narrow	Single	BROAD_L
FC5347	B Road, Narrow (over)	Single	BROAD_L
FC5350	Minor Road over 4 metres wide	Single	MINORROAD_L
FC5351	Minor Road over 4 metres wide (over)	Single	MINORROAD_L
FC5353	Minor Road over 4 metres wide Tunnel	Single	MINORROAD_L
FC5355	Roundabout (Primary Route, D/C)	Unique	TRANSPT_P
FC5356	Roundabout (A Road, D/C)	Unique	TRANSPT_P
FC5357	Roundabout (B Road, D/C)	Unique	TRANSPT_P
FC5358	A Road Tunnel	Single	AROAD_L
FC5359	B Road Tunnel	Single	BROAD_L
FC5360	Service Station (Full Access)	Unique	TRANSPT_P
FC5361	Service Station (Limited Access)	Unique	TRANSPT_P
FC5370	Motorway Junction (Full Access)	Unique	TRANSPT_P
FC5371	Motorway Junction (Limited Access)	Unique	TRANSPT_P
FC5372	Motorway Junction (U/C)	Unique	TRANSPT_P



Feature code	Description	Symbol	Legend
FC5373	Primary Route Tunnel	Single	PRIMARYROAD_L
FC5374	Roundabout (Minor Road over 4 metres wide)	Unique	TRANSPT_P
FC5375	Roundabout (Primary Route, S/C)	Unique	TRANSPT_P
FC5376	Roundabout (A Road, S/C)	Unique	TRANSPT_P
FC5377	Roundabout (B Road, S/C)	Unique	TRANSPT_P
FC5378	Multilevel Junction (U/C)	Unique	TRANSPT_P
FC5379	Multilevel Junction (full access)	Unique	TRANSPT_P
FC5380	Gradient 1 in 7 or steeper	Unique	TRANSPT_P
FC5381	Roundabout (U/C)	Unique	TRANSPT_P
FC5382	Toll Bar (all roads)	Unique	TRANSPT_P
FC5384	Other Track or Road	Single	MINORROAD_L
FC5385	Other Track or Road (over)	Single	MINORROAD_L
FC5389	Multilevel junction – limited access	Unique	TRANSPT_P
FC5390	Vehicular Ferry Route	Single	FERRY_L
FC5392	Service Station (non 24 hour – primary A roads only)	Unique	TRANSPT_P
FC5393	Ferry Route Link	Single	FERRY_L
FC5397	100 km Accentuated Grid Line	Single	GRID_L
FC5398	10 km Grid Line	Single	GRID_L
FC5403	Dead-end Road gen under 4m wide	Single	MINORROAD_L
FC5404	Dead-end Road gen under 4m wide (over)	Single	MINORROAD_L
FC5405	Minor Road under 4 metres wide	Single	MINORROAD_L
FC5406	Minor Road under 4 metres wide (over)	Single	MINORROAD_L



Feature code	Description	Symbol	Legend
FC5407	Minor Road under 4 metres wide Tunnel	Single	MINORROAD_L
FC5408	Roundabout (Minor Road under 4m wide)	Unique	TRANSPT_P
FC5413	Town Attribute Point	Unique	SETTLEMENT_P
FC5416	Village Attribute Point		SETTLEMENT_P
FC5419	Landmark Attribute Point		
FC5420	Large Urban Area (outer limit)	Single	URBAN_A
FC5421	Large Urban Area Seed	Single	URBAN_P
FC5422	Small Urban Area (outer limit)	Single	URBAN_A
FC5423	Small Urban Area Seed	Single	URBAN_P
FC5427	C5427 City Attribute Point		SETTLEMENT_P
FC5490	Inland Water (inner limit)		
FC5491	Wood/Forest (inner limit)		
FC5492	Large Urban Area (inner limit)		
FC5493	Small Urban Area (inner limit)		
FC5494	Foreshore (Sand, inner limit)		
FC5495	Foreshore (Other, inner limit)		
FC5510	Railway, Standard Gauge	Single	RAILWAY_L
FC5511	Railway, Standard Gauge (over)	Single	RAILWAY_L
FC5512	Railway, Narrow Gauge	Single	RAILWAY_L
FC5513	Railway, Narrow Gauge (over)	Single	RAILWAY_L
FC5514	Railway Tunnel	Single	RAILWAY_L
FC5515	Railway Tunnel (end symbol)	Single	RAILWAY_P



Feature code	Description	Symbol	Legend
FC5519	Railway, Standard Gauge (U/C)	Single	RAILWAY_L
FC5520	Railway Station	Unique	TRANSPT_P
FC5521	Rapid Transit Station	Unique	TRANSPT_P
FC5522	C5522 Rapid Transit Line		RAILWAY_L
FC5523	Rapid Transit Line (over)	Single	RAILWAY_L
FC5524	Rapid Transit Tunnel	Single	RAILWAY_L
FC5525	Rapid Transit Line (U/C)	Single	RAILWAY_L
FC5530	Level Crossing on Classified Road	Unique	TRANSPT_P
FC5531	Level Crossing on Unclassified Road	Unique	TRANSPT_P
FC5610	Wood/Forest (outer limit)	Single	WOODLAND_A
FC5611	Wood/Forest Seed	Single	WOODLAND_P
FC5612	Marsh	Unique	WATERFT_P
FC5620	FC5620 Geographic Area Attribute Point		LANDUSE_P
FC5621	Island Area Attribute Point	Unique	LANDUSE_P
FC5710	National Boundary	Unique	ADMIN_L
FC5715	National Primary Attribute Point	Single	ADMIN_P
FC5720	County Boundary	Unique	ADMIN_L
FC5721	County Name Graphic Text	Single	ADMINTEXT_T
FC5725	County Primary Attribute Point	Single	ADMIN_P
FC5730	District Boundary	Unique	ADMIN_L
FC5731	District Name Graphic Text	Single	ADMINTEXT_T
FC5733	District Primary Attribute Point	Single	ADMIN_P



Feature code	Description	Symbol	Legend
FC5734	Administrative Detached Attribute Point	Single	ADMIN_P
FC5740	Unitary Boundary	Unique	ADMIN_L
FC5741	Unitary Name Graphic Text	Single	ADMINTEXT_T
FC5744	Unitary Primary Attribute Point	Single	ADMIN_P
FC5750	Associated Area Boundary		ADMIN_L
FC5805	Camping and Caravanning Combined Site	Unique	TOURIST_P *
FC5806	Park and Ride	Unique	TOURIST_P *
FC5810	Roman Road	Single	LANDUSE_L
FC5812	Antiquity Line Detail (dyke, wall and so on)		
FC5815	FC5815 Hill Fort		LANDUSE_P
FC5816	C5816 Battlefield		LANDUSE_P
FC5820	C5820 National Park/Forest Park		NATPARK_A
FC5821	C5821 National Park/Forest Park Attrib Point		NATPARK_P
FC5825	C5825 Long Distance Footpath		MINORROAD_L
FC5835	Television, Radio Mast or Tower	Unique	LANDUSE_P
FC5837	Telephone Dot	Unique	TOURIST_P *
FC5838	Landmark/Antiquity dot		
FC5839	Airport Non Sch with Perm cust facility	Single	AIRPORT_P
FC5840	Airport Sch without cust facility	Single	AIRPORT_P
FC5841	Airport Sch with Perm cust facility	Single	AIRPORT_P
FC5843	Wind Powered Generator	Unique	LANDUSE_P
FC5844	Windmill	Unique	LANDUSE_P



Feature code	Description	Symbol	Legend
FC5845	Heliport	Single	AIRPORT_P
FC5847	Public Telephone	Unique	TOURIST_P *
FC5849	Motoring Organisation Telephone	Unique	TOURIST_P *
FC5851	51 Theme Park (open to the public)		TOURIST_P *
FC5860	Abbey, Cath, Priory (open to the public)	Unique	TOURIST_P *
FC5861	Camp Site	Unique	TOURIST_P *
FC5862	Caravan Site	Unique	TOURIST_P *
FC5863	Golf Course	Unique	TOURIST_P *
FC5864	Museum (open to the public)	Unique	TOURIST_P *
FC5865	Picnic Site	Unique	TOURIST_P *
FC5866	FC5866 Tourist Info Centre (open all year)		TOURIST_P *
FC5867	C5867 Country Park (open to the public)		TOURIST_P *
FC5868	C5868 Youth Hostel		TOURIST_P *
FC5869	C5869 Nature or Forest Trail		TOURIST_P *
FC5870	Zoo (open to the public)	Unique	TOURIST_P *
FC5871	Preserved Railway	Unique	TOURIST_P *
FC5873	Craft Centre (open to the public)	Unique	TOURIST_P *
FC5874	Wildlife Centre (open to the public)	Unique	TOURIST_P *
FC5875	Aquarium (open to the public)	Unique	TOURIST_P *
FC5876	Cave (open to the public)	Unique	TOURIST_P *
FC5877	Castle (open to the public)	Unique	TOURIST_P *
FC5878	Historic House (open to the public)	Unique	TOURIST_P *



Feature code	Description	Symbol	Legend
FC5879	Motor Racing Circuit	Unique	TOURIST_P *
FC5880	Nature Reserve	Unique	TOURIST_P *
FC5881	FC5881 Viewpoint (Limited)		TOURIST_P *
FC5882	Viewpoint (360 degrees)	Unique	TOURIST_P *
FC5883	Other Tourist Attract (open to the pub)	Unique	TOURIST_P *
FC5884	Ski Slope	Unique	TOURIST_P *
FC5885	Racecourse	Unique	TOURIST_P *
FC5886 Garden (open to the public)		Unique	TOURIST_P *
FC5887	Ferry Boat	Unique	TOURIST_P *
FC5888	Ferry Hovercraft	Unique	TOURIST_P *
FC5889	Tourist Info Centre (seasonal)	Unique	TOURIST_P *
FC5890	Ferry Box Outline	Single	TRANSTEXT_L
FC5892	Ferry Catamaran	Unique	TOURIST_P *
FC5901	Spot Height Dot	Single	SEEDS_P

* These legend files require the additional True Type Font '25000_PointSyms.ttf' (this file will have to be copied to the fonts folder on the hard drive of your PC workstation in order to open and display the symbols correctly).



Appendix A Glossary

The following is a list of technical terms used in this user guide, together with a fuller definition.

absolute accuracy

A measure which indicates how closely the coordinates of a point in Ordnance Survey map data agree with the true National Grid coordinates of the same point on the ground.

As the true position can never be known exactly, the statistic is quoted relative to the best known position determined by precise survey methods.

absolute coordinates

A coordinate pair or triplet measured directly from the origin of the coordinate system in which it lies and not to any other point in the system.

accuracy

The closeness of the results of observations, computations or estimates to the true values or the values accepted as being true. Accuracy relates to the exactness of the result, and is a measure of the exactness of the operation by which the result is obtained.

administrative area

A term used by Ordnance Survey to refer to all public administrative areas, specifically, local government management and electoral areas.

area

A spatial extent defined by circumscribing lines that form a closed perimeter that does not intersect itself.

area seed

A point within an area that can be used to carry the attributes of the whole area, for example, ownership, address and use type.

ASCII (American Standard Code for Information Interchange)

It is a 7-bit code for encoding a standard character set.

attribute

An attribute is a property of an entity, usually used to refer to a non-spatial qualification of a spatially referenced entity. For example, a descriptive code indicating what an entity represents or how it should be portrayed.



attribute class

A specific group of attributes, for example, those describing measure, serviceability, structure or composition.

attribute code

An alphanumeric identifier for an attribute type.

attribute value

A specific quality or quantity assigned to an attribute.

bearing

Bearings are angles measured against the National Grid in degrees. They are measured clockwise from grid north.

block

A DXF term used to describe annotated or grouped lines, for example, defined symbols in Land-Line®.

boundary

A boundary is the limit of a predefined and established area whose limit is determined by one or more lines, for example, county area boundary and reservoir boundary.

byte

A unit of computer storage, of binary data usually comprising 8 bits, equivalent to a character. Hence, megabyte (one million bytes) and gigabyte (one thousand million bytes).

cartography

The organisation and communication of geographically-related information in either graphic or digital form. It can include all stages from data acquisition to presentation and use.

CD-ROM

A data storage medium. A 12 cm disc similar to an audio CD.

character

A distinctive mark; an inscribed letter; one of a set of writing-symbols.

coding

Allocation of a feature code to a feature being created from constituent construction data (points and/or segments); with optional linking to an existing feature of the same feature code.



continuation mark

A logical record may contain more data than can be held in a single physical record. The physical record contains a continuation mark (the penultimate character of the record in NTF) to indicate whether more data is to be found in a continuation record.

continuation record

A specific NTF term. A continuation record is used where space does not allow one logical record to be contained wholly within one physical record.

conventional archive

Map information stored in non-digital form, for example, on paper. The conventional archive exists in a very wide range of formats that reflect differences in the methods used to gather the information, differences in the product items that are produced from the archival information and also differences in production techniques that have been adopted over the years.

coordinate pair

An X and Y value measured with reference to Cartesian axes. In mapping a coordinate pair normally consists of an easting and a northing.

copyright

Copyright is a legal property right that enables the creator of an original work to protect it from unauthorised use. Through the *Copyright, Designs and Patents Act 1988*, Crown copyright continues to subsist in all Ordnance Survey products until the end of the period of 50 years from the end of the year in which they were published, and in the case of digital data from the end of the year in which it was extracted from the Ordnance Survey database. Crown copyright is vested in The Controller of Her Majesty's Stationery Office, who has delegated powers to the Director General, Ordnance Survey for the administration of copyright in publications and data, including the determination of rules and terms under which permission for their reproduction is given.

currency

An expression of the up-to-dateness of data.

data

A representation of facts, concepts or instructions in a formalised manner suitable for communication, interpretation or processing.



data capture

The encoding of data. In the context of digital mapping this includes map digitising, direct recording by electronic survey instruments and the encoding of text and attributes by whatever means.

data format

A specification that defines the order in which data is stored or a description of the way data is held in a file or record.

data point

A coordinate pair that defines the position of a point feature, or one of a series of coordinate pairs that defines a line feature.

data quality

Attributes of a dataset that define its suitability for a particular purpose, for example, completeness, positional accuracy, currency, logical structure and so on.

data structure

The defined logical arrangement of data as used by a system for data management; a representation of a data model in computer form.

data transfer medium

This is the means by which computer files are transferred from one computer to another. Transfer media may be subdivided into communications media and physical media.

data type

This defines the structure of a data item. This in turn determines the range of values it can take and the range of operations that can be applied to it. Integer, real and character string are examples of data type. Some modern programming languages allow user-defined types.

database

An organised, integrated collection of data stored so as to be capable of use by relevant applications with the data being accessed by different logical paths. Theoretically it is application-independent, but in reality it is rarely so.

dataset

An identifiable collection of related data.

derived map

A map that has been produced by reference to other source data, rather than directly from a survey.



detached part

A term applying to a part of a local government or parliamentary area that is completely surrounded by other local government or parliamentary areas, and is not connected to the parent area by direct access on the ground.

digital

Data that is expressed as numbers (digits) in computer-readable form is said to be digital.

digital archive

Archival map data stored in digital format.

digital map

A term used by Ordnance Survey to describe a particular tile of digital map data.

digital map data

The digital data required to represent a map. The data includes not only map detail but also feature header data, map header data and management data.

distinctive name

A name given to a feature or place to distinguish it from other features or places of a similar nature, for example, River Thames, Park Lane Methodist Church, Leeds or New Forest.

DXF (Data Exchange Format)

A proprietary data format, devised by Autodesk Ltd, by which digital drawings may be transferred between users of CAD systems. DXF has become an industry standard data format and is an option for the transfer of Ordnance Survey Land-Line.

eastings

See rectangular coordinates.

EBCDIC (extended binary coded decimal interchange code)

An 8-bit character encoding scheme.

edgematch

The process of ensuring that data along the adjacent edges of map sheets, or some other unit of storage, matches in both positional and attribute terms.



edit

The process of validating and correcting errors in digital map data. See also update.

entity

Something about which data is stored in a databank or database, for example, building or tree. The data may consist of relationships, attributes, positional and shape information and so on. Often synonymous with feature.

extent of the realm (EOR)

The external bounding lines of Land-Line data is the extent of the realm. The *Territorial Waters Jurisdiction Act* 1878 and the *Territorial Waters Order in Council* 1964 confirm that the extent of the realm of Great Britain as used by Ordnance Survey is properly shown to the limit of mean low water (mean low water springs in Scotland) for the time being (except where extended by parliament).

feature

An item of detail within a digital map that can be represented by a point, symbol, text or line.

feature classification record

A specific, named NTF record that lists the feature codes in use in the current database.

feature code (FC)

A numeric attribute used in digital map data to describe each feature in terms either of the object surveyed or its representation on the map (or both). A feature code is equivalent to a layer in DXF.

feature identifier

A unique code to identify an individual feature.

field

A specified part of a record containing a unit of data, such as the date of digitising. The unit of data may be a data element or a data item. In NTF a field is a subdivision of a physical record. Every field has a name and a predefined interpretation.

font

The style of text character used by a printer or plotter.

footnotes

Supplementary or explanatory notes pertaining to a map sheet, which are normally included below the southern neatline of a printed map and supplied with DXF data.



foreshore

The foreshore is taken to be the area of land between mean high water (MHW), or mean high water springs (MHWS) in Scotland, and the extent of the realm (EOR).

format

The specified arrangement of data. For example, the layout of a printed document, the arrangement of the parts of a computer instruction, the arrangement of data in a record.

free end

The end of a line feature that does not intersect or connect with any other line feature, that is, the point defining the free end does not share a coordinate pair with any other feature.

geographical information system (GIS)

A system for capturing, storing, checking, integrating, analysing and displaying data that is spatially referenced to the Earth. This is normally considered to involve a spatially referenced computer database and appropriate applications software.

geographical coordinates

These are coordinates, usually expressed as latitudes and longitudes, which define position on the Earth's surface.

geometric data

Data about position within an absolute or relative coordinate system.

geometric structure

The relationships, implied or explicit, between the points and lines and text forming the dataset and representing the real world.

Global Positioning System (GPS)

A system of coordinating a ground position in three-dimensions using radio transmissions from a pattern of US defence satellites.

grid

The planimetric frame of reference, for example, the National Grid.

header

See map header.



indicator

See seed or seed point.

junction

A connection between two or more links at a common node. Junctions may be X-junctions or T-junctions.

kilobyte (Kb)

1 024 bytes; a measure of data storage capacity.

line

A series of connected coordinated points forming a simple feature with homogeneous attribution.

line feature

The spatial abstraction of an object in one dimension. Lines may intersect with other lines. They are defined as a series of two or more coordinate pairs and may be curved or straight. Curved lines consist of a series of very short straight line segments. Lines may be concurrent with other lines under certain conditions. As an object abstraction a line has no width.

line segment

A vector connecting two coordinated points.

linear feature

Map feature in the form of a line, for example, a road centreline, that may or may not represent a real-world (extant) feature.

link

Links are the representation of line features. They are made up of one or more consecutive non-intersecting link segments with common attributes between two terminating nodes. Links have no connection with other links except at the start or end, via common (shared) terminating nodes (points). All links contain their terminating coordinates. Links may form the boundaries of polygons and may be shared between polygons.

map

A graphical or digital representation of the landscape including natural and/or man-made features.

map generalisation

The process of reducing the complexity of the detail on a map when reducing the map scale.



map header

Data at the start of the digital map file describing that data. It may contain information on the source and history of the geometric data within the map and the coordinate system in use.

map scale

The ratio between the extent of a feature on the map and its extent on the ground, normally expressed as a representative fraction, for example, 1:1250 scale or 1:50 000 scale.

mean high water/springs (MHW or MHWS)

Depiction of the encroachment of land by tidal waters at mean highest levels - spring tides in Scotland.

mean low water/springs (MLW or MLWS)

Depiction of limits of tidal waters at mean lowest ebb - spring tides in Scotland.

megabyte (Mb)

1 048 576 bytes, a measure of data storage capacity.

Mid/Mif

Mid is a MapInfo database and Mif is a MapInfo Interchange, which is an ASCII file format and is used for export. Tabular data is held in a file with a '.mid' extension and graphic data is held in a file with a '.mif' extension. Mif files can be translated into other formats and used with other programmes.

name or text feature

The proper name or label of an object (real world) or feature (object abstraction) consisting of one or more text strings. A name position is defined by a coordinate pair.

National Grid

The metric grid on a Transverse Mercator projection used by Ordnance Survey on all post-war mapping to provide an unambiguous spatial reference in Great Britain for any place or entity, whatever the map scale.

neatline

The outer grid lines, forming the boundary of the map sheet.

node

An object representation of a point that either does not form any part of a link (isolated node or polygon seed point); or is the representation of a point at the start or end of a link (terminating node). The position of a node is defined by a single coordinate pair, which is repeated within all links logically connected at that node and/or containing it.



northings

See rectangular coordinates.

NTF (National Transfer Format)

A format designed in 1988 specifically for the transfer of spatial information. Administered by the British Standards Institution (BSI), its present version (2.0) conforms to BS 7567 (see also DXF).

orientation

Orientation of a point or a text feature, measured in degrees anticlockwise from grid east.

origin

The zero point in a system of rectangular Cartesian coordinates.

pecked line

A line drawn on a map as a series of dashes, for example, -----.

physical record

In NTF a physical record may be fixed length (in which case it contains 80 characters) or variable length (which contains up to 80 characters).

point

A zero-dimensional spatial abstraction of an object represented as a coordinate pair.

point and line data structure

A form of vector data structure designed for map production in which all map features are designated as points or lines or text. Point and line data does not carry the topological relationships between features.

point feature

A zero-dimensional spatial abstraction of an object with its position defined by a coordinate pair. Points may also be represented by symbols, which may have attributes such as orientation and size.

polygon

Polygons are representations of areas. A polygon is defined as a closed line or perimeter that completely encloses a contiguous space and is made up of one or more links. At least one node occurs on the perimeter of a polygon where the bounding link completes the enclosure of the area. There may be many nodes connecting the bounding links of a polygon. Links may be shared between polygons. Polygons may wholly contain other polygons; or be contained within other polygons. Each may contain a single isolated node (seed point) that identifies the polygon.



polygon boundary

The link or links that enclose a polygon, projected into the horizontal plane.

polygon point

See representative point.

polygon seed

See seed.

positional accuracy

The degree to which the coordinates define a point's true position in the world, directly related to the spheroid and/or projection on which the coordinates system is based.

precision

The exactness with which a value is expressed, whether the value be right or wrong.

record

A set of related data fields grouped for processing.

recording format

The logical and/or physical levels of the protocol governing the laying down of data on the physical transfer medium.

rectangular coordinates

Also known as x-y coordinates and as eastings and northings. These are two-dimensional coordinates that measure the position of any point relative to an arbitrary origin on a plane surface, for example, a map projection, a digitising table or a VDU screen.

relative accuracy

Relative accuracy compares the distance between features measured on the ground to the corresponding information contained in the map data.

When measuring between data points represented on the map it is worth noting that some distortion may occur due to the materials and process used to produce the map.

relative coordinates

A coordinate pair or triplet measured relative to another point in the coordinate system in which it lies, rather than from the origin. (See also absolute coordinates.)



representative point

A point within a polygon that can be used to carry the attributes of the whole polygon. For example, owner or land use type. Also called area seed, peg point, point label, polygon point, polygon seed.

resolution

A measure of the ability to detect quantities. High resolution implies a high degree of discrimination but has no implication as to accuracy. For example, in a collection of data in which the coordinates are rounded to the nearest metre, resolution will be 1 metre, but the accuracy may be ± 5 metres or worse.

seed

A seed is a digitised point within an area, often a defined polygon, for example, a lake or woodland; but not always, for example, a geographical seed such as the South Downs. (See also representative point.)

seed point

A coordinated point within an area to which alphanumeric information may be attached.

segment

A link or line defined by two consecutive coordinates in a line string.

shapefile or '.shp'

ESRI shapefiles are a simple, non-topological format for storing the geometric location and attribute information of geographic features. A shapefile is one of the spatial data formats that you can work with in ArcView GIS.

source scale

The scale of the source information from which the map was digitised, that is, the scale of survey for a basic-scale map, or the scale of the source map for a derived map.

structure

See data structure.

structured data

Data within which collections of features (of any type) form objects. Topographically structured data also contains topological information defining the relationships between features and objects.

structured node

The topological expression of any point, whether isolated or at the end of a link.



symbol feature

A feature represented by a graphical sign with a specific meaning, for example, a triangulation pillar or a bench mark.

terminator

A character, or character string, or field or record used to signal the end of a record or section or volume or database.

text coordinates

Each text feature has a start-of-text coordinate that is digitised.

text feature

A free-standing text string in the digital data describing a feature, or particular instance of a feature, for example, Factory or ACACIA AVENUE.

text height

The height at which a text string is plotted and/or displayed. This information is included in the feature header of the text feature.

text position

See text coordinates. Also known as original digitised position.

text string

The set of characters to be plotted as a text feature; it is indivisible in the data.

topographic database

A database in which data relating to the physical features and boundaries on the Earth's surface is held.

topography

Topography is the study of the physical features of the earth. A topographic map's principal purpose is to portray and identify the features of the earth.

transfer format

The format used to transfer data consistently between computer systems. In general usage this can refer not only to the organisation of data but also to the associated information, such as attribute codes, which are required in order to successfully complete the transfer.

transfer medium

The physical medium on which digital data is transferred from one computer system to another, for example, CD-ROM.



transfer set

A specific NTF term for the data, together with its supporting information, which the customer receives.

update

The process of adding to and revising existing digital map data to take account of change.

vector

A straight line joining two data points.

vector data

Positional data in the form of coordinates of the ends of line segments, points, text positions and so on.

volume

A physical unit of the transfer medium, that is, a single disk, a single DAT, a single CD-ROM and so on.



Appendix B Text classifications

Font identity	Font description
0001	Helvetica
0002	Helvetica Bold
0003	Helvetica Narrow
0004	Helvetica Light
0005	Helvetica Oblique
0006	Helvetica Narrow Oblique
0007	Helvetica Bold Oblique
0008	Helvetica Narrow Bold
0009	Zapf Chancery Bold

The above apply only to NTF; text for DXF is STANDARD.



Appendix C Product and service performance report form

Ordnance Survey welcomes feedback from its customers about Strategi.

If you would like to share your thoughts with us, please print a copy and when completed post it to the address below.

Your name:	. Phone:
Organisation:	. Fax:
Address:	. Email:
Postcode:	

Please record your comments or feedback in the space below.

We will acknowledge receipt of your form within 3 working days and provide you with a full reply or a status report within 21 working days.

If you are posting this form, please send it to:

Digital Information Team, Room C454, Ordnance Survey, Romsey Road, SOUTHAMPTON, SO16 4GU.



Appendix D Strategi: (MapInfo) Mid/Mif layers

This section contains a list of all the valid features used within Strategi. The list contains a description of each feature code, feature name, feature type and a list of the style information required to create an output. Each feature layer then contains other information as attributes.

Important information

Certain feature codes that are used and defined in NTF are not required or used in MapInfo.

Some examples of this are: 5494: Foreshore - sand inner limit, 5250: Lake/other inland water outer limit.

Other feature codes that are not used: 5120, 5121, 5495, 5122, 5123, 5490, 5251, 5492, 5421, 5420, 5493, 5423, 5422, 5491, 5611 and 5610.

File	Description	Feature code
1	motorway	5310, 5312, 5300, 5301, 5311, 5313.
2	primy_rd	5320, 5322, 5302, 5303, 5321, 5323, 5325, 5304, 5305, 5324, 5326, 5327, 5373, 5389, 5392.
3	a_road	5330, 5332, 5306, 5307, 5331, 5333, 5335, 5308, 5309, 5334, 5336, 5337, 5358, 5389, 5392.
4	b_road	5340, 5342, 5343, 5345, 5346, 5347, 5349, 5389.
5	minor_rd	5350, 5351, 5353, 5405, 5406, 5407, 5403, 5404, 5384, 5385, 5825, 5389.
6	ferry	5390, 5393.
7	trans_pt	5370, 5371, 5372, 5379, 5378, 5355, 5375, 5360, 5361, 5356, 5376, 5357, 5377.
	trans_pt	5374, 5408, 5381, 5380, 5314, 5382, 5520, 5521, 5530, 5531, 5108, 5107.
	trans_pt	5363, 5365, 5364.
8	railway	5510, 5511, 5512, 5513, 5514, 5515, 5519, 5522, 5523, 5524, 5525.
9	coast	5110.
10	foreshor	5120, 5122.



File	Description	Feature code
11	rivers	5211, 5212, 5213, 5221, 5222, 5230, 5240, 5242, 5241, 5243.
12	lakes	5250.
13	water_ft	5140, 5142, 5141, 5612.
14	woodland	5610.
15	urban	5420, 5422.
16	nat_park	5820, 5821.
17	settlmnt	5427, 5413, 5416, 5419, 5443, 5446, 5448, 5447.
18	airport	5839, 5840, 5841, 5845.
19	land_use	5621, 5620, 5810, 5812, 5815, 5816, 5835, 5843, 5844.
20	admin	5710, 5715, 5720, 5725, 5740, 5744, 5730, 5733, 5750, 5734.
21	gridline	5397, 5398.
22	seeds	5115, 5901, 5200.
23	tourist	5838, 5837, 5860, 5875, 5805, 5861, 5862, 5877, 5876, 5867, 5873, 5887, 5892.
	tourist	5888, 5886, 5863, 5878, 5879, 5864, 5869, 5880, 5883, 5806, 5865, 5871, 5885.
	tourist	5884, 5849, 5847, 5851, 5866, 5889, 5882, 5881, 5874, 5868, 5870.
24	txttrans	5890, 5031, 5032, 5033, 5034, 5109, 5042, 5043, 5038, 5036, 5037, 5039, 5045.
25	txtadmin	5721, 5741, 5731.
26	txtother	5025, 5041, 5049, 5026, 5006, 5040, 5060, 5061, 5062, 5016, 5020, 5044, 5046.
	txtother	5090, 5081, 5082.



1 Communications

Motorway

Feature code	Feature name	Туре	Style	Note
5310	Motorway	Line	Pen (35,194,5278719)	х
5312	Motorway over other feature	Line	Pen (35,194,5278719)	х
5300	Motorway, under construction	Line	Pen (35,4,5278719)	х
5301	Motorway, under const over other feature	Line	Pen (35,4,5278719)	х
5311	Motorway, planned	Line	Pen (35,5,5278719)	х
5313	Motorway tunnel	Line	Pen (40,3,5278719)	х
5370	Motorway Junction	Font Symbol	Symbol (63,7381247,8,"MapInfo Weather",16,0)	х
5371	Motorway Junction, limited access	Font Symbol	Symbol (63,7381247,8,"MapInfo Weather",256,0)	х
5372	Motorway Junction, under construction	Font Symbol	Symbol (58,7381247,8,"MapInfo Weather",256,0)	х



Primary routes

Feature code	Feature name	Туре	Style	Note
5320	Primary Route, Dual Carriageway	Line	Pen (30,194,45056)	х
5322	Primary Route, D C'way over other feature	Line	Pen (30,194,45056)	х
5302	Primary Route, D C'way under construction	Line	Pen (35,4,45056)	х
5303	Primary Route, D C'way under const (over)	Line	Pen (35,4,45056)	х
5321	Primary Route, Dual Carriageway, planned	Line	Pen (35,5,45056)	х
5355	Roundabout, Primary Route Dual Carriageway	Symbol	Symbol (34,45056,6)	х
5323	Primary Route, Single Carriageway	Line	Pen (35,2,45056)	х
5325	Primary Route, S C'way over other feature	Line	Pen (35,2,45056)	х
5304	Primary Route, S C'way under construction	Line	Pen (30,9,45056)	х
5305	Primary Route, S C'way under const (over)	Line	Pen (30,9,45056)	х
5324	Primary Route, S Carriageway, planned	Line	Pen (30,11,45056)	х
5375	Roundabout, Primary Route Single C'way	Symbol	Symbol (34,45056,6)	х
5326	Primary Route, Narrow	Line	Pen (25,3,45056)	х
5327	Primary Route, Narrow over other feature	Line	Pen (25,3,45056)	х
5373	Primary Route tunnel	Line	Pen (25,10,45056)	х
5360	Service station (full access)	Font Symbol	Symbol (34,5278719,9,"MapInfo Symbols",16,0)	х
5361	Service station (limited access)	Font Symbol	Symbol (34,5278719,9,"MapInfo Symbols",256,0)	х
5378	Multilevel Junction, under construction	Font Symbol	Symbol (41,45056,8,"MapInfo Symbols",257,0)	х
5379	Multilevel Junction (full access)	Font Symbol	Symbol (63,57344,8,"MapInfo Weather",16,0)	х
5389	Multilevel Junction (limited access)	Font Symbol	Symbol (63,57344,8, "MapInfo Weather",256,0)	х
5392	Service Station (non-24 hour, primary and A roads only)	Font Symbol	Symbol (34,57344,7, "MapInfo Symbol",16,0)	x



A roads

Feature code	Feature name	Туре	Style	Note
5330	A Road, Dual Carriageway	Line	Pen (30,194,16711680)	х
5332	A Road, Dual C'way over other feature	Line	Pen (30,194,16711680)	х
5306	A Road, Dual C'way under construction	Line	Pen (25,4,16711680)	х
5307	A Road, Dual C'way under const (over)	Line	Pen (25,4,16711680)	х
5331	A Road, Dual Carriageway, planned	Line	Pen (25,5,16711680)	х
5356	Roundabout, A Road Dual Carriageway	Symbol	Symbol (34,16711680,6)	х
5333	A Road, Single Carriageway	Line	Pen (25,2,16711680)	X
5335	A Road, Single C'way over other feature	Line	Pen (25,2,16711680)	X
5308	A Road, Single C'way under construction	Line	Pen (20,9,16711680)	х
5309	A Road, Single C'way under const (over)	Line	Pen (20,9,16711680)	X
5334	A Road, Single Carriageway, planned	Line	Pen (20,11,16711680)	X
5376	Roundabout, A Road Single Carriageway	Symbol	Symbol (34,16711680,6)	х
5336	A Road, Narrow	Line	Pen (20,3,16711680)	×
5337	A Road, Narrow, over other feature	Line	Pen (20,3,16711680)	×
5358	A Road tunnel	Line	Pen (25,10,16711680)	х



B roads

Feature code	Feature name	Туре	Style	Note
5340	B Road, Dual Carriageway	Line	Pen (30,194,16750640)	х
5342	B Road, Dual C'way over other feature	Line	Pen (30,194,16750640)	х
5357	Roundabout, B Road Dual Carriageway	Symbol	Symbol (34,16750640,6)	х
5343	B Road, Single Carriageway	Line	Pen (25,2,16750640)	х
5345	B Road, Single C'way over other feature	Line	Pen (25,2,16750640)	х
5377	Roundabout, B Road Single Carriageway	Symbol	Symbol (34,16750640,6)	х
5346	B Road, Narrow	Line	Pen (20,3,16750640)	х
5347	B Road, Narrow, over other feature	Line	Pen (20,3,16750640)	х
5359	B Road tunnel	Line	Pen (25,10,16750640)	х

Minor roads – over 4 metres wide

Feature code	Feature name	Туре	Style	Note
5350	Minor Road over 4 m wide	Line	Pen (20,2,10526880)	х
5351	Minor Road over 4 m wide (over)	Line	Pen (20,2,10526880)	х
5374	Roundabout, Minor Road over 4 m wide	Symbol	Symbol (34,0,5)	х
5353	Minor Road over 4 m wide tunnel	Line	Pen (20,10,10526880)	х



Minor roads – under 4 metres wide

Feature code	Feature name	Туре	Style	Note
5405	Minor Road under 4 m wide	Line	Pen (17,2,10526880)	x
5406	Minor Road under 4 m wide (over)	Line	Pen (17,2,10526880)	х
5408	Roundabout, Minor Road under 4 m wide	Symbol	Symbol (34,0,5)	х
5407	Minor Road under 4 m wide tunnel	Line	Pen (17,10,10526880)	х
5403	Dead end Road (under 4 m wide)	Line		0
5404	Dead end Road (over 4 m wide)	Line		0
5384	Other Track or Road	Line	Pen (15,3,10526880)	х
5385	Other Track or Road over other feature	Line	Pen (15,3,10526880)	x
5381	Roundabout under construction	Symbol	Symbol (40,0,5)	x
5380	Gradient, 1 in 7 or Steeper	Font Symbol	Symbol (217,0,10,"Wingdings",0,0)	x
5314	Road Tunnel (end symbol)	Font Symbol	Symbol (113,0,8,"MapInfo Cartographic",0,0)	x
5382	Toll Bar (all roads)	Font Symbol	Symbol (76,0,8,"MapInfo Cartographic",0,0)	x



Railways

Feature code	Feature name	Туре	Style	Note
5510	Railway, Standard Gauge	Line	Pen (25,2,0)	х
5511	Railway, Standard Gauge over other feature	Line	Pen (30,2,0)	х
5512	Railway, Narrow Gauge	Line	Pen (17,2,0)	х
5513	Railway, Narrow Gauge over other feature	Line	Pen (20,2,0)	х
5514	Railway, Tunnel	Line	Pen (25,3,0)	х
5515	Railway Tunnel (end symbol)	Font Symbol	Symbol (113,0,8,"MapInfo Cartographic",0,0)	х
5519	Railway line under construction (Standard)	Line		0
5520	Railway Station	Symbol	Symbol (34,16711680,12)	х
5521	Rapid Transit Station	Line		0
5522	Rapid Transit Line	Line		0
5523	Rapid Transit Line (over)	Line		0
5524	Rapid Transit Tunnel	Line		0
5525	Rapid Transit Line (U/C)	Line		0
5530	Level Crossing on Classified Road	Font Symbol	Symbol (51,0,7,"MapInfo Symbols",257,0)	x
5531	Level Crossing on Unclassified Road	Font Symbol	Symbol (51,0,7,"MapInfo Symbols",256,0)	х



Airport

Feature code	Feature name	Туре	Style	Note
5839	Airport with customs but no schedule flights			0
5840	Airport (No Customs facilities)	Font Symbol	Symbol (53,128,10,"MapInfo Symbols",0,0)	х
5841	Airport (Customs facilities)	Font Symbol	Symbol (72,128,12,"MapInfo Real Estate",0,0)	х

Heliport

Feature code	Feature name	Туре	Style	Note
5845	Heliport	Font Symbol	Symbol (91,128,12,"MapInfo Transportation",0,0)	х

Ferries

Feature code	Feature name	Туре	Style	Note
5390	Vehicular Ferry Route	Line	Pen (20,6,8421504)	х
5393	Ferry Route Link	Line	Pen (20,6,8421504)	х

National trails, long distance path and route

Feature code	Feature name	Туре	Style	Note
5825	Long Distance Footpath	Line	Pen (20,5,8421504)	х



2 Water features

Coastline

Feature code	Feature name	Туре	Style	Note
5110	Coastline	Line	Pen (17,2,4227327)	х

Sea area seed (below MHW)

Feature code	Feature name	Туре	Style	Note
5115	Sea Seed below Mean High Water	Font Symbol	Symbol (50,255,6,"MapInfo Symbols",0,0)	х

Foreshore area

Feature code	Feature name	Туре	Style	Note
5120	Foreshore – sand outer limit	Line	Pen (1,2,0)	х
5494	Foreshore – sand inner limit	Line	Pen (1,2,0)	х
5120	Foreshore – sand polygon	Polygon	Pen (1,1,0) Brush(2,16777104,16777215)	е
5121	Foreshore – sand seed	Symbol	Symbol (49,0,12)	х
5122	Foreshore – other MLW exposed outer limit	Line	Pen (1,2,0)	х
5495	Foreshore – other MLW exposed inner limit	Line	Pen (1,2,0)	х
5122	Foreshore – other MLW exposed polygon	Polygon	Pen (1,1,0) Brush(49,8421504)	е
5123	Foreshore – other seed	Symbol	Symbol (49,0,12)	х



River – primary

Feature code	Feature name	Туре	Style	Note
5211	Main River, Source	Line	Pen (20,2,4243711)	х
5212	Main River, Middle	Line	Pen (25,2,4243711)	х
5213	Main River, Lower	Line	Pen (30,2,4243711)	х

River – secondary

Feature code	Feature name	Туре	Style	Note
5221	Secondary River, Source	Line	Pen (20,2,4243711)	х
5222	Secondary River, Lower	Line	Pen (25,2,4243711)	х

Other river and drains

Feature code	Feature name	Туре	Style	Note
5230	Minor River	Line	Pen (20,2,4243711)	х

Canal

Feature code	Feature name	Туре	Style	Note
5240	Canal	Line	Pen (15,2,65535)	х
5242	Canal, over other feature	Line	Pen (17,2,65535)	х
5241	Canal Tunnel	Line	Pen (15,10,65535)	х
5243	Canal Tunnel (end symbol)	Font Symbol	Symbol (36,255,8,"MapInfo Transportation",0,180)	х



Inland water (lake, reservoir, loch, pond, shoreline and so on)

Feature code	Feature name	Туре	Style	Note
5250	Lake/other inland water outer limit	Line	Pen (1,2,255)	х
5490	Lake/other inland water inner limit	Line	Pen (1,2,255)	х
5251	Lake/other inland water seed	Symbol	Symbol (49,4227327,12)	х
5250	Lake/other inland water polygon	Polygon	Pen (12,2,65535)Brush (2,11593215,16777215)	е

Lighthouse

Feature code	Feature name	Туре	Style	Note
5140	Lighthouse (in use)	Font Symbol	Symbol (113,128,14,"MapInfo Transportation",0,0)	х
5142	Lighthouse (disused)	Font Symbol	Symbol (114,128,14,"MapInfo Transportation",0,0)	х

Lightship

Feature code	Feature name	Туре	Style	Note
5141	Lightship	Font Symbol	Symbol (106,128,12,"MapInfo Transportation",0,0)	х



3 Settlements

Settlement attribute points

Feature code	Feature name	Туре	Style	Note
5427	City Attribute Point	Symbol	Symbol (32,16776960,9)	х
5413	Town Attribute Point	Symbol	Symbol (32,16776960,8)	х
5416	Village Attribute Point	Symbol	Symbol (32,16776960,6)	х
5419	Landmark Attribute Point	Font Symbol	Symbol (112,128,8,"MapInfo Cartographic",0,0)	х

Urban area

Feature code	Feature name	Туре	Style	Note
5420	Large Urban Area outer limit	Line	Pen (1,2,0)	х
5492	Large urban area inner limit	Line	Pen (1,2,0)	х
5421	Large Urban Area seed	Symbol	Symbol (49,16711680,12)	х
5420	Large Urban Area polygon	Polygon	Pen (1,1,0) Brush (2,16762032,16777215)	е
5422	Small Urban Area outer limit	Line	Pen (1,2,0)	х
5493	Small urban area inner limit	Line	Pen (1,2,0)	х
5423	Small Urban Area seed	Symbol	Symbol (49,16711680,12)	х
5422	Small Urban Area polygon	Polygon	Pen (1,1,8421504) Brush (2,16762032,16777215)	е



4 Boundaries

Feature code	Feature name	Туре	Style	Note
5710	National Boundary	Line	Pen (25,23,0)	х
5715	National Primary Attribute Point	Font Symbol	Symbol (52,0,6,"MapInfo Symbols",1,0)	х
5720	County Boundary	Line	Pen (17,23,0)	х
5725	County Primary Attribute Point	Font Symbol	Symbol (52,0,6,"MapInfo Symbols",0,0)	х
5740	Unitary Boundary	Line	Pen (17,24,0)	х
5744	Unitary Primary Attribute Point	Font Symbol	Symbol (51,0,6,"MapInfo Symbols",1,0)	х
5730	District Boundary	Line	Pen (17,24,0)	х
5733	District Primary Attribute Point	Font Symbol	Symbol (51,0,6,"MapInfo Symbols",0,0)	х
5750	Associated Area Boundary	Line	Pen (17,23,0)	х
5734	Administrative Detached Attribute Point	Font Symbol	Symbol (50,0,6,"MapInfo Symbols",0,0)	х
5820	National Park/Forest Park Boundary	Line	Pen (25,3,32896)	х
5821	National Park/Forest Park Seed	Font Symbol	Symbol (50,32896,6,"MapInfo Symbols",0,0)	х

5 Land use

Feature code	Feature name	Туре	Style	Note
5610	Wood/Forest outer limit	Line	Pen (1,2,32896)	х
5491	Wood/Forest inner limit	Line	Pen (1,2,32896)	х
5611	Wood/Forest seed	Symbol	Symbol (49,0,12)	х
5610	Wood/Forest polygon	Polygon	Pen (1,1,32896) Brush (2,11599792,16777215)	е
5612	Marsh	Font Symbol	Symbol (109,32896,12,"MapInfo Cartographic",0,0)	х
5621	Island Area Attribute Point	Font Symbol	Symbol (51,16711680,6,"MapInfo Symbols",0,0)	х
5620	Geographical Area Attribute Point	Font Symbol	Symbol (50,16711680,6,"MapInfo Symbols",0,0)	х



6 Other features

Antiquities

Feature code	Feature name	Туре	Style	Note
5810	Roman Road	Line	Pen (15,5,8388608)	х
5812	Antiquity Line Detail (dyke, wall, and so on)	Line	Pen (1,2,8388608)	х
5815	Hill Fort	Font Symbol	Symbol (122,128,10,"MapInfo Miscellaneous",0,0)	х
5816	Battlefield	Font Symbol	Symbol (118,128,12,"MapInfo Miscellaneous",0,0)	х

Others

Feature code	Feature name	Туре	Style	Note
5838	Landmark/Antiquity dot	Font Symbol	Symbol (35,8388608,4,"MapInfo Symbols",0,0)	х
5837	Telephone Dot	Font Symbol	Symbol (35,128,4,"MapInfo Symbols",0,0)	х
5835	Television, Radio Mast or Tower	Font Symbol	Symbol (80,128,12,"MapInfo Real Estate",0,0)	х
5843	Wind Powered Generator	Font Symbol	Symbol (82,128,12,"MapInfo Real Estate",0,0)	х
5844	Windmill	Font Symbol	Symbol (79,128,12,"MapInfo Real Estate",0,0)	х



Tourist

Feature code	Feature name	Туре	Style	Note
5860	Abbey, Cath, Priory (open to the public)	Font Symbol	Symbol (69,128,12,"MapInfo Real Estate",0,0)	х
5875	Aquarium (open to the public)	Font Symbol	Symbol (120,128,12,"MapInfo Miscellaneous",0,0)	х
5805	Camping and Caravanning Combined Site	Font Symbol	Symbol (66,128,12,"MapInfo Miscellaneous",0,0)	х
5861	Camp Site	Font Symbol	Symbol (58,128,12,"MapInfo Symbols",0,0)	х
5862	Caravan Site	Font Symbol	Symbol (66,128,9,"MapInfo Miscellaneous",0,0)	х
5877	Castle (open to the public)	Font Symbol	Symbol (68,128,14,"MapInfo Real Estate",0,0)	х
5876	Cave (open to the public)	Font Symbol	Symbol (121,128,12,"MapInfo Miscellaneous",0,0)	х
5867	Country Park (open to the public)	Font Symbol	Symbol (64,128,12,"MapInfo Miscellaneous",0,0)	х
5873	Craft Centre (open to the public)	Font Symbol	Symbol (35,128,12,"MapInfo Real Estate",0,0)	х
5890	Ferry Box Outline	Font Symbol	Pen (15,2,128)	х
5887	Ferry Boat	Font Symbol	Symbol (107,128,14,"MapInfo Transportation",0,0)	х
5892	Ferry Catamaran	Font Symbol	Symbol (101,128,14,"MapInfo Transportation",0,0)	х
5888	Ferry Hovercraft	Font Symbol	Symbol (108,128,14,"MapInfo Transportation",0,0)	х
5886	Garden (open to the public)	Font Symbol	Symbol (124,128,12,"MapInfo Miscellaneous",0,0)	х
5863	Golf Course	Font Symbol	Symbol (33,128,18,"MapInfo Miscellaneous",1,0)	х
5878	Historic House (open to the public)	Font Symbol	Symbol (36,128,10,"MapInfo Real Estate",0,0)	х
5879	Motor Racing Circuit	Font Symbol	Symbol (125,128,12,"MapInfo Miscellaneous",0,0)	х
5864	Museum (open to the public)	Font Symbol	Symbol (119,128,12,"MapInfo Miscellaneous",0,0)	х
5869	Nature or Forest Trail	Font Symbol	Symbol (59,128,12,"MapInfo Miscellaneous",0,0)	х
5880	Nature Reserve	Font Symbol	Symbol (136,128,12,"MapInfo Miscellaneous",0,0)	х



Feature code	Feature name	Туре	Style	Note
5883	Other Tourist Attract (open to the public)	Font Symbol	Symbol (117,128,12,"MapInfo Miscellaneous",0,0)	х
5806	Park and Ride	Font Symbol	Symbol (80,128,12,"MapInfo Transportation",0,0)	х
5865	Picnic Site	Font Symbol	Symbol (68,128,12,"MapInfo Miscellaneous",0,0)	х
5871	Preserved Railway	Font Symbol	Symbol (130,128,12,"MapInfo Miscellaneous",0,0)	х
5885	Racecourse	Font Symbol	Symbol (131,128,14,"MapInfo Miscellaneous",0,0)	х
5884	Ski Slope	Font Symbol	Symbol (80,128,14,"MapInfo Miscellaneous",0,0)	х
5849	Motoring Organisation Telephone	Font Symbol	Symbol (116,8388608,12,"MapInfo Transportation",0,0)	х
5847	Public Telephone	Font Symbol	Symbol (116,128,12,"MapInfo Transportation",0,0)	х
5851	Theme Park (open to the public)	Font Symbol	Symbol (40,128,12,"MapInfo Real Estate",0,0)	х
5866	Tourist Info Centre (open all year)	Font Symbol	Symbol (47,128,12,"MapInfo Transportation",0,0)	х
5889	Tourist Info Centre (seasonal)	Font Symbol	Symbol (46,128,12,"MapInfo Transportation",0,0)	х
5882	Viewpoint (360 degrees)	Font Symbol	Symbol (134,128,14,"MapInfo Miscellaneous",0,0)	х
5881	Viewpoint (Limited)	Font Symbol	Symbol (135,128,14,"MapInfo Miscellaneous",0,180)	х
5874	Wildlife Centre (open to the public)	Font Symbol	Symbol (79,128,12,"MapInfo Miscellaneous",0,0)	х
5868	Youth Hostel	Font Symbol	Symbol (64,128,12,"MapInfo Real Estate",0,0)	х
5870	Zoo (open to the public)	Font Symbol	Symbol (137,128,12,"MapInfo Miscellaneous",0,0)	х

Height

Feature code	Feature names	Туре	Style	Note
5901	Spot Height dots	Point		0



7 Miscellaneous

Feature code	Feature names	Туре	Style	Note
5397	100 km Accentuated Grid Line	Line	Pen (12,2,65535)	х
5398	10 km Grid Line	Line	Pen (12,3,65535)	х

8 Geographic text

Primary route destination

Feature code	Feature names	Туре	Style	Note
5025	Graphic Text, City (Primy Rte Dest)	Text	Font ("Arial",257,7,0,11599792)	х
5041	Graphic Text, Town (Primy Rte Dest)	Text	Font ("Arial",257,6,0,11599792)	х
5049	Graphic Text, Village (Primy Rte Dest)	Text	Font ("Arial",257,5,0,11599792)	х

Non-Primary route destination

Feature code	Feature names	Туре	Style	Note
5026	Graphic Text, City (Not Primy Rte Dest)	Text	Font ("Arial",257,7,0,-1)	х
5006	Graphic Text, Town (Not Primy Rte Dest)	Text	Font ("Arial",257,6,0,-1)	х
5040	Graphic Text, Village (Not Primy Rte Dest)	Text	Font ("Arial",257,5,0,-1)	х



Road numbers

Feature code	Feature names	Туре	Style	Note
5031	Graphic Text, Motorway Number	Text	Font ("Arial",1,5,16777215,255)	х
5032	Graphic Text, Primary Route Number	Text	Font ("Arial",1,4,16776960,32768)	х
5033	Graphic Text, A Road Number	Text	Font ("Arial",256,5,16711680,16777215)	х
5034	Graphic Text, B Road Number	Text	Font ("Arial",256,5,13671424,16777215)	х

Dual junction divider line

Feature co	Feature names	Туре	Style	Note
5109	Dual Junction Graphic Text Divider Line	Font Symbol	Symbol (51,255,9,"MapInfo Transportation",0,270)	Х

Motorway junction numbers

Feature code	Feature names	Туре	Style	Note
5042	Graphic Text, Mway Junc No (Full Access)	Text	Font ("Arial",257,5,16777215,255)	х
5043	Graphic Text, Mway Junc No (Ltd Access)	Text	Font ("Arial",257,5,16777215,255)	х

Toll

Feature code	Feature names	Туре	Style	Note
5038	Graphic Text, Toll	Text	Font ("Arial",2,5,0,-1)	x

Road distance mileage

Feature code	Feature names	Туре	Style	Note
5036	Graphic Text, Road Distance (Motorway)	Text	Font ("Arial",3,5,8388736,-1)	х
5037	Graphic Text, Road Distance (Primary and A)	Text	Font ("Arial",258,5,8388736,16777215)	х



Road distance marker

Feature code	Feature names	Туре	Style	Note
5108	Road Distance Marker (Motorway)	Font Symbol	Symbol (33,8388736,18,"MapInfo Miscellaneous",1,0)	х
5107	Road Distance Marker (Primary and A)	Font Symbol	Symbol (33,8388736,14,"MapInfo Miscellaneous",0,0)	х

Geographical area names

Feature code	Feature names	Туре	Style	Note
5060	Graphic Text, Geographical Area	Text	Font ("Times New Roman",1027,5,8388608,-1)	х

Large hills, ranges and summits

Feature code	Feature names	Туре	Style	Note
5061	Graphic Text, Large Hills and Ranges	Text	Font ("Times New Roman",3,6,0,-1)	х

Named hills, islands and rocks

Feature code	Feature names	Туре	Style	Note
5062	Graphic Text, Hills, Islands and Rocks	Text	Font ("Times New Roman",2,5,0,-1)	х

Other text

Feature code	Feature names	Туре	Style	Note
5016	Graphic Text, Other	Text	Font ("Times New Roman",0,5,8388608,-1)	х



Water features

Feature code	Feature names	Туре	Style	Note
5020	Graphic Text, Water Feature	Text	Font ("Times New Roman",2,5,255,-1)	х

Tourist feature

Feature code	Feature names	Туре	Style	Note
5044	Graphic Text, Tourist Feature	Text	Font ("Times New Roman",0,5,0,-1)	х

Ferry annotation

Feature code	Feature names	Туре	Style	Note
5039	Graphic Text, Ferry Annotation	Text	Font ("Arial",1,5,128,-1)	Х

National trails, long distance path and route

Feature coo	le Feature names	Туре	Style	Note
5045	Graphic Text, Long Distance Footpath	Text	Font ("Arial",2,5,8421504,-1)	х

National Park, forest park

Feature code	Feature names	Туре	Style	Note
5046	Graphic Text, National Park/Forest Park	Text	Font ("Times New Roman",1025,6,32896,-1)	х

Spot height values

Feature code	Feature names	Туре	Style	Note
5090	Spot Height Values	Text		0



Antiquities

Feature code	Feature names	Туре	Style	Note
5081	Graphic Text, Roman Antiquity	Text	Font ("Monotype Corsiva",0,5,8421504,-1)	х
5082	Graphic Text, Non-Roman Antiquity	Text	Font ("Times New Roman",0,5,8421504,-1)	x

County name

Feature code	Feature names	Туре	Style	Note
5721	Graphic Text, County Name	Text	Font ("Arial",1026,8,32896,-1)	х

Unitary authority name

Feature code	Feature names	Туре	Style	Note
5741	Graphic Text, Unitary Name	Text	Font ("Arial",1026,7,32896,-1)	х

District name

Feature code	Feature names	Туре	Style	Note
5731	Graphic Text, District Name	Text	Font ("Arial",1026,7,32896,-1)	Х

Other codes – Miscellaneous

Feature code	Feature names	Туре	Style	Note
5200	Unspecified Node	Font Symbol	Symbol (50,8421504,6,"MapInfo Symbols",0,0)	х

Note columnMeaningoFeature codes in NTF data, but no translation into MapInfo at present.

x Feature code in NTF, translated into MapInfo.

e Extra Feature codes created in MapInfo.

